





NARROMINE SHIRE COUNCIL

NARROMINE TOWN FLOODPLAIN RISK MANAGEMENT STUDY AND PLAN UPDATE

JULY 2021

VOLUME 2 – FIGURES

COPYRIGHT NOTICE



This document, Narromine Town Floodplain Risk Management Study and Plan Update, is licensed under the Creative Commons Attribution 4.0 Licence, unless otherwise indicated.

Please give attribution to: © Narromine Shire Council 2021

We also request that you observe and retain any notices that may accompany this material as part of the attribution.

Notice Identifying Other Material and/or Rights in this Publication:

The author of this document has taken steps to both identify third-party material and secure permission for its reproduction and reuse. However, please note that where these third-party materials are not licensed under a Creative Commons licence, or similar terms of use, you should obtain permission from the rights holder to reuse their material beyond the ways you are permitted to use them under the Copyright Act 1968. Please see the Table of References at the rear of this document for a list identifying other material and/or rights in this document.

Further Information

For further information about the copyright in this document, please contact:
Narromine Shire Council
120 Dandaloo Street, Narromine
mail@narromine.nsw.gov.au
(02) 6889 9999

DISCLAIMER

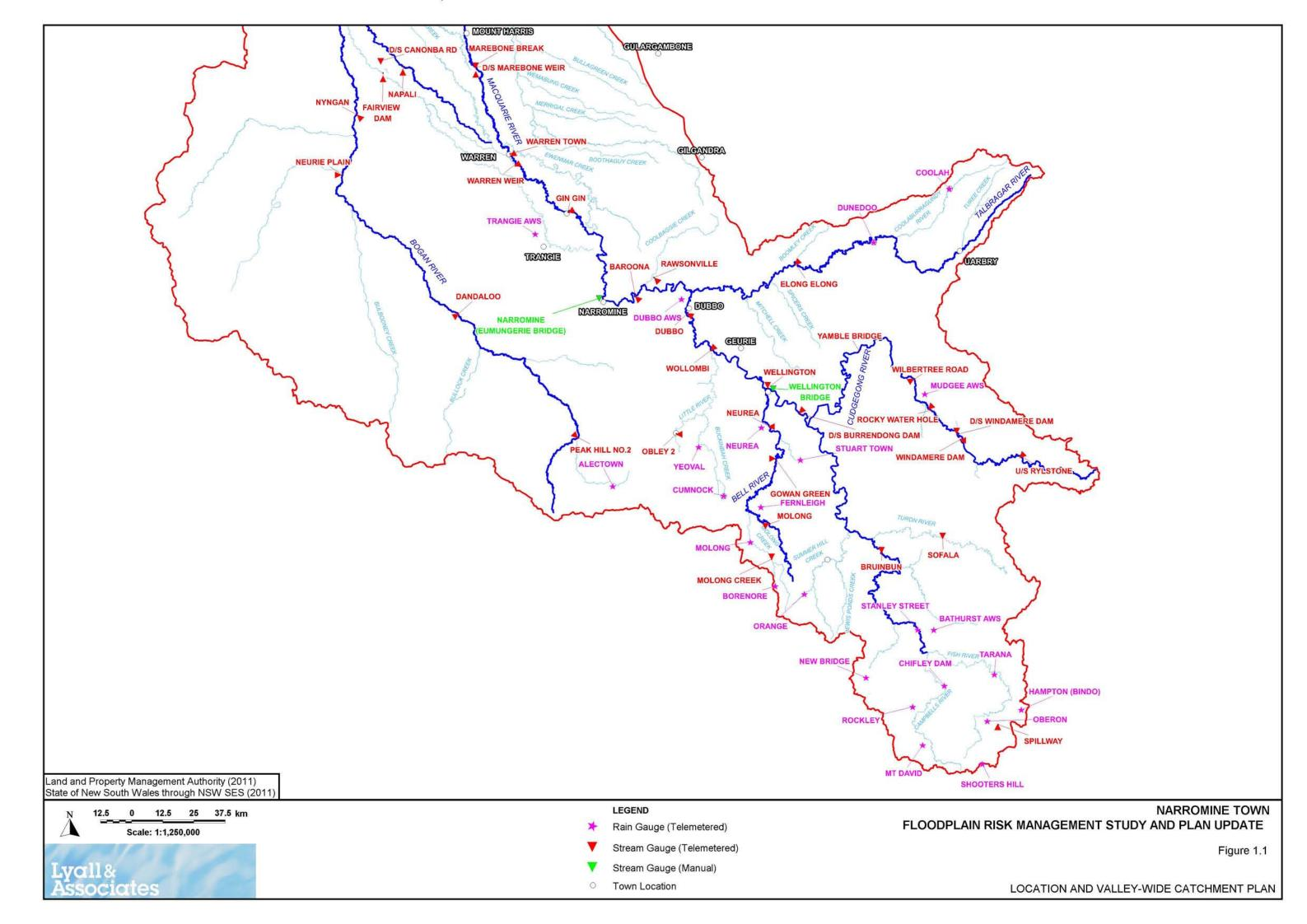
The <u>Creative Commons Attribution 4.0 Licence</u> contains a Disclaimer of Warranties and Limitation of Liability. In addition: This document (and its associated data or other collateral materials, if any, collectively referred to herein as the 'document') were produced by Lyall & Associates Consulting Water Engineers for Narromine Shire Council only. The views expressed in the document are those of the author(s) alone, and do not necessarily represent the views of the Narromine Shire Council. Reuse of this study or its associated data by anyone for any other purpose could result in error and/or loss. You should obtain professional advice before making decisions based upon the contents of this document.

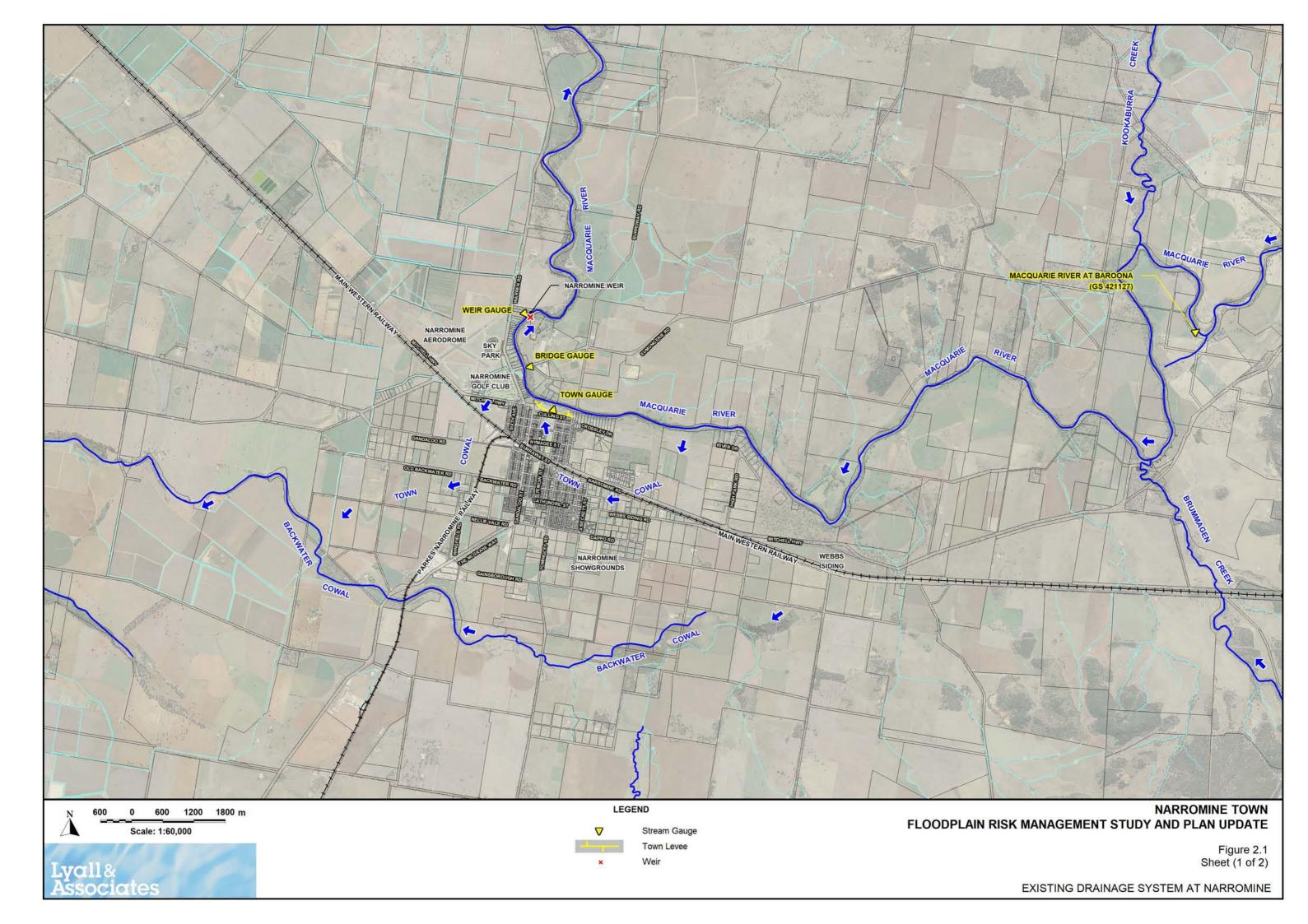
LIST OF FIGURES

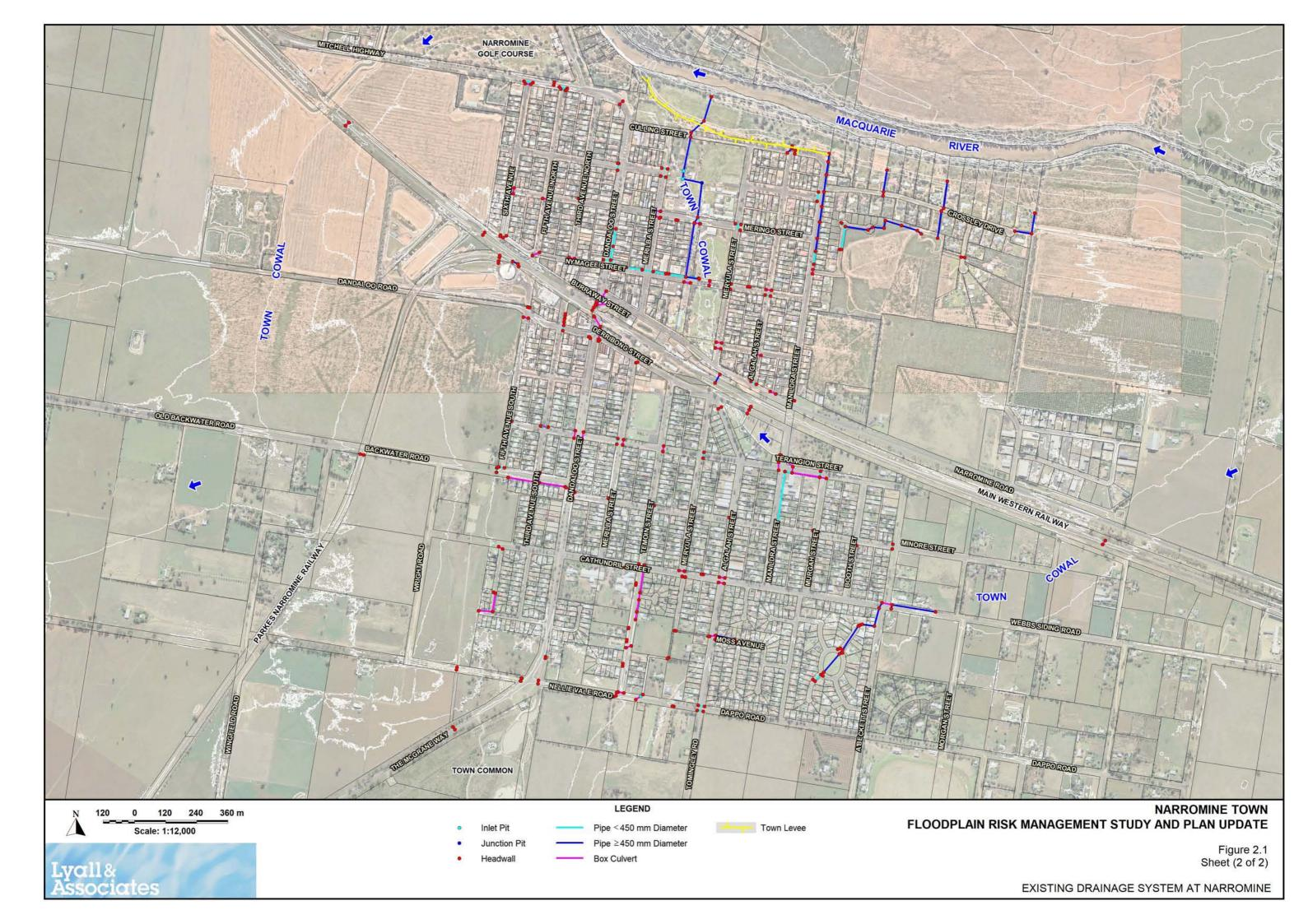
- 1.1 Location and Valley-Wide Catchment Plan
- 2.1 Existing Drainage System at Narromine (2 Sheets)
- 2.2 Aerial Photograph Showing Historic Flooding at Narromine December 2010 Flood
- 2.3 Stream Gauge Data Macquarie River at Baroona Stream Gauge (GS 421127)
- 2.4 Indicative Extent and Depth of Main Stream Flooding February 1955 Flood (2 Sheets)
- 2.5 Indicative Extent and Depth of Main Stream Flooding August 1990 Flood (2 Sheets)
- 2.6 Indicative Extent and Depth of Main Stream Flooding December 2010 Flood (2 Sheets)
- 2.7 Historic Water Surface Profiles Macquarie River
- 2.8 Updated Flood Frequency Analysis Macquarie River at Baroona Stream Gauge (GS 421127)
- 2.9 Indicative Extent and Depth of Main Stream Flooding 5% AEP (2 Sheets)
- 2.10 Indicative Extent and Depth of Main Stream Flooding 2% AEP (2 Sheets)
- 2.11 Indicative Extent and Depth of Main Stream Flooding 1% AEP (2 Sheets)
- 2.12 Maximum Main Stream Flooding Flow Velocities 1% AEP (2 Sheets)
- 2.13 Indicative Extent and Depth of Main Stream Flooding 0.5% AEP (2 Sheets)
- 2.14 Maximum Main Stream Flooding Flow Velocities 0.5% AEP (2 Sheets)
- 2.15 Indicative Extent and Depth of Main Stream Flooding Extreme Flood (2 Sheets)
- 2.16 Design Water Surface Profiles Macquarie River
- 2.17 Indicative Extent and Depth of Major Overland Flow 1% AEP (2 Sheets)
- 2.18 Indicative Extent of Main Stream Flooding and Location of Vulnerable Development and Critical Infrastructure
- 2.19 Sensitivity of Main Stream Flooding to 20% Increase in Hydraulic Roughness Values 1% AEP (2 Sheets)
- 2.20 Sensitivity of Main Stream Flooding to Partial Blockage of Hydraulic Structures 1% AEP (2 Sheets)
- 2.21 Potential Impact of Climate Change on Main Stream Flooding 1% AEP (2 Sheets)
- 2.22 Flood Hazard Vulnerability Classification Main Stream Flooding 1% AEP (2 Sheets)
- 2.23 Hydraulic Categorisation of Floodplain Main Stream Flooding 1% AEP (2 Sheets)
- 2.24 Narromine LEP 2011 Zoning
- 3.1 Assessed River Bank Levee Alignments and Rail Upgrade Works
- 3.2 Long Sections of Preferred Flood Mitigation Scheme
- 3.3 Indicative Extent and Depth of Main Stream Flooding Post-Preferred Flood Mitigation Scheme Conditions 1% AEP
- 3.4 Impact of Preferred Flood Mitigation Scheme on Main Stream Flooding 1% AEP
- 3.5 Impact of Preferred Flood Mitigation Scheme on Maximum Main Stream Flooding Flow Velocities 1% AFP
- 3.6 Indicative Extent and Depth of Main Stream Flooding Post-Preferred Flood Mitigation Scheme Conditions 0.5% AEP
- 3.7 Impact of Preferred Flood Mitigation Scheme on Main Stream Flooding 0.5% AEP
- 3.8 Impact of Preferred Flood Mitigation Scheme on Maximum Main Stream Flooding Flow Velocities 0.5% AEP

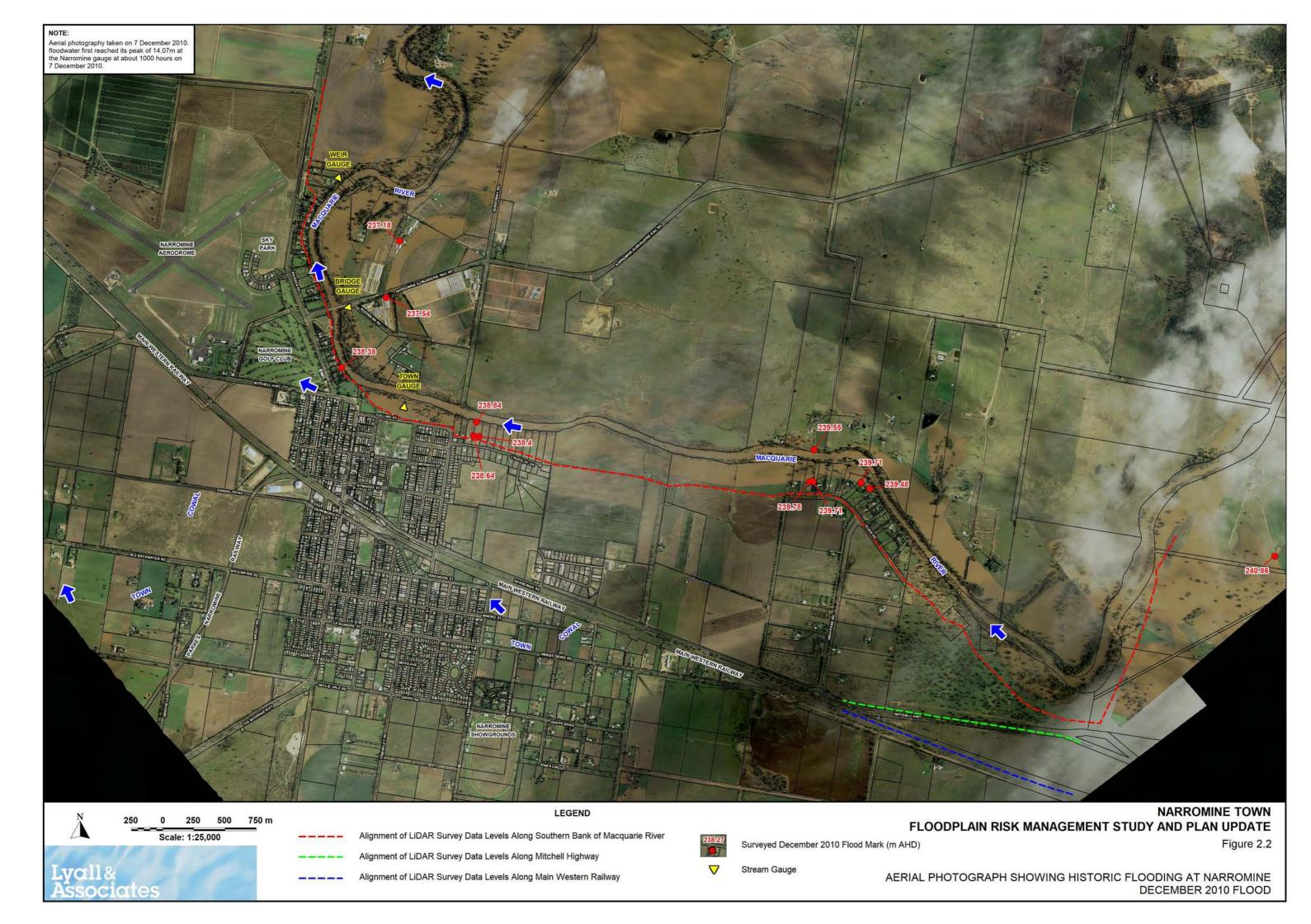
- 3.9 Local Catchment Flooding Flood Gates Fully Open Post-Preferred Flood Mitigation Scheme Conditions 1% AEP
- 3.10 Impact of Elevated River Levels on Local Catchment Flooding Post-Preferred Flood Mitigation Scheme Conditions 1% AEP
- 3.11 Indicative Extent and Depth of Main Stream Flooding Post-Preferred Flood Mitigation Scheme and Inland Rail Project Conditions 1% AEP
- 3.12 Impact of Post-Inland Rail Project on Main Stream Flooding under Post-Preferred Flood Mitigation Scheme Conditions 1% AEP
- 3.13 Indicative Extent and Depth of Main Stream Flooding Post-Preferred Flood Mitigation Scheme and Inland Rail Project Conditions 0.5% AEP
- 3.14 Impact of Post-Inland Rail Project on Main Stream Flooding under Post-Preferred Flood Mitigation Scheme Conditions 0.5% AEP
- 3.15 Flood Emergency Response Planning Classifications 5% AEP
- 3.16 Flood Emergency Response Planning Classifications 1% AEP
- 3.17 Flood Emergency Response Planning Classifications Extreme Flood

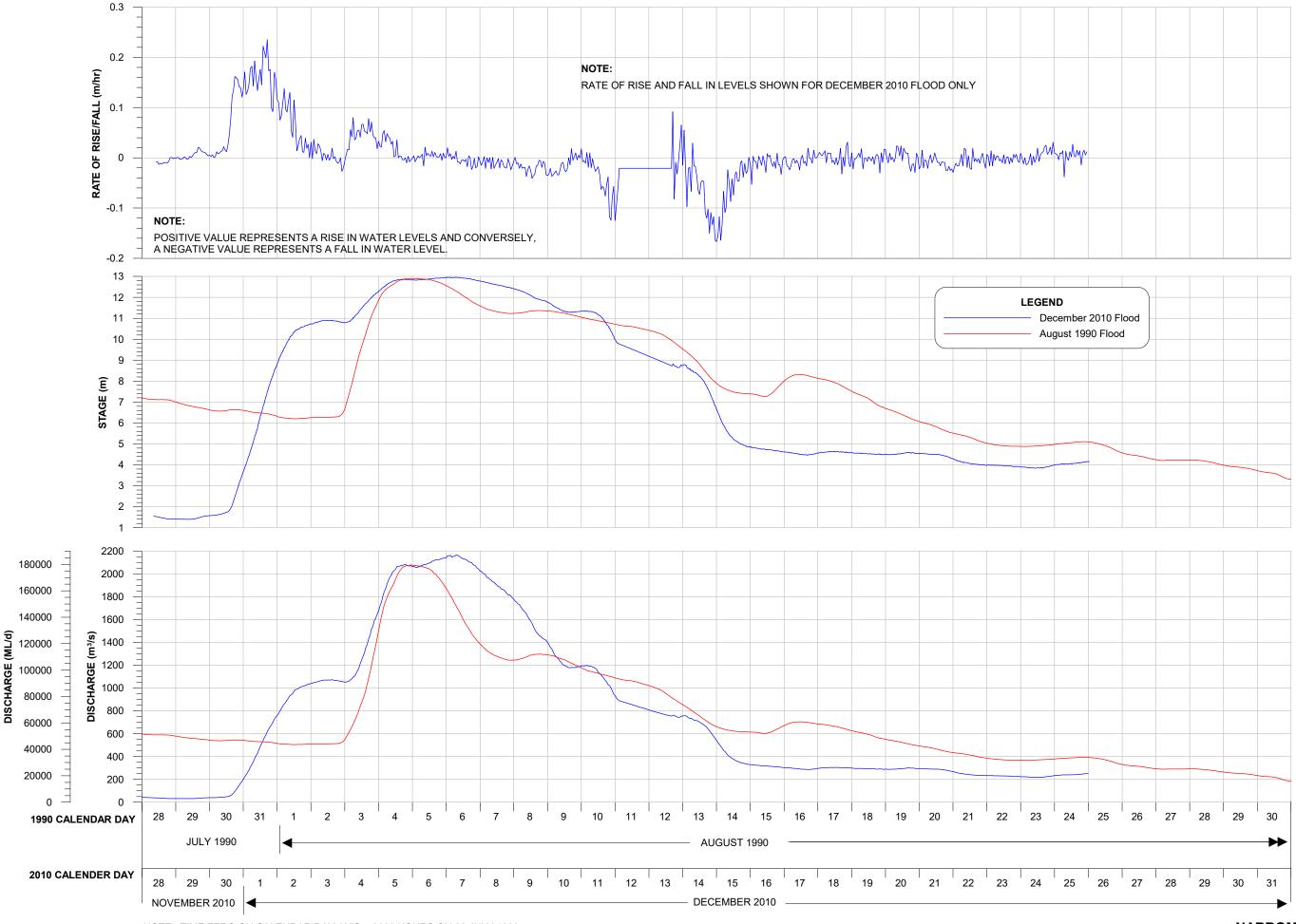
NTFRMSPU_V2_Figures_[Rev 1.6].docx









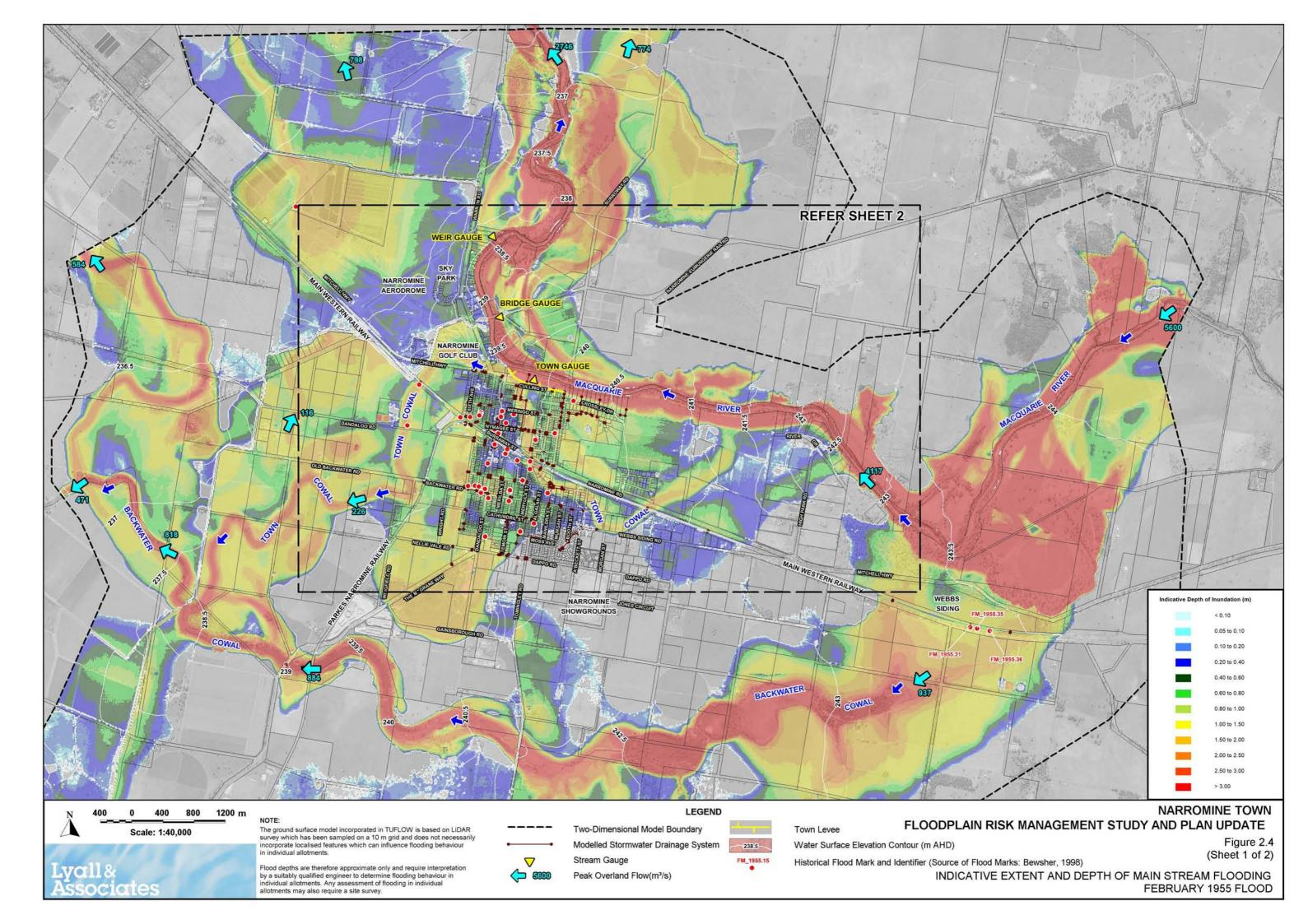


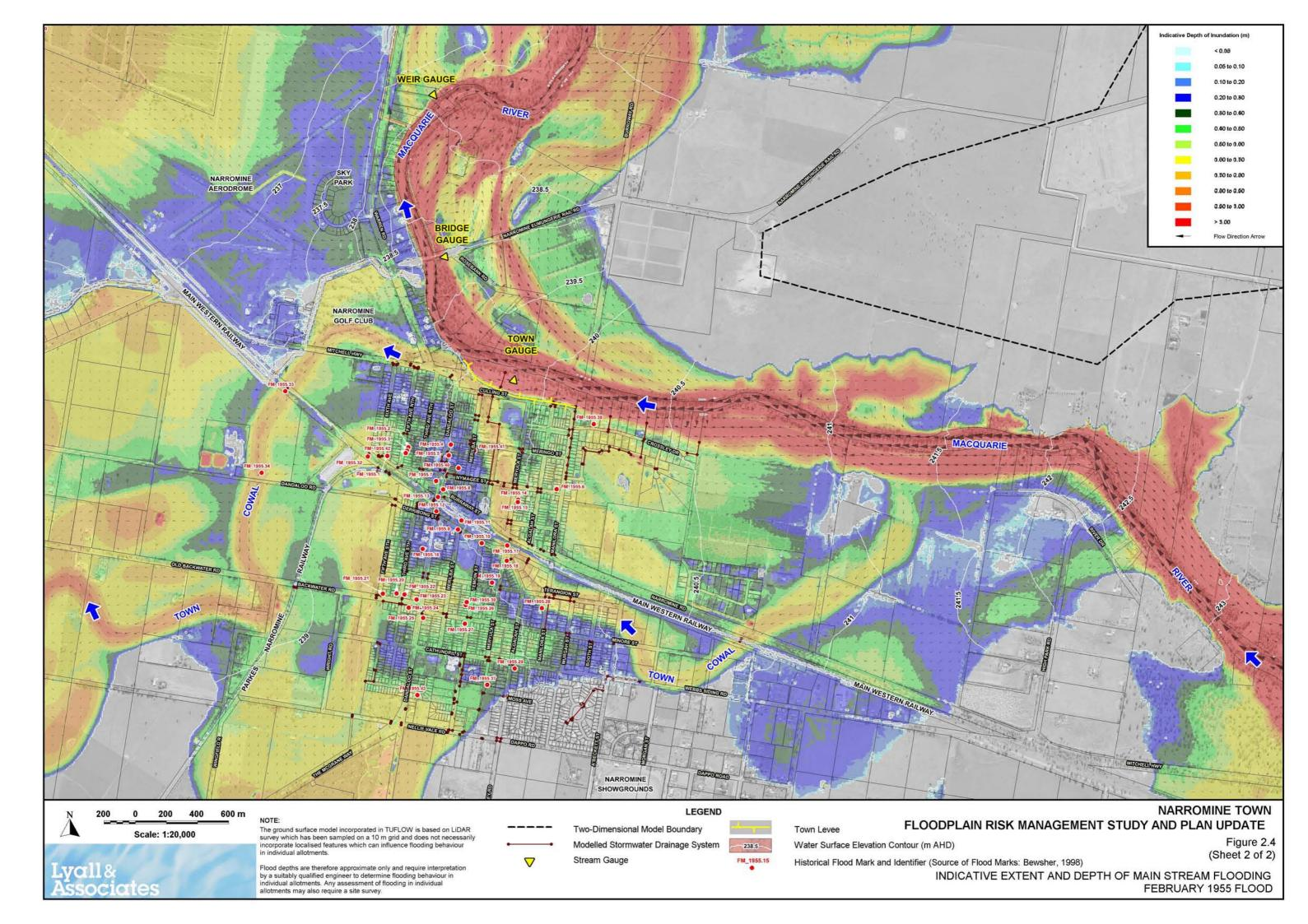
NOTE : TIME ZERO ON CALENDAR DAY AXIS = 0000 HOURS ON 28 JULY 1990 0000 HOURS ON 28 NOVEMBER 2010

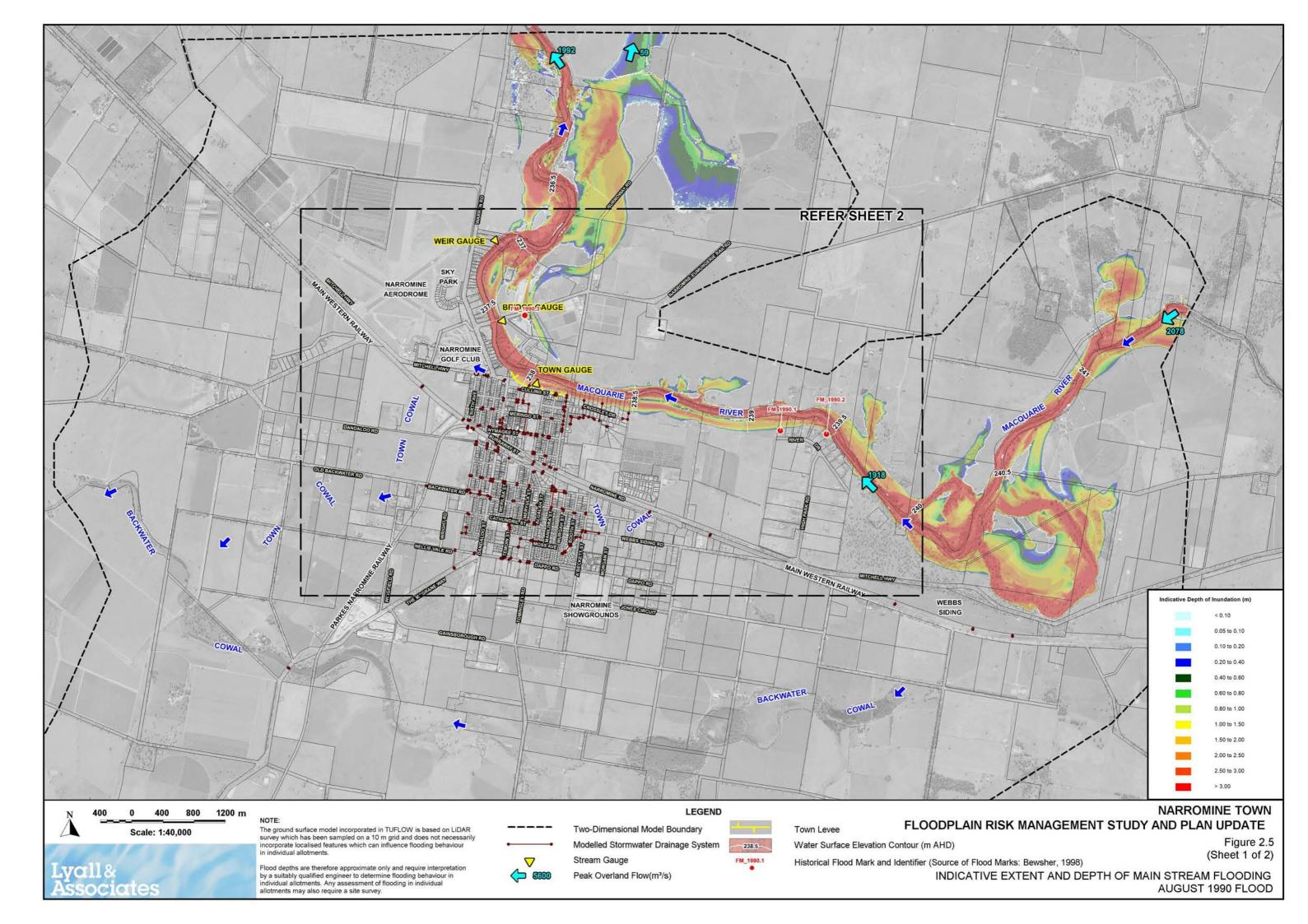
NARROMINE TOWN FLOODPLAIN RISK MANAGEMENT STUDY AND PLAN UPDATE

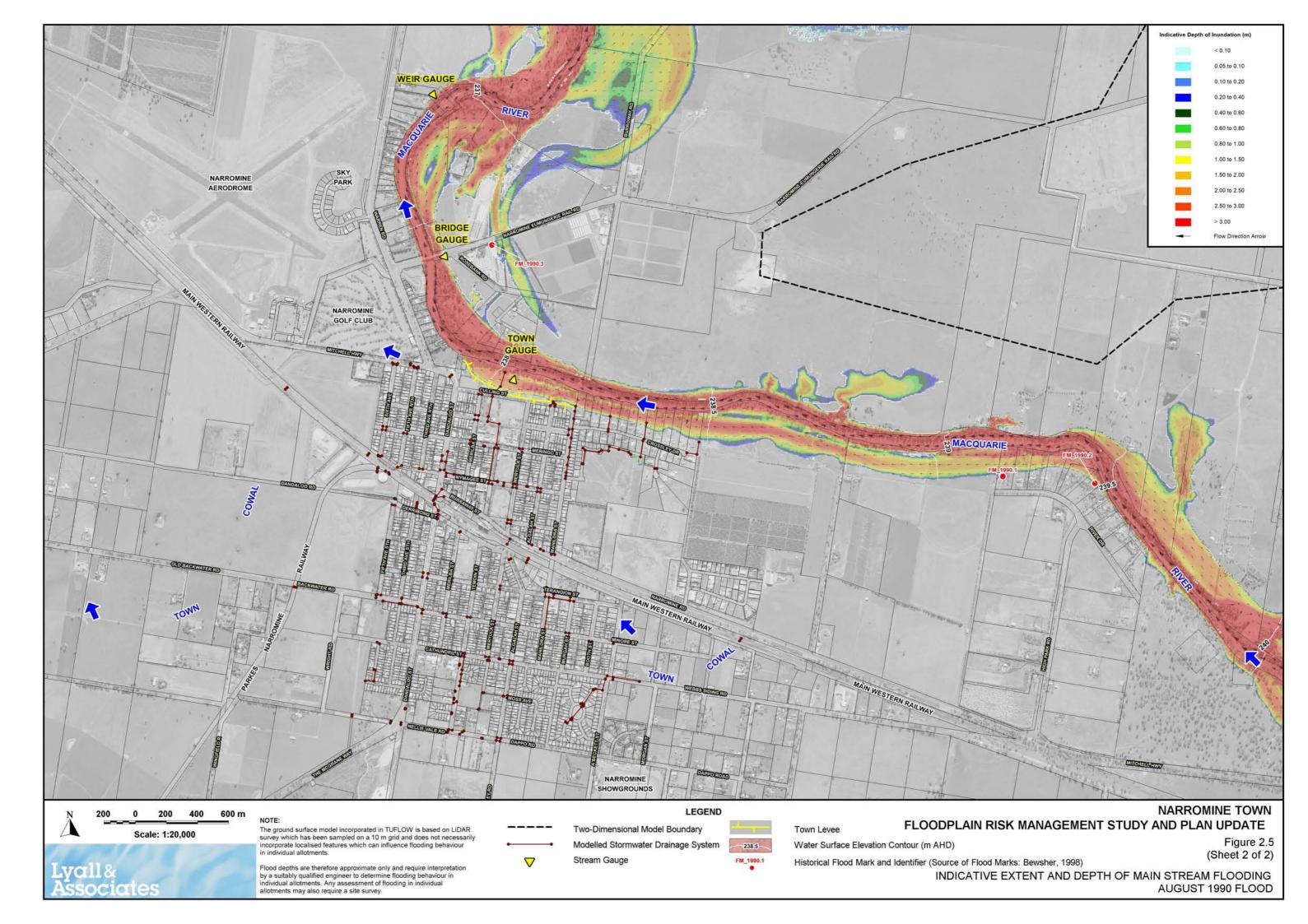
Figure 2.3 STREAM GAUGE DATA MACQUARIE RIVER AT BAROONA STREAM GAUGE (GS 421127)

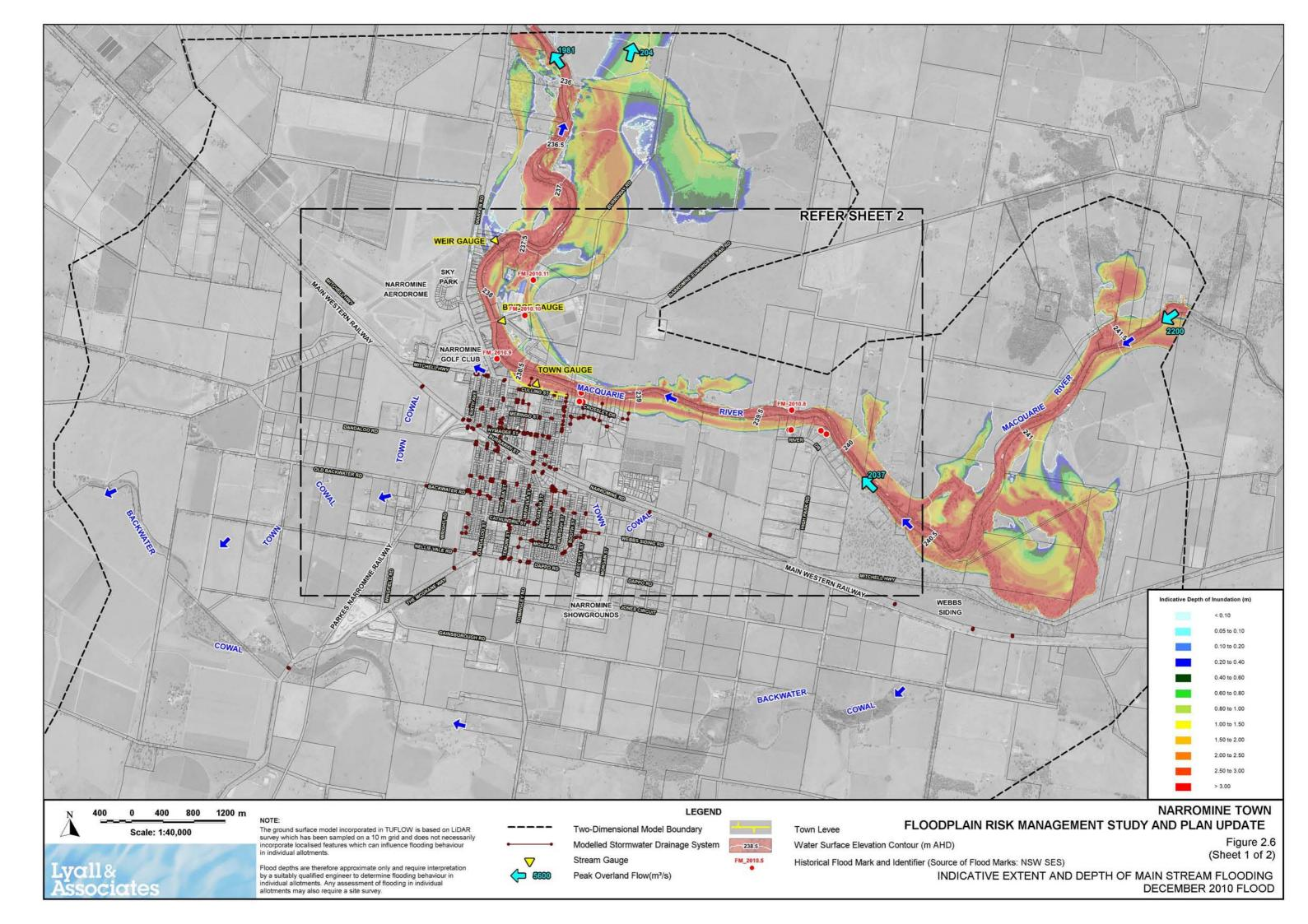


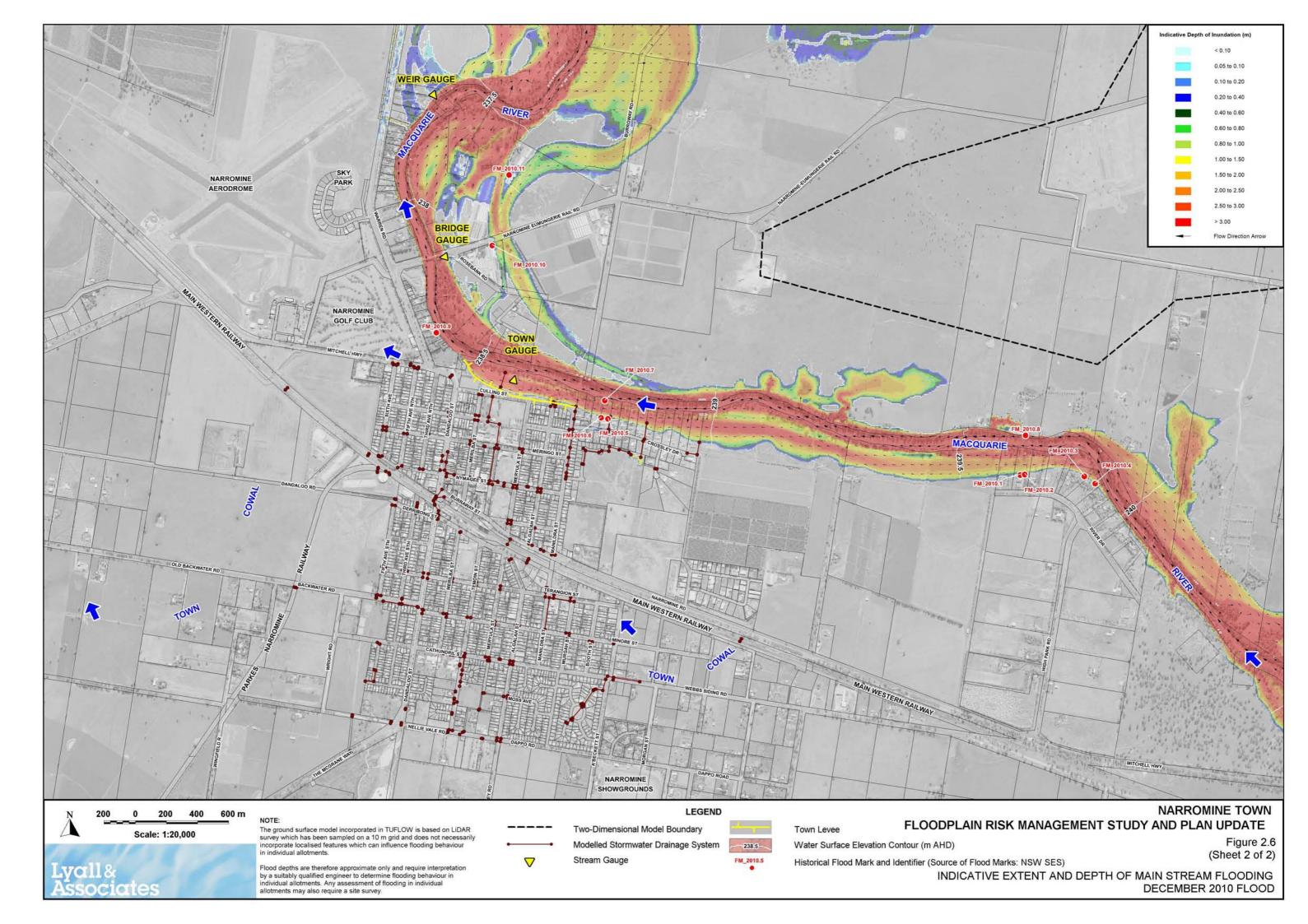


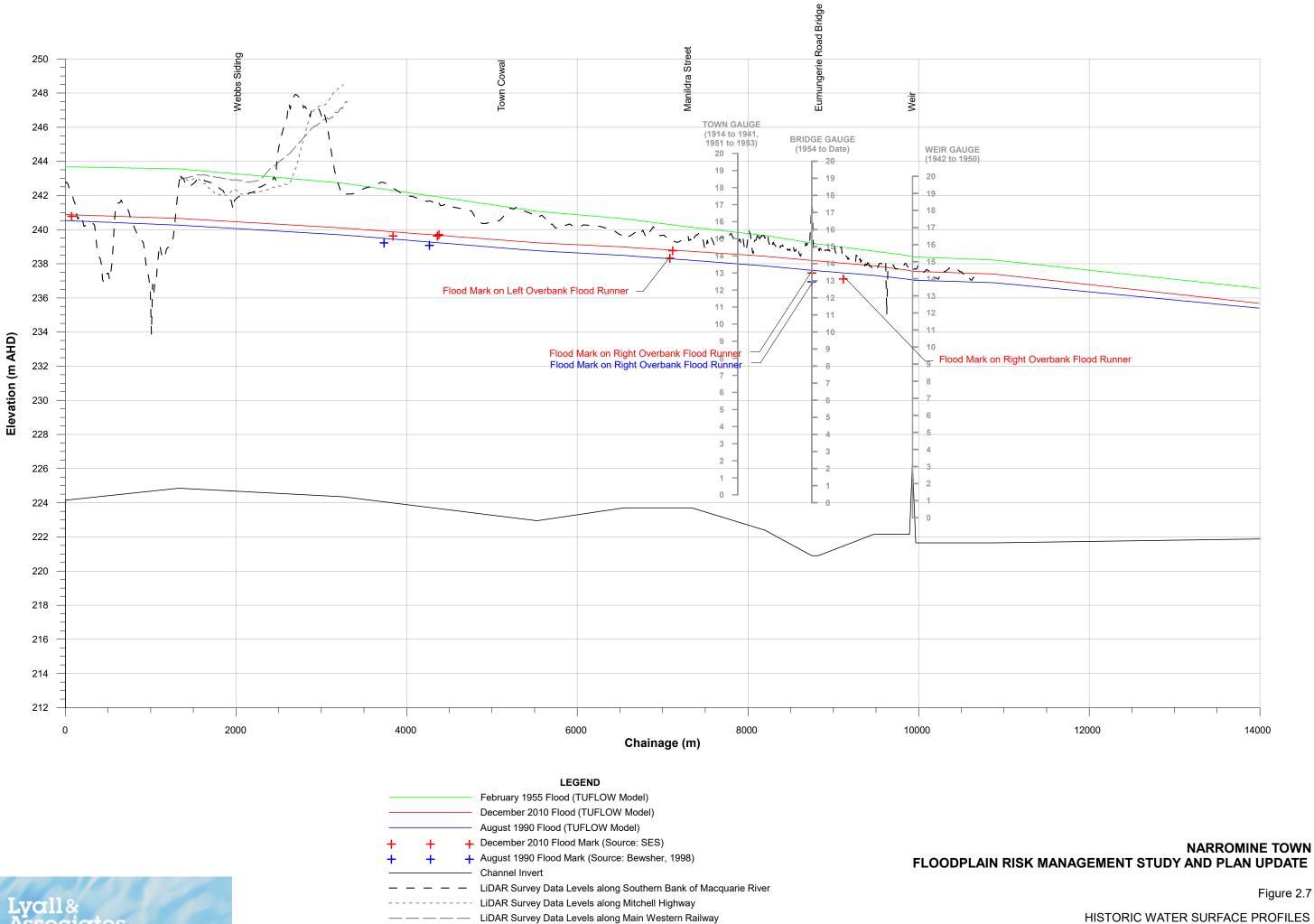


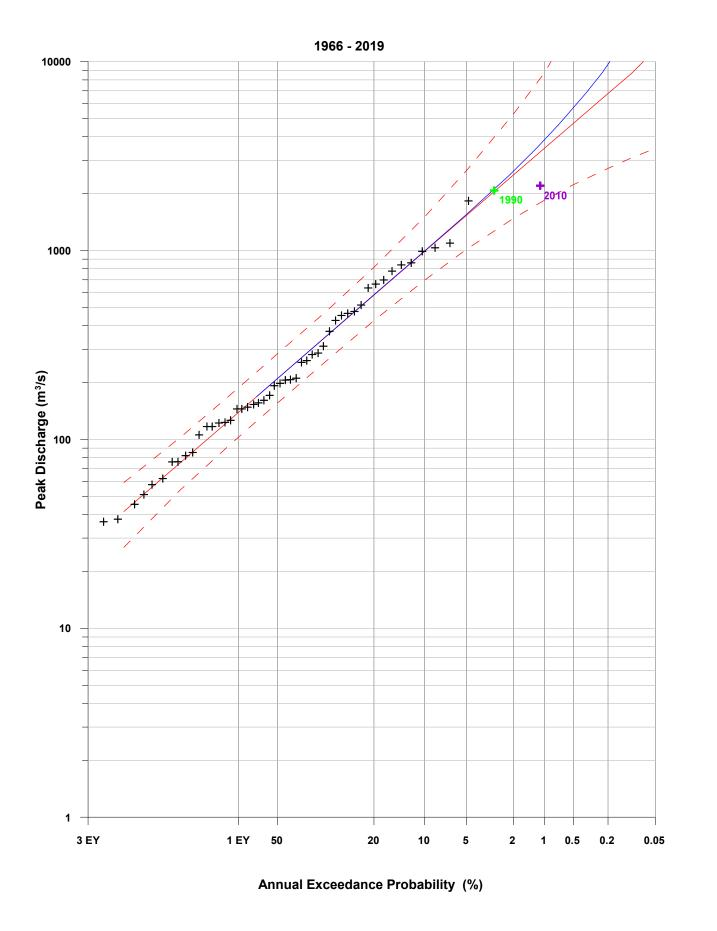


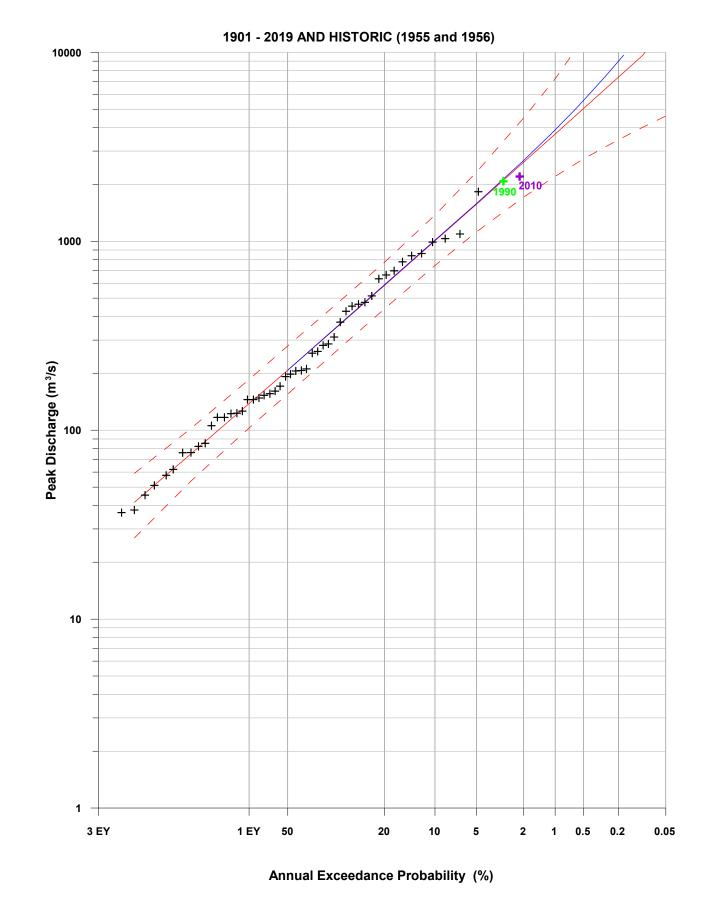




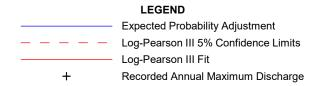






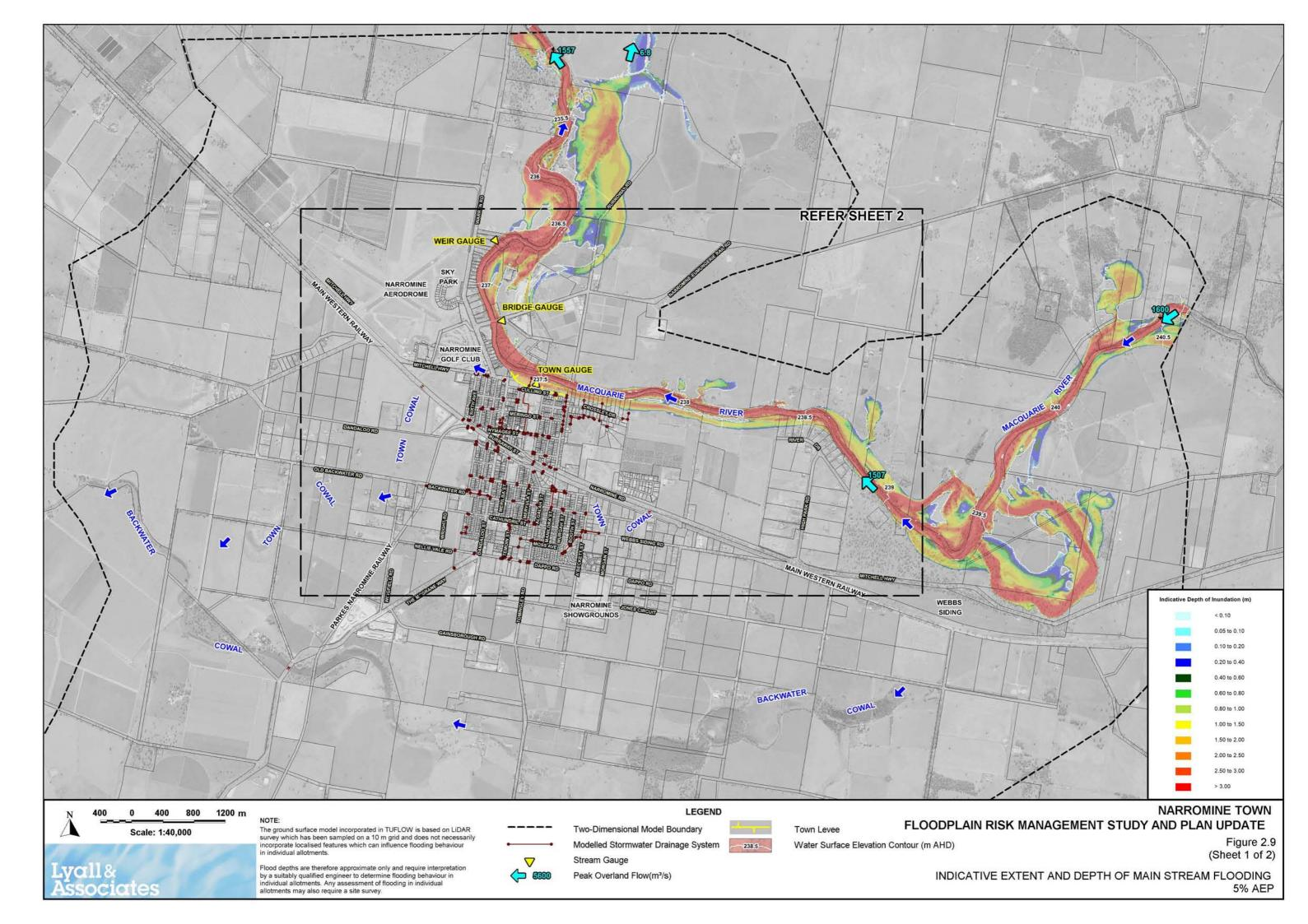


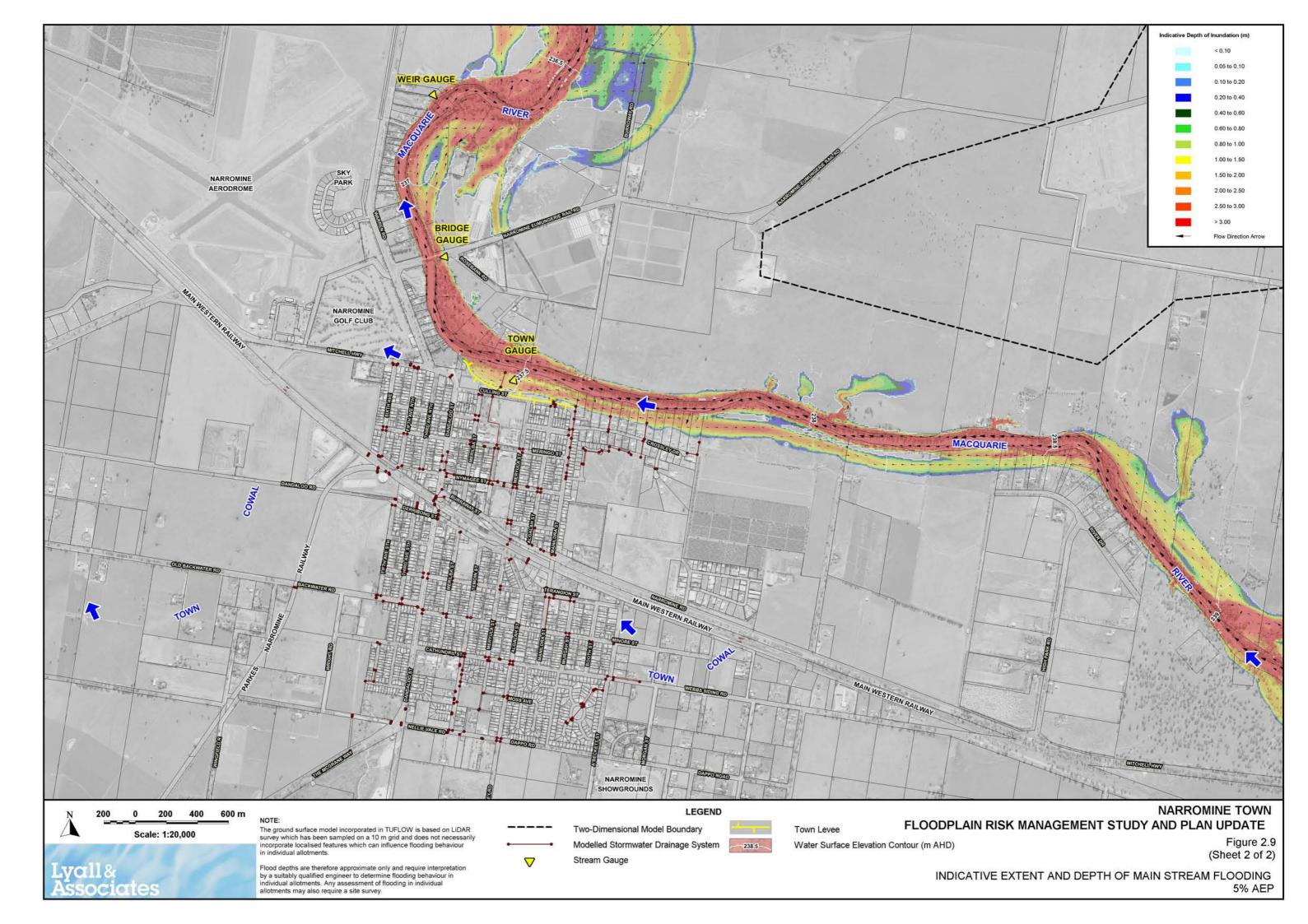


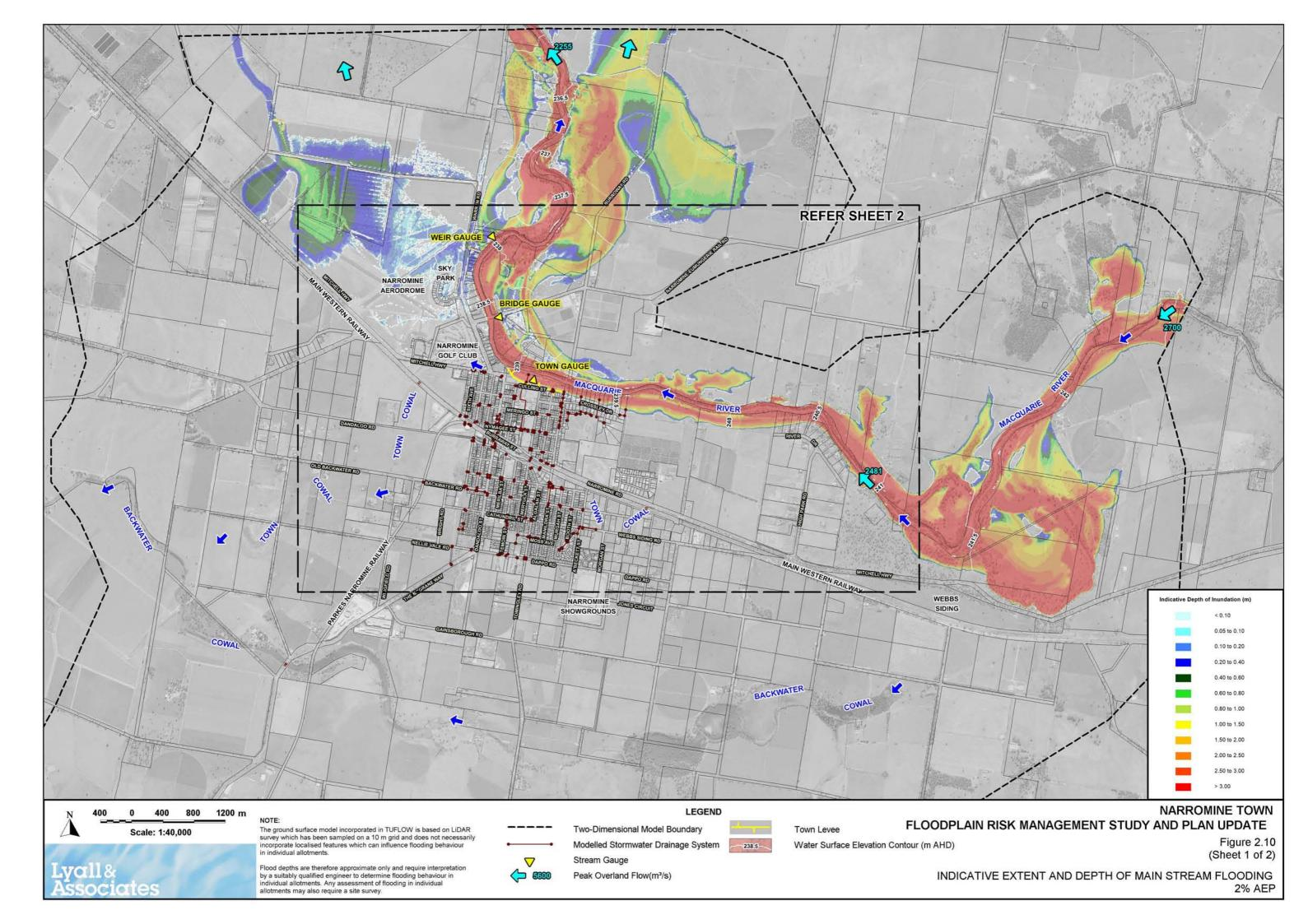


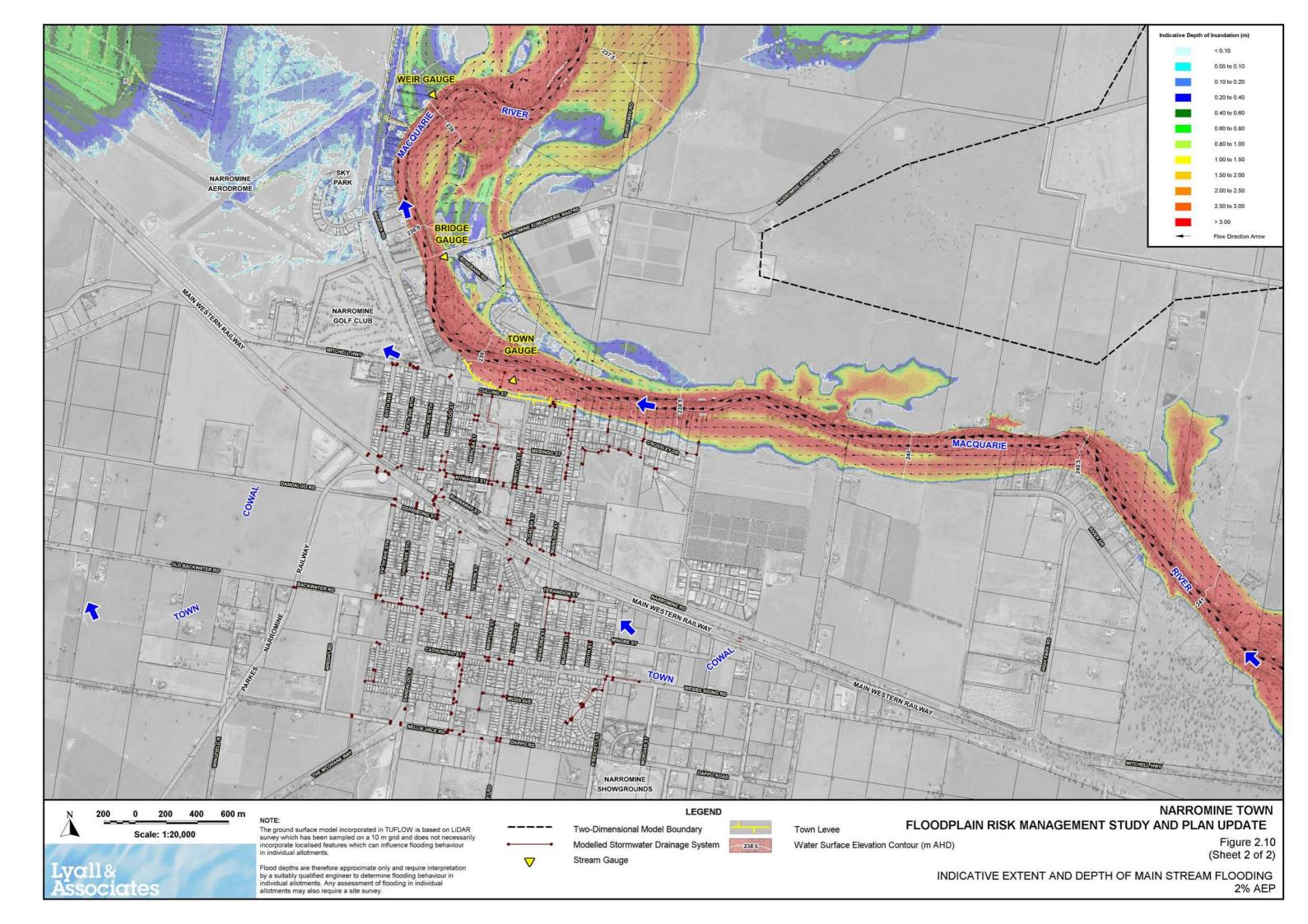
NARROMINE TOWN FLOODPLAIN RISK MANAGEMENT STUDY AND PLAN UPDATE

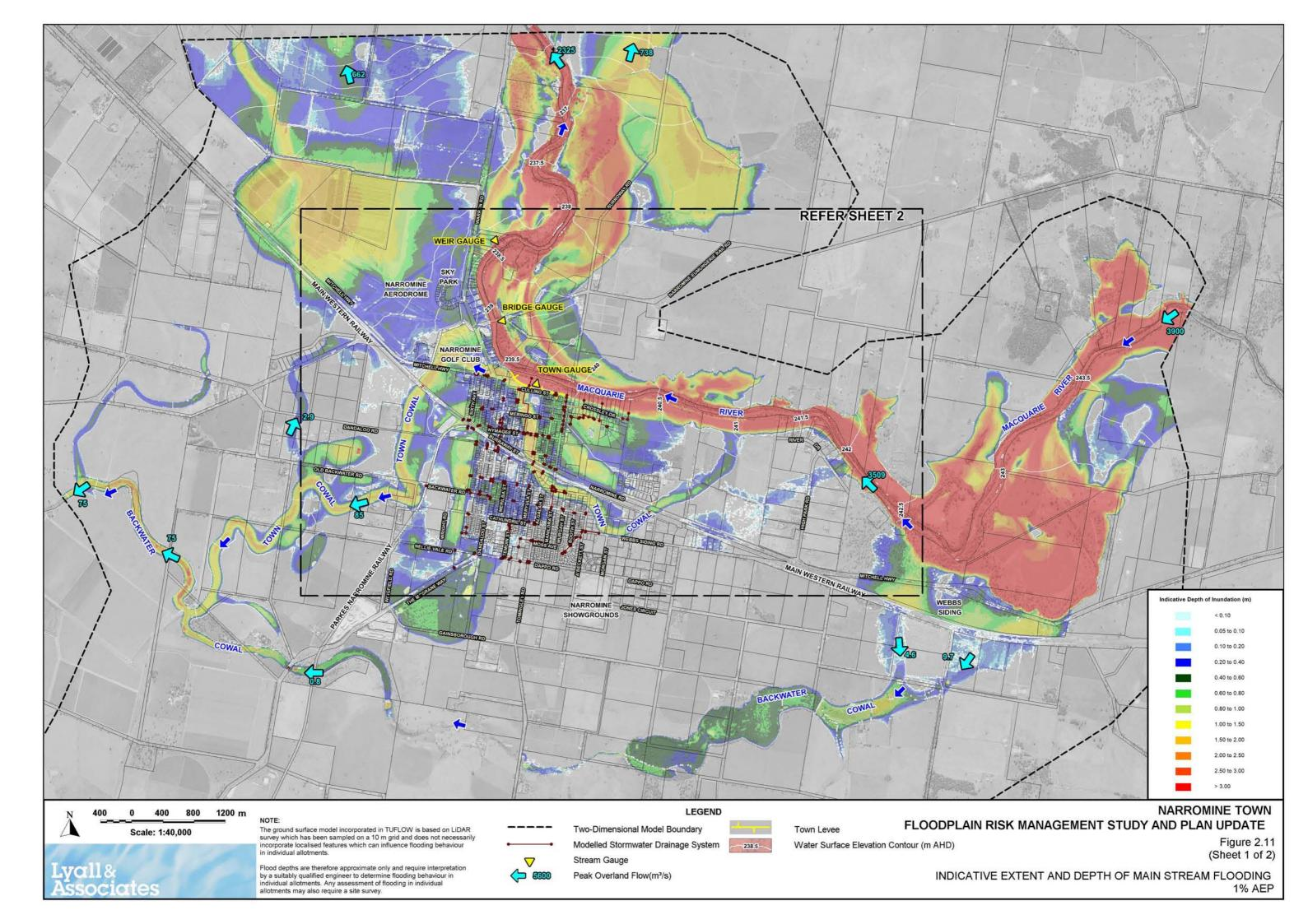
Figure 2.8

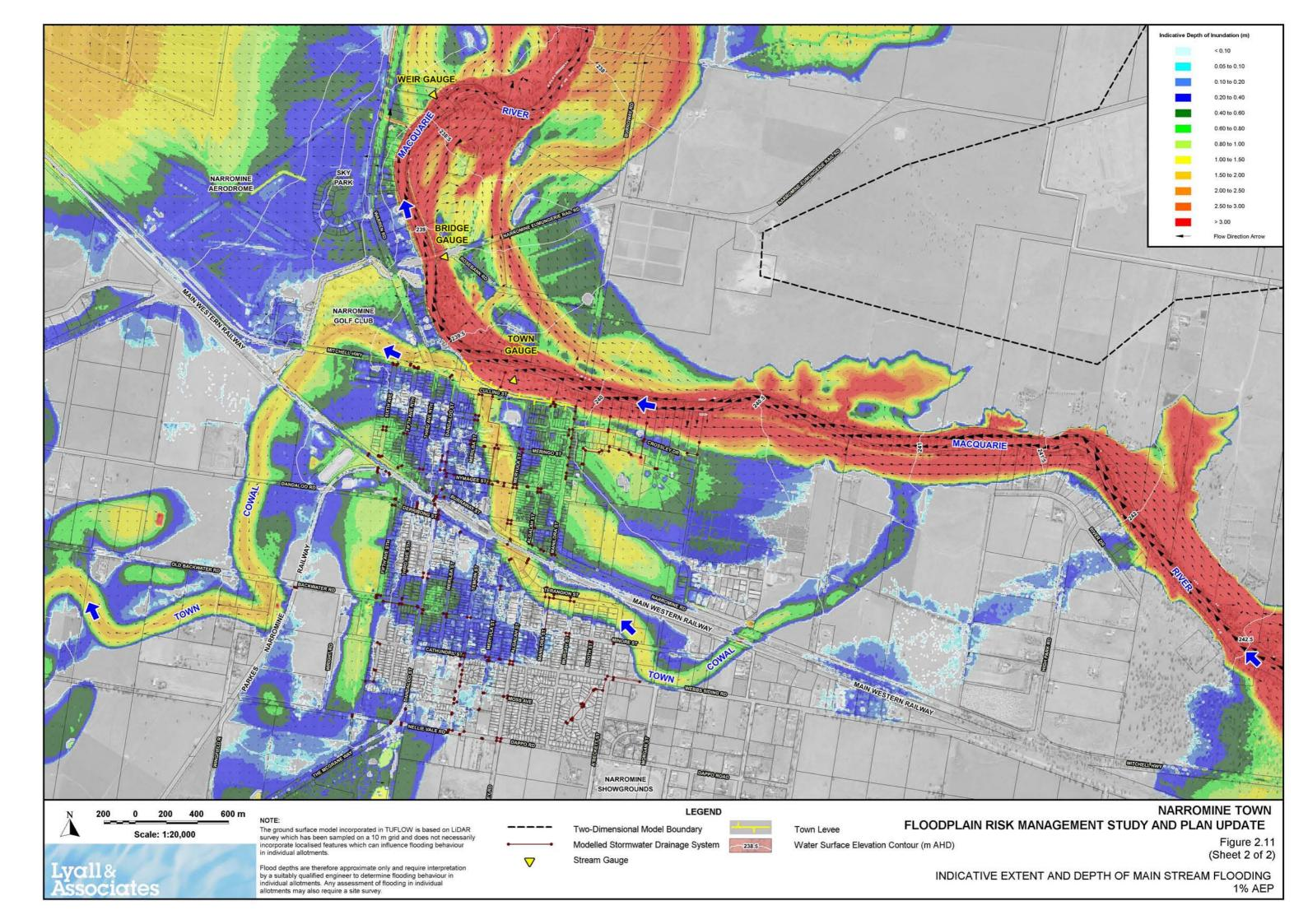


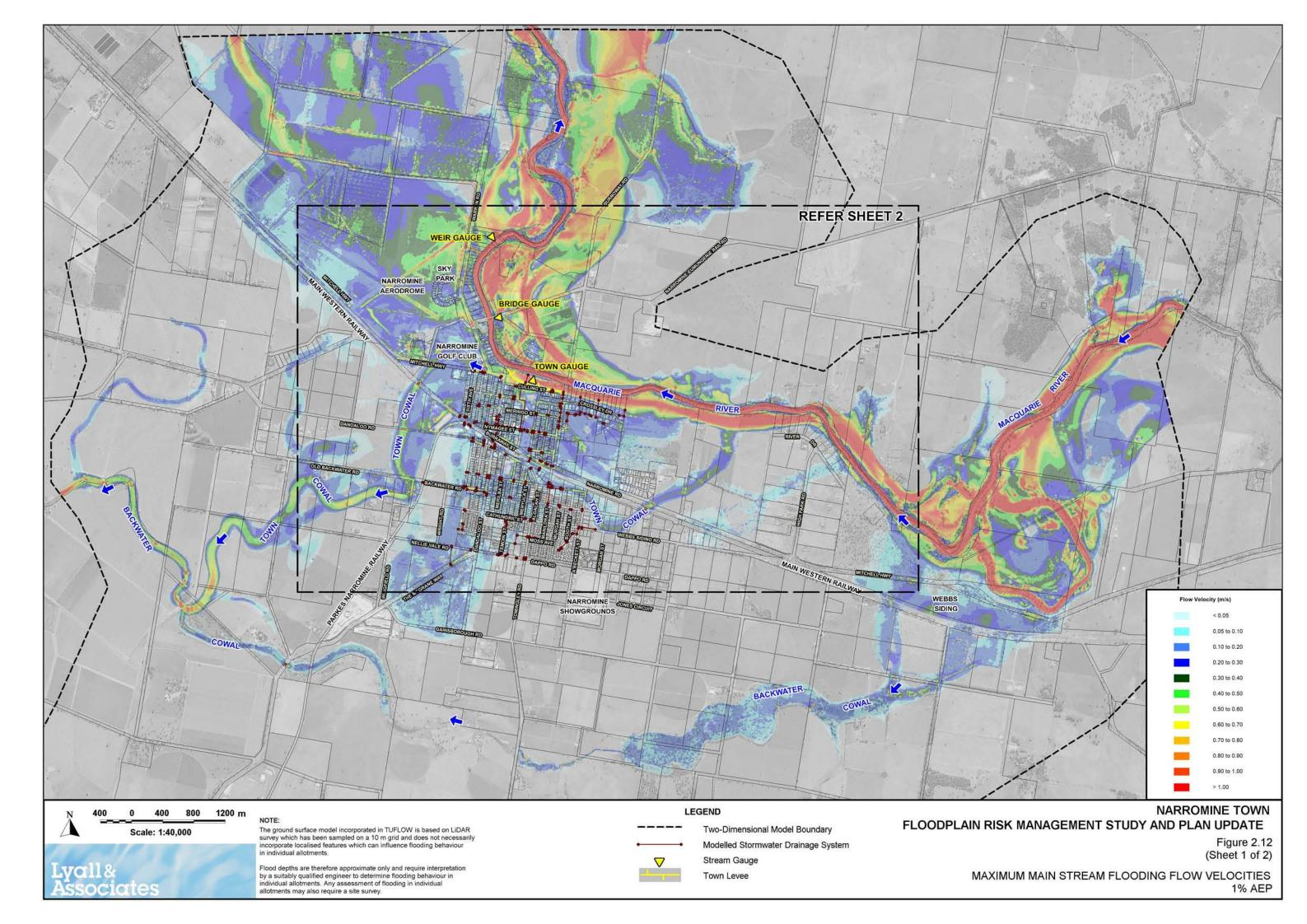


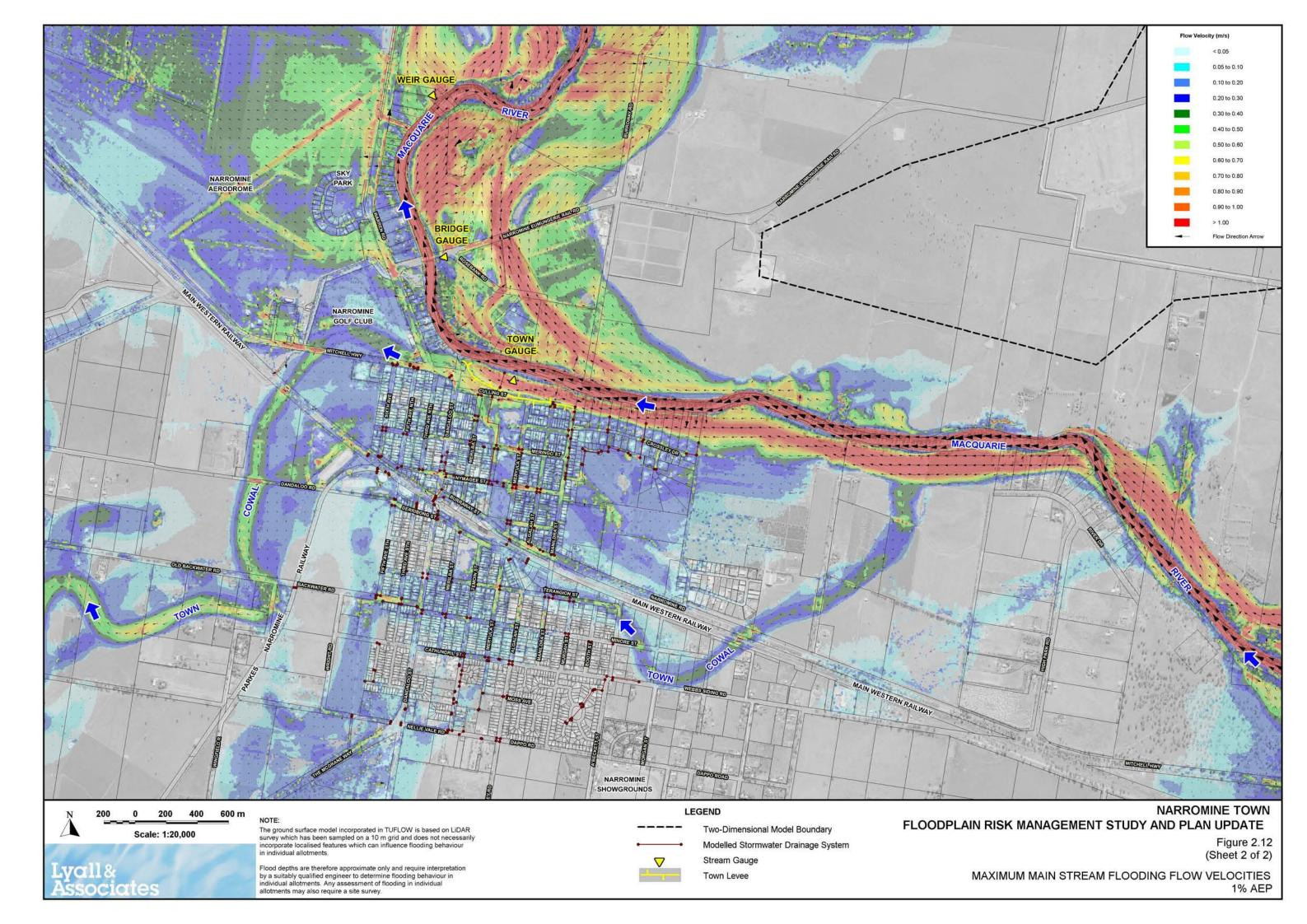


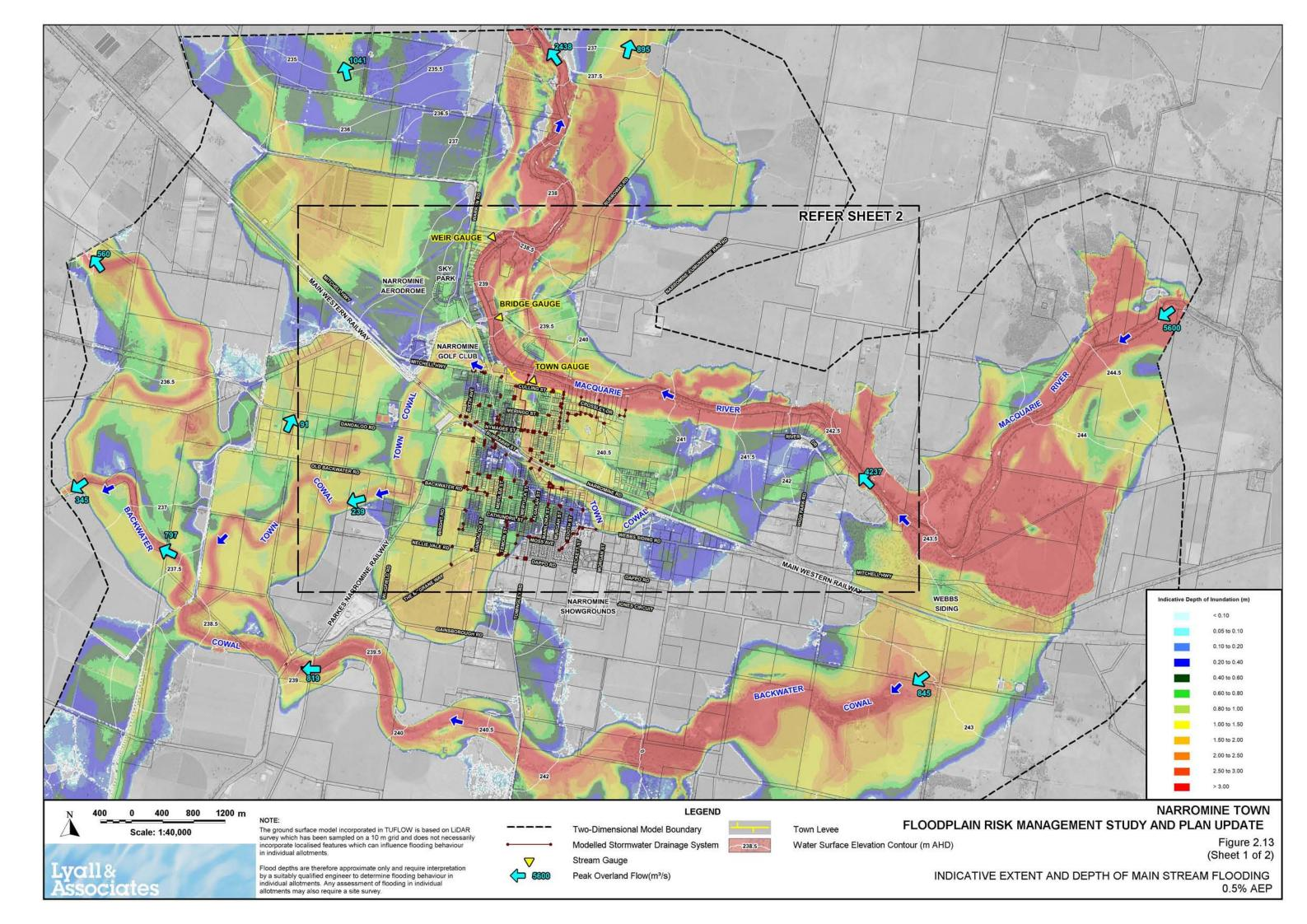


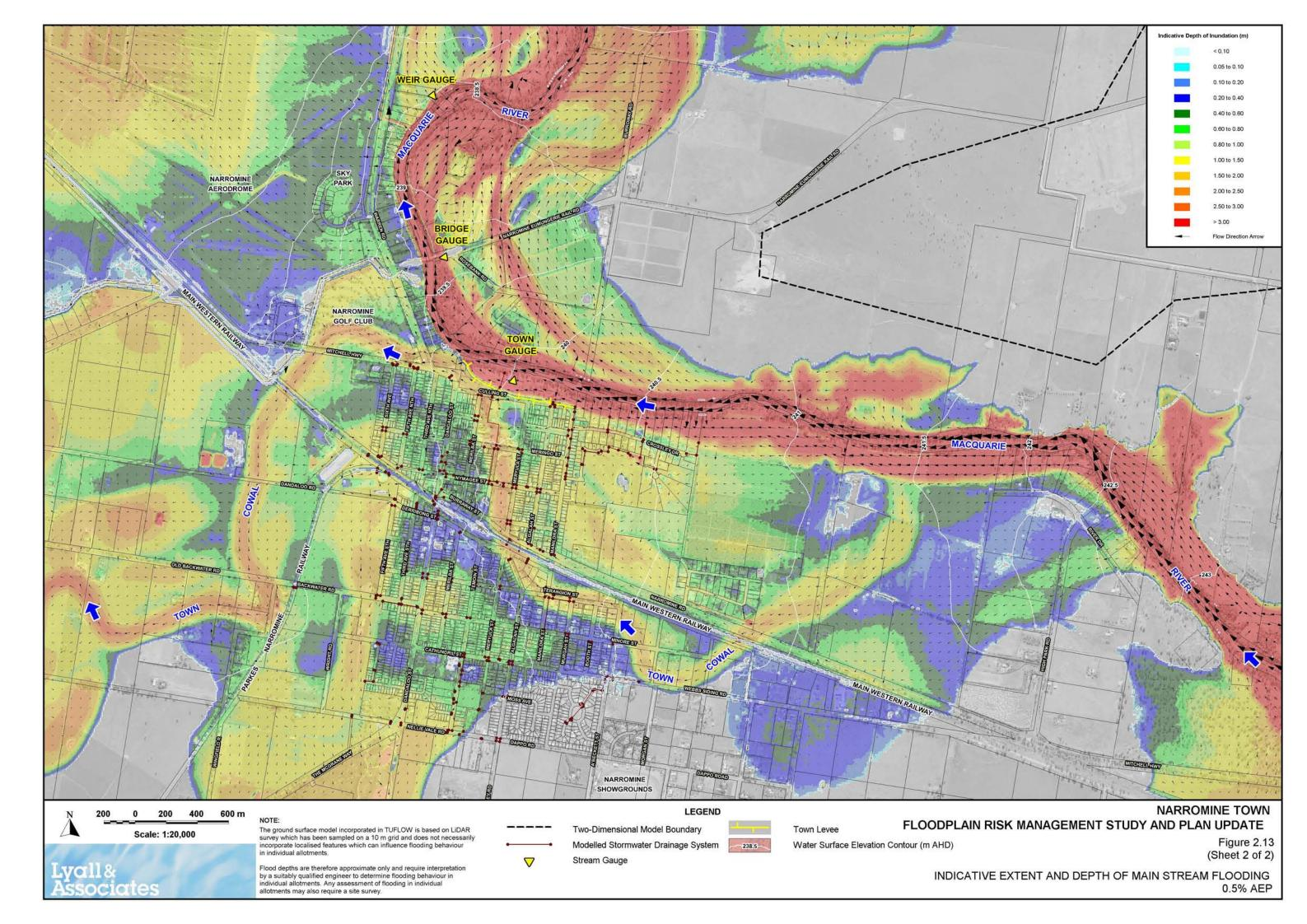


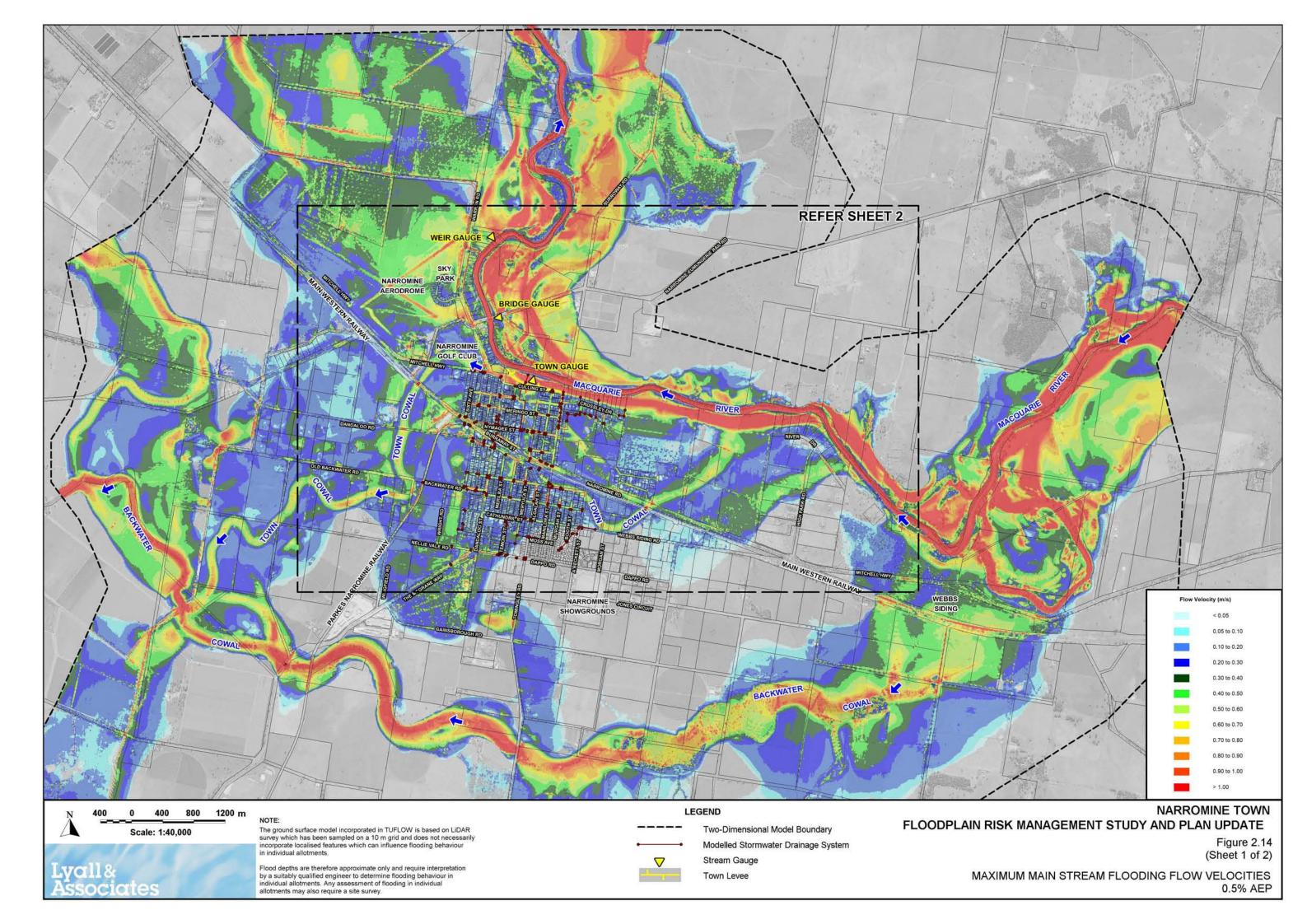


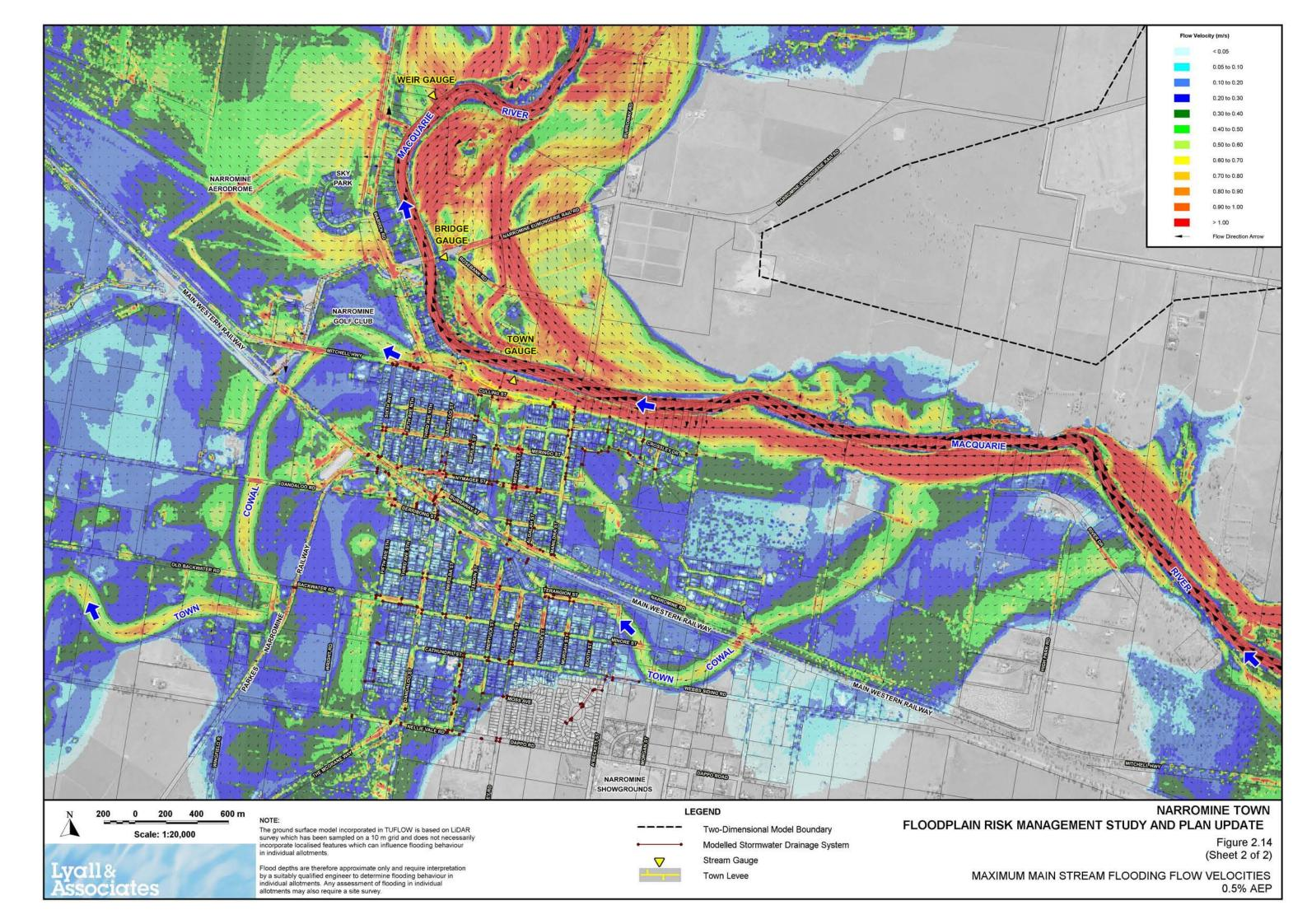


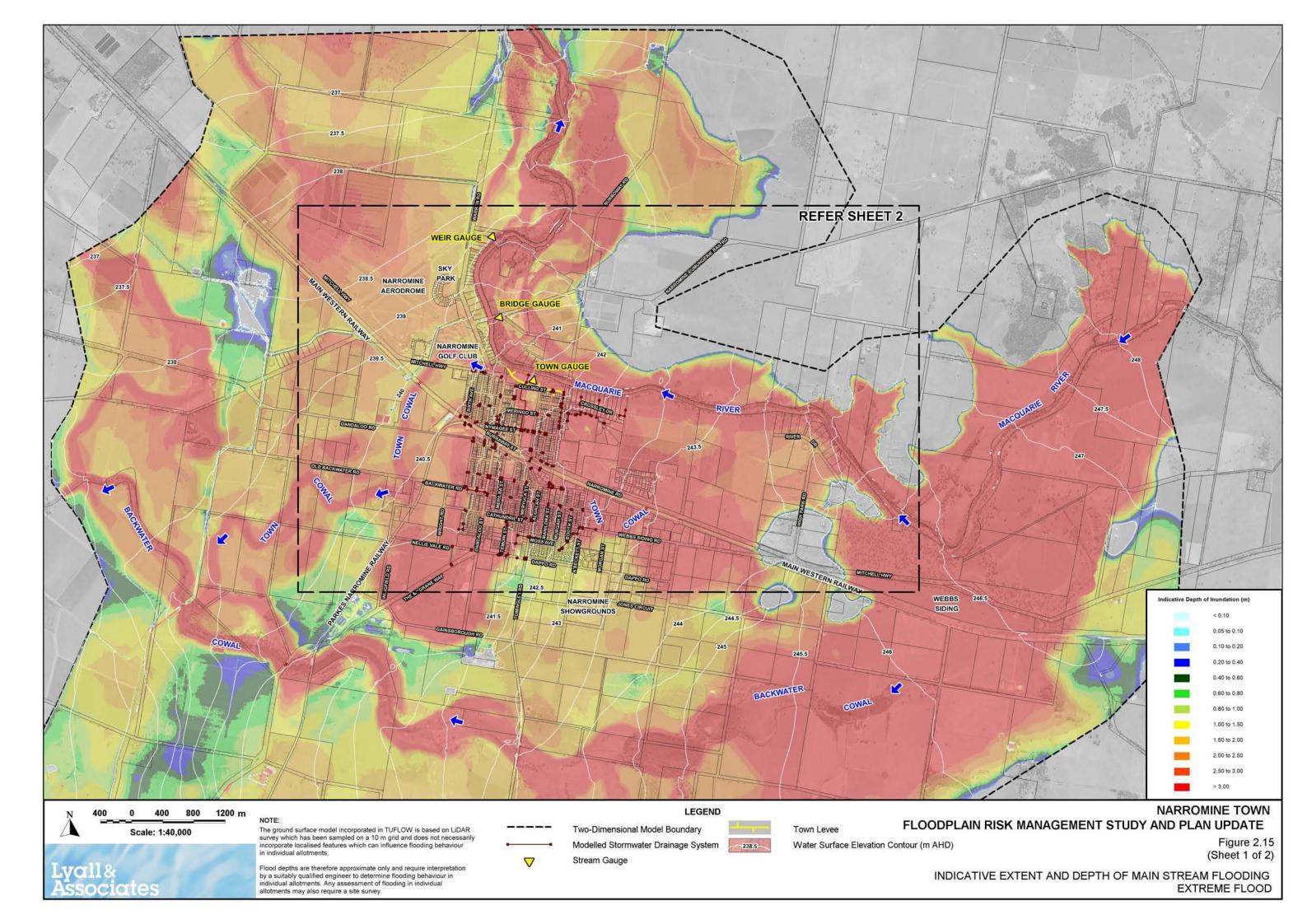


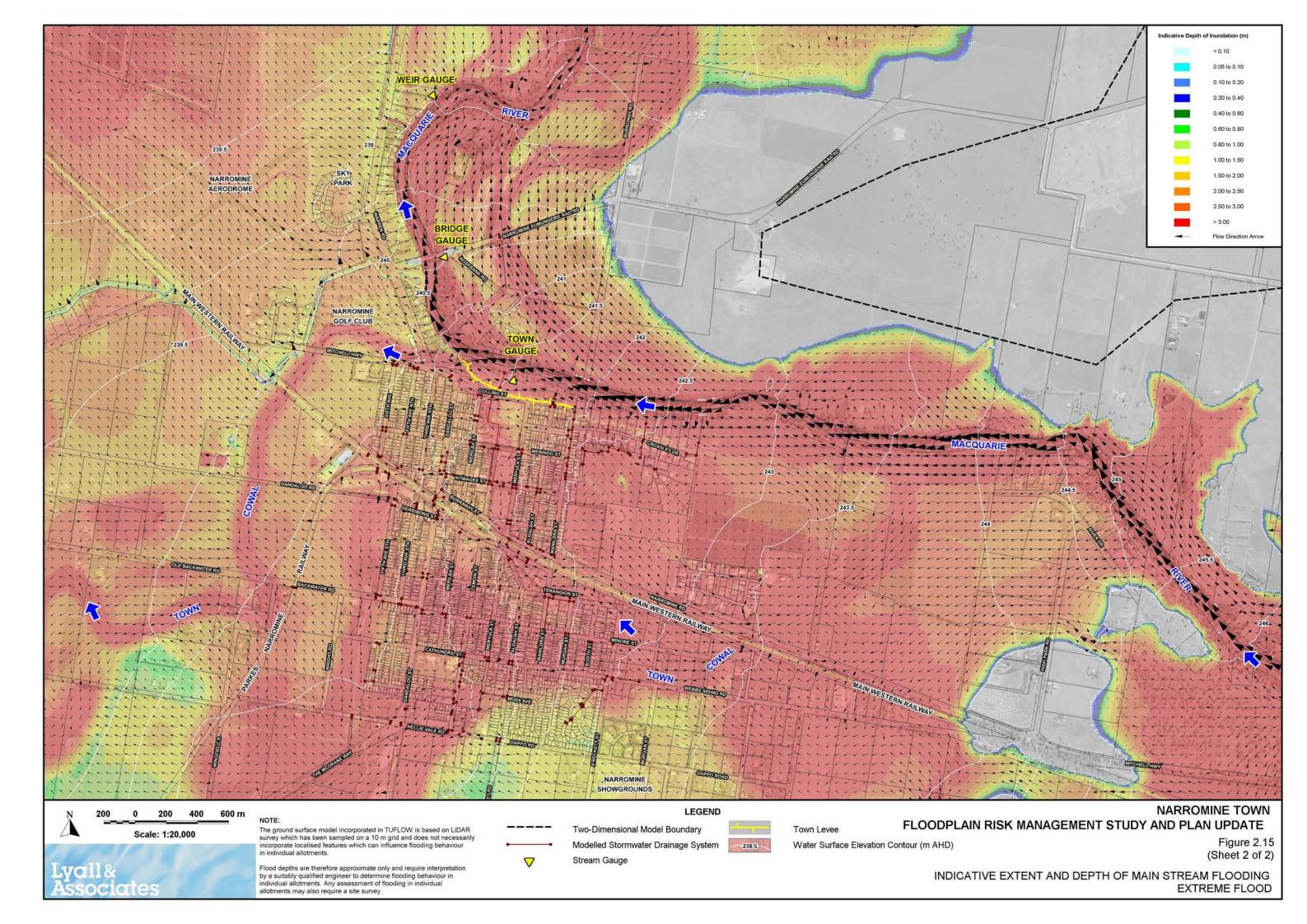


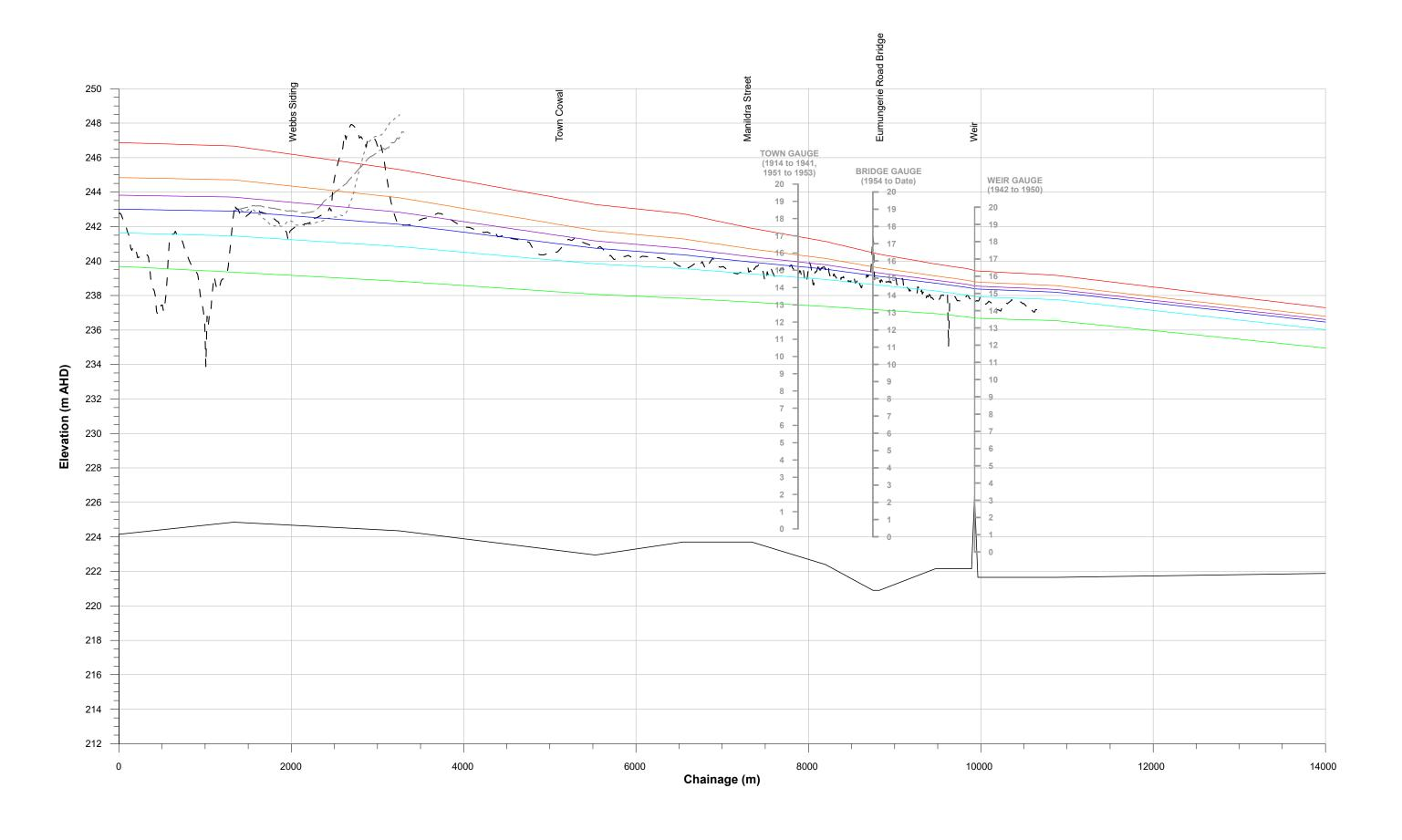












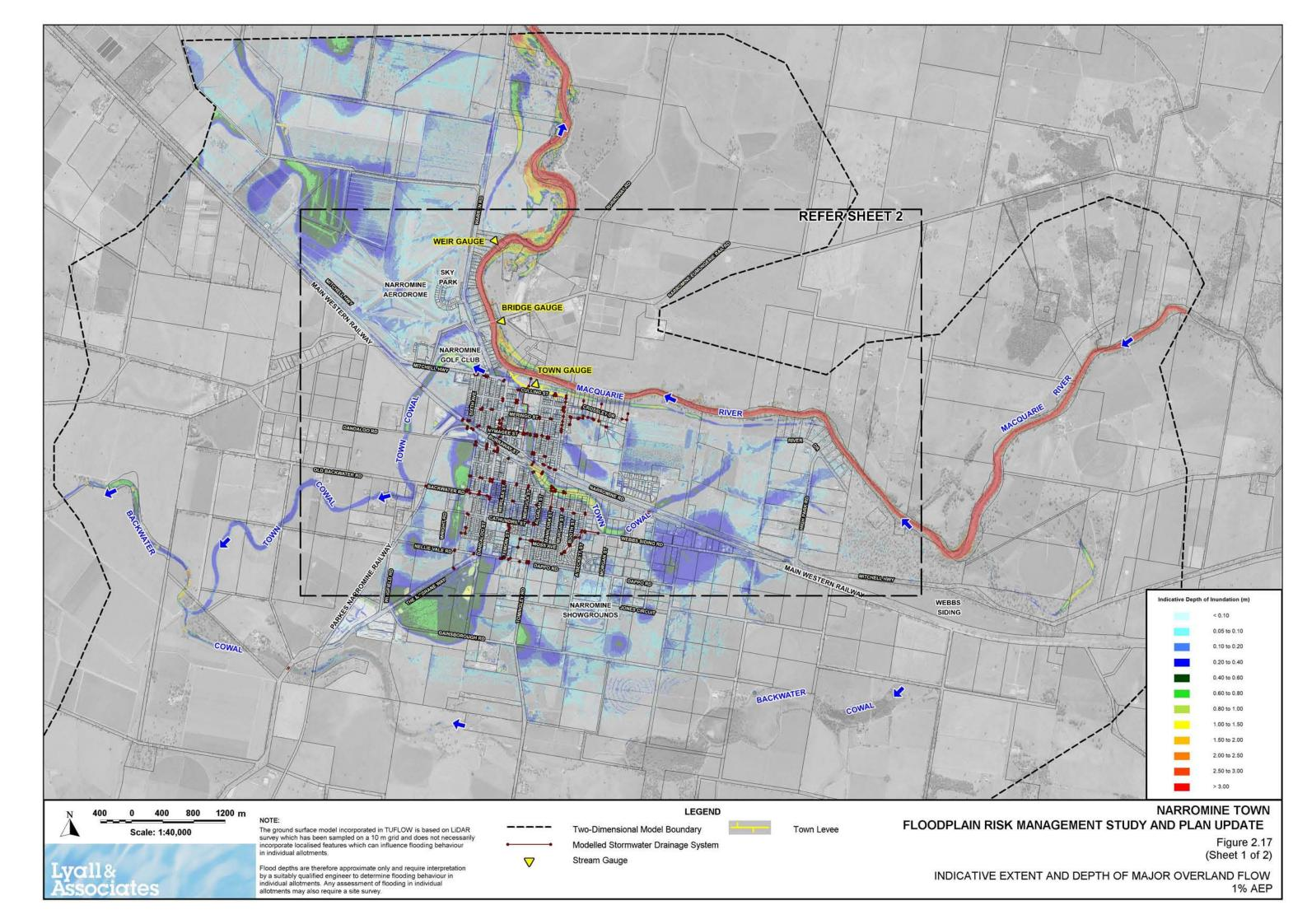
LEGEND

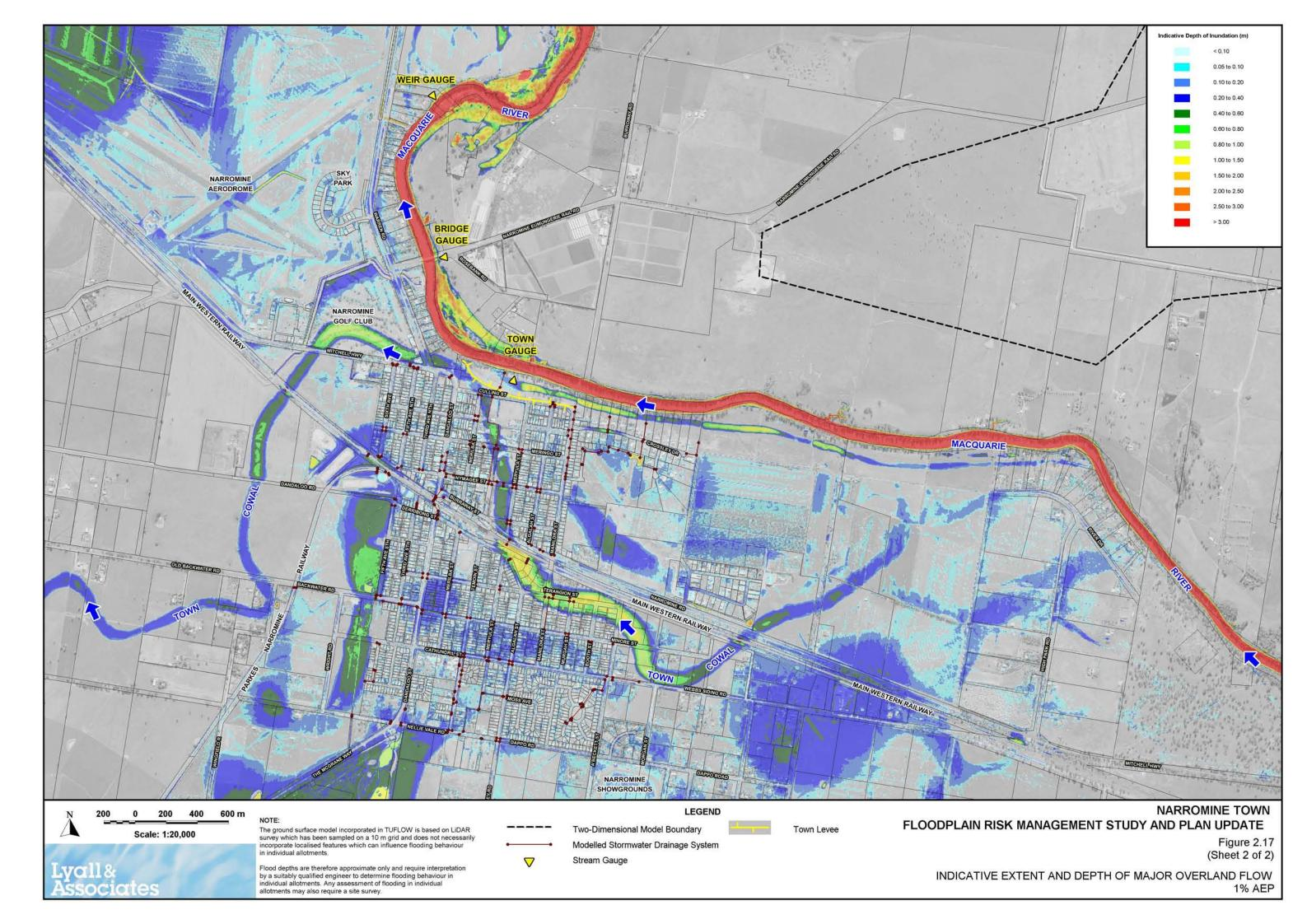
5% AEP

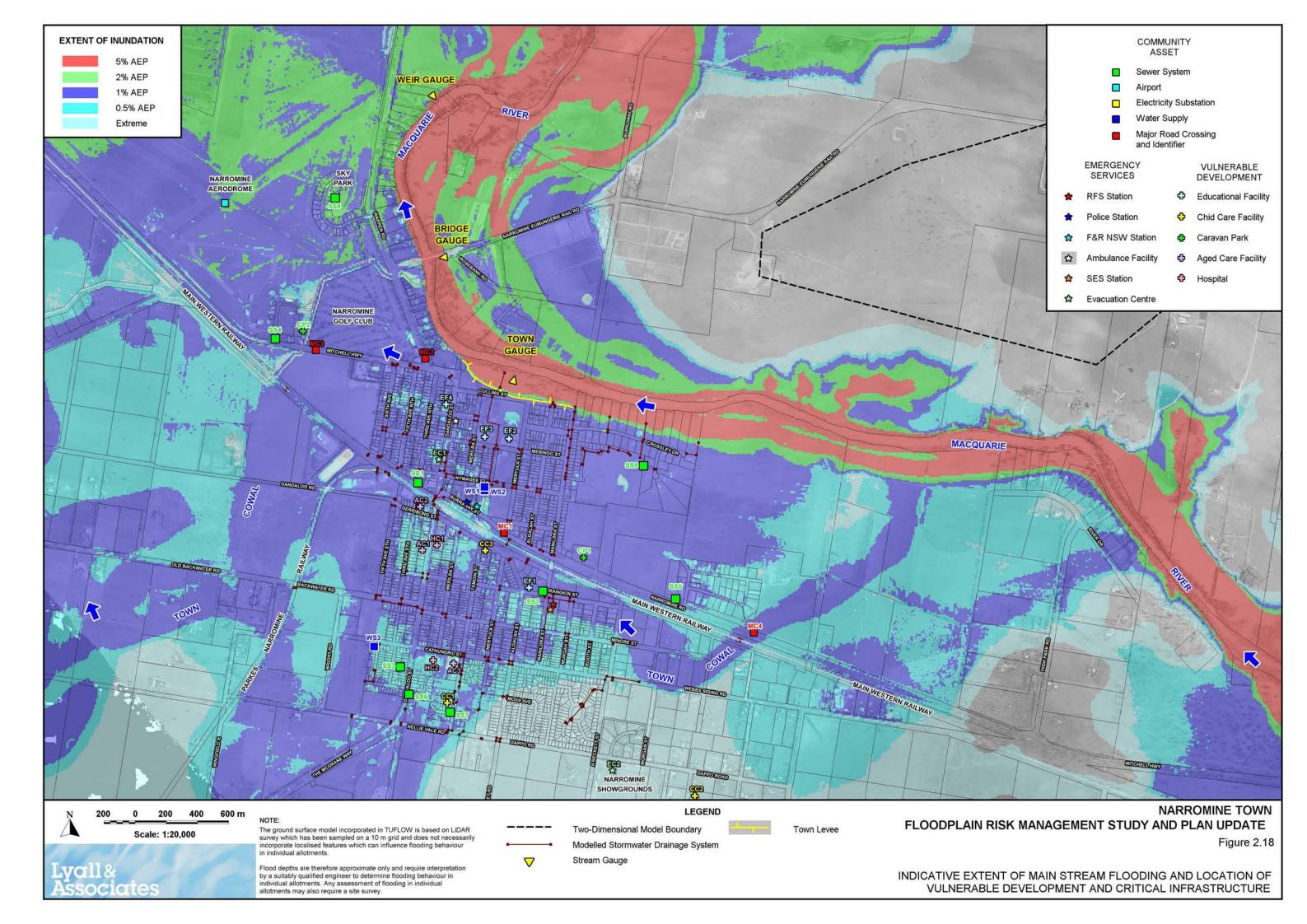


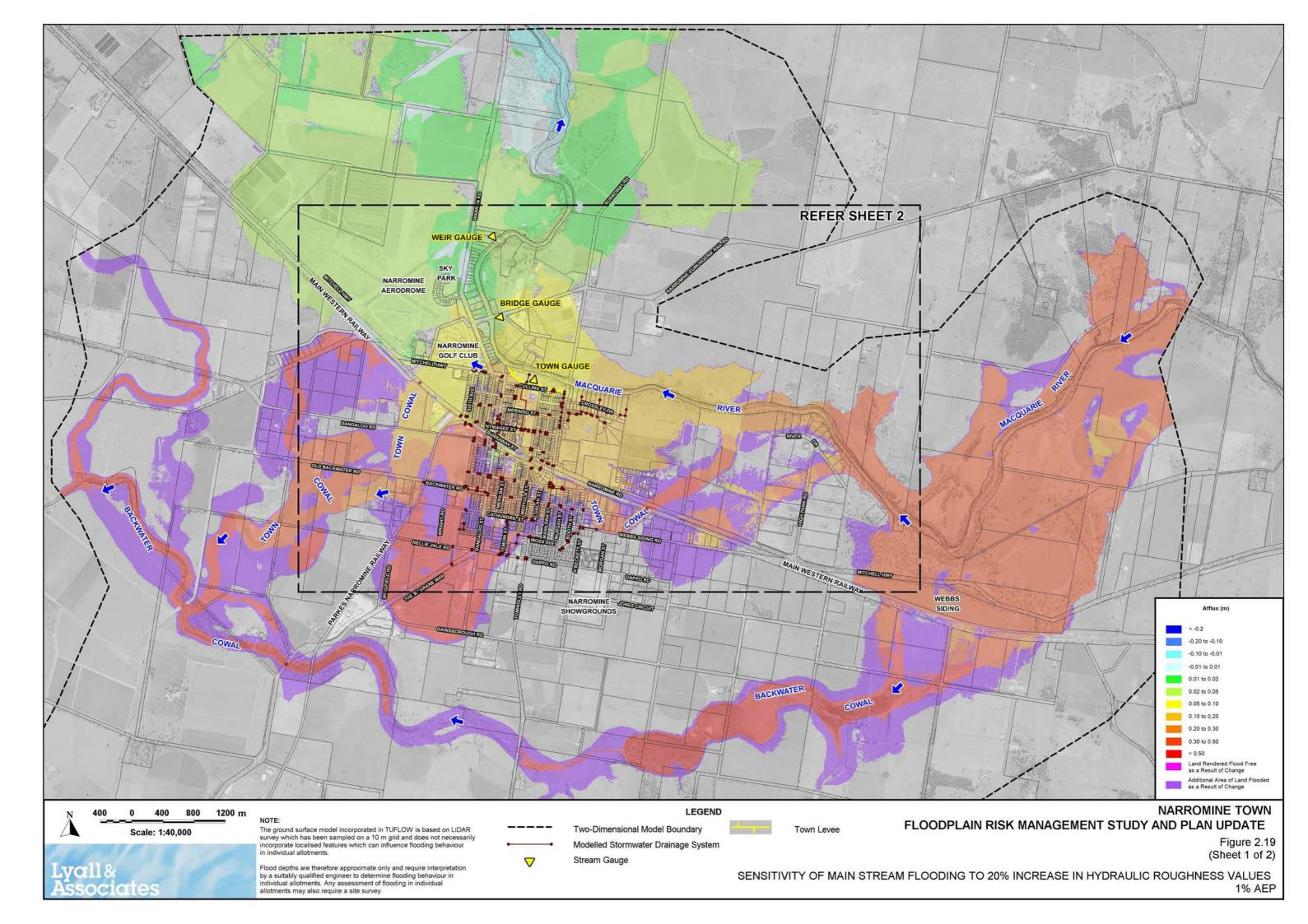
NARROMINE TOWN FLOODPLAIN RISK MANAGEMENT STUDY AND PLAN UPDATE

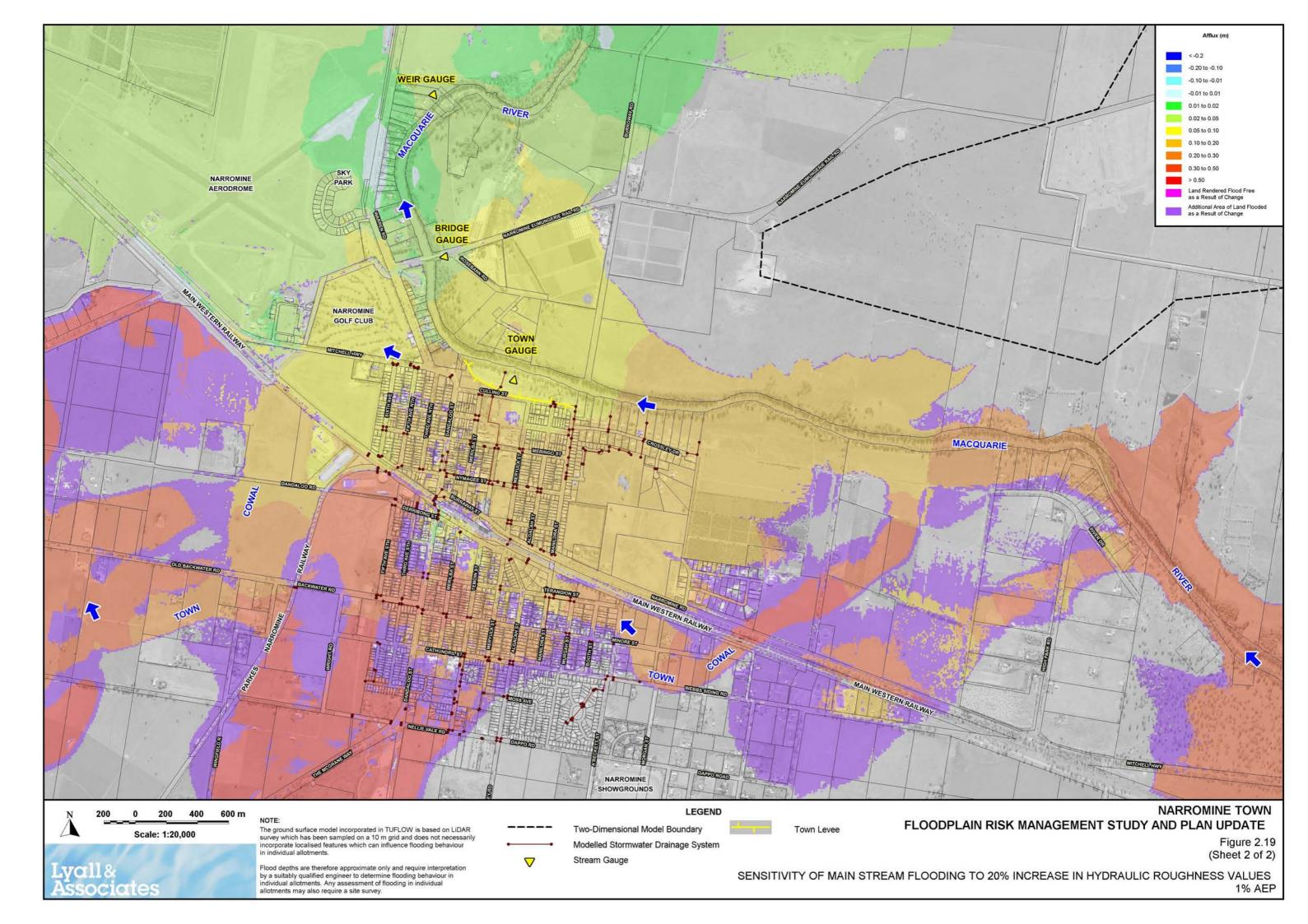


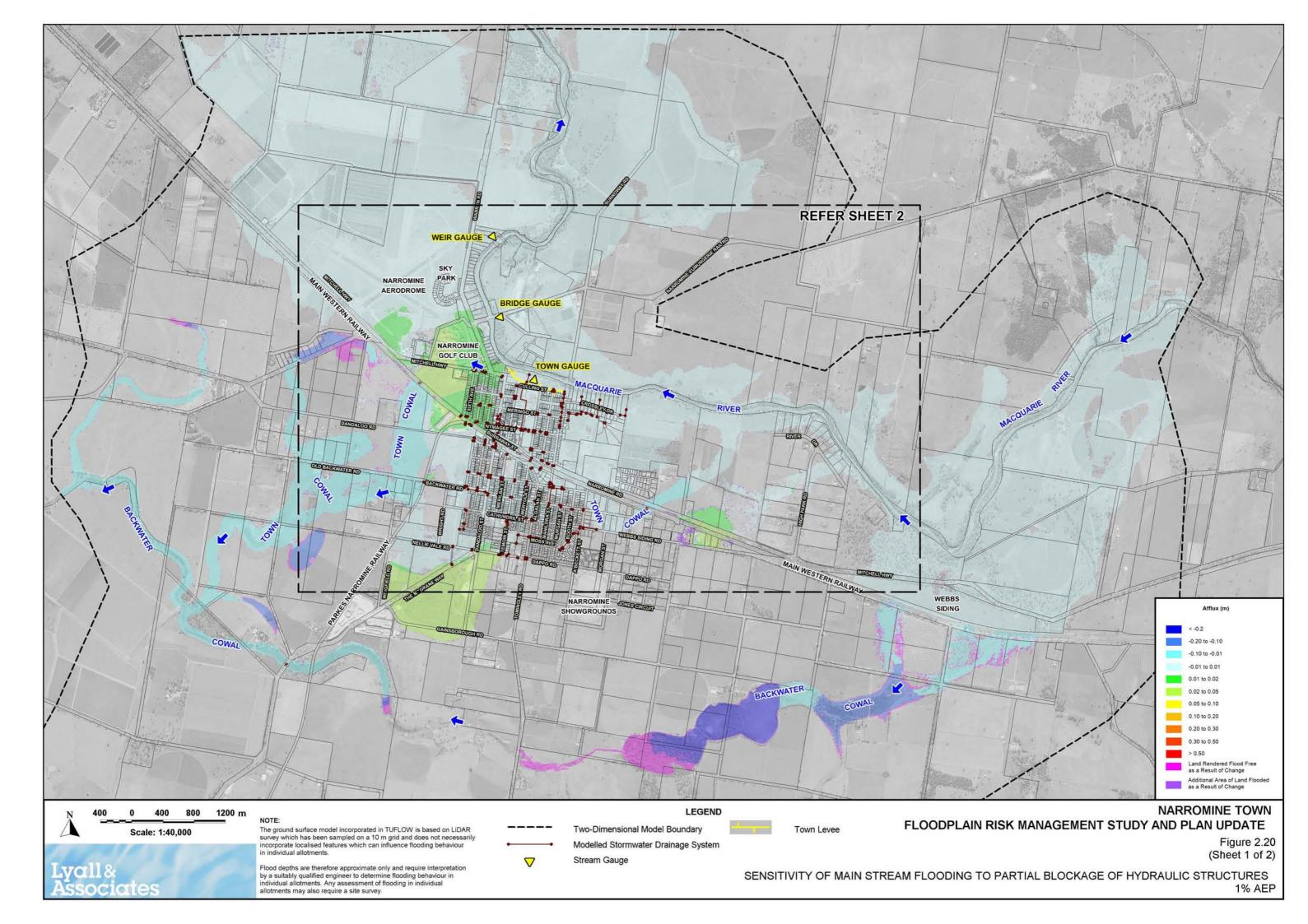


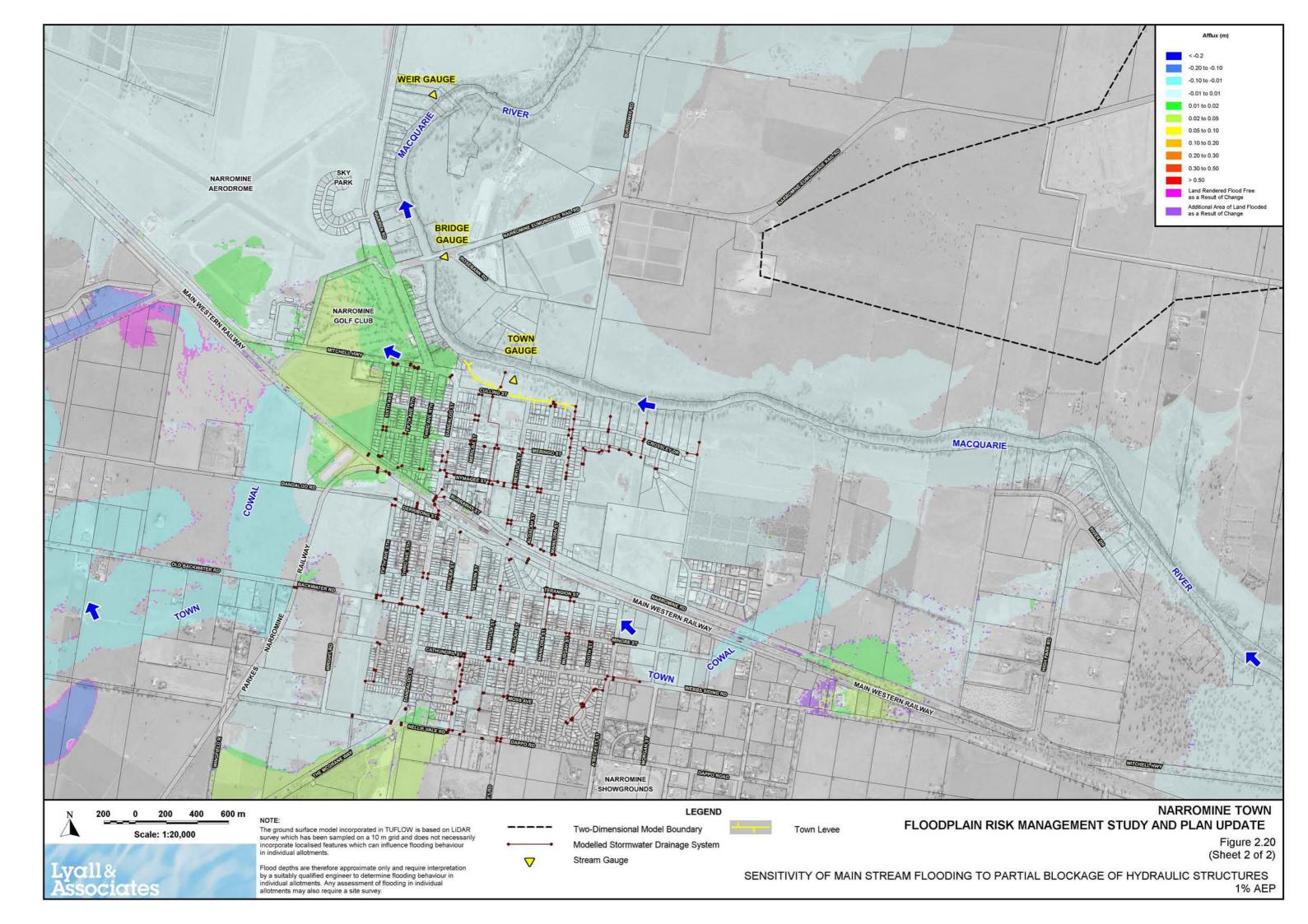


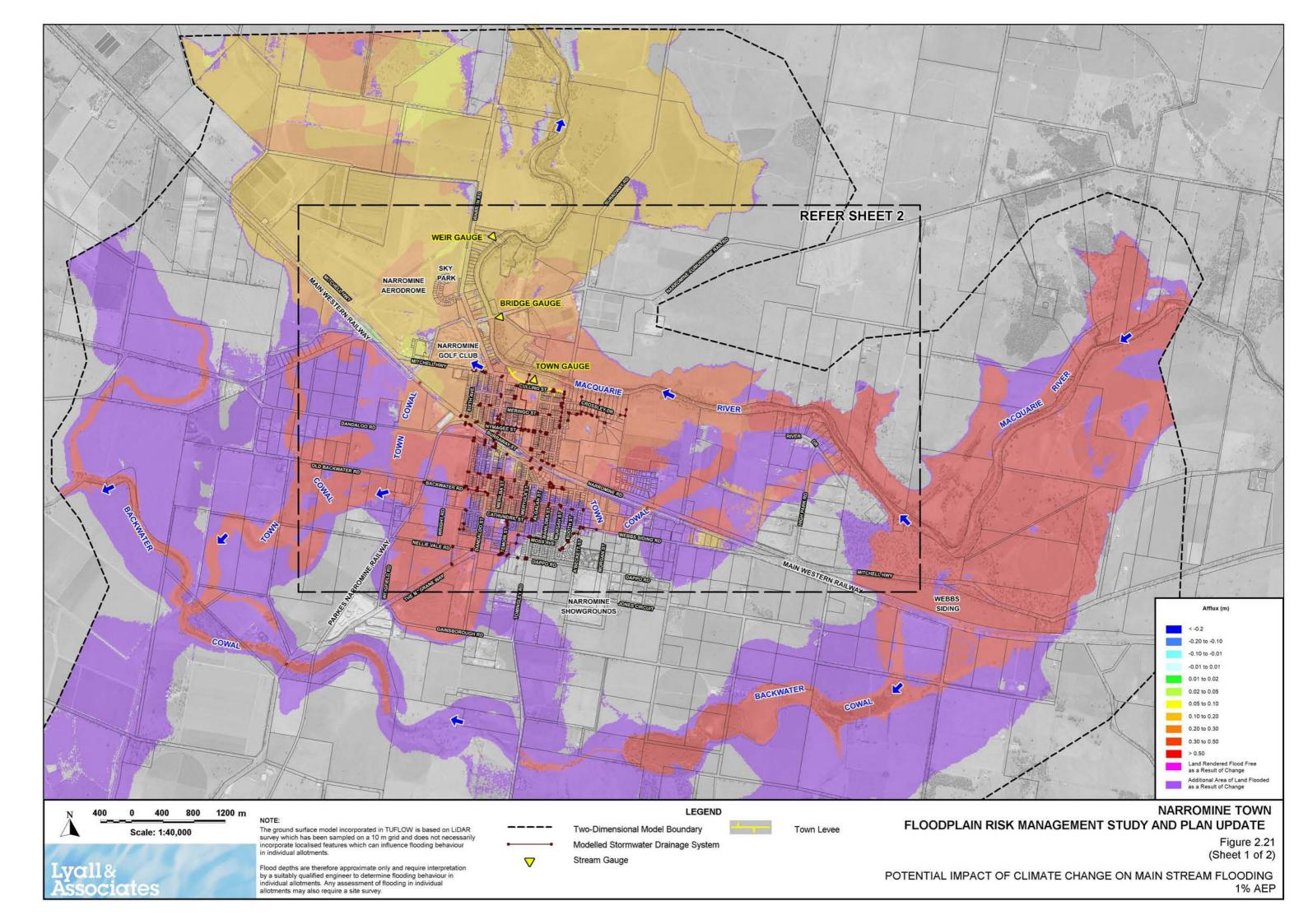


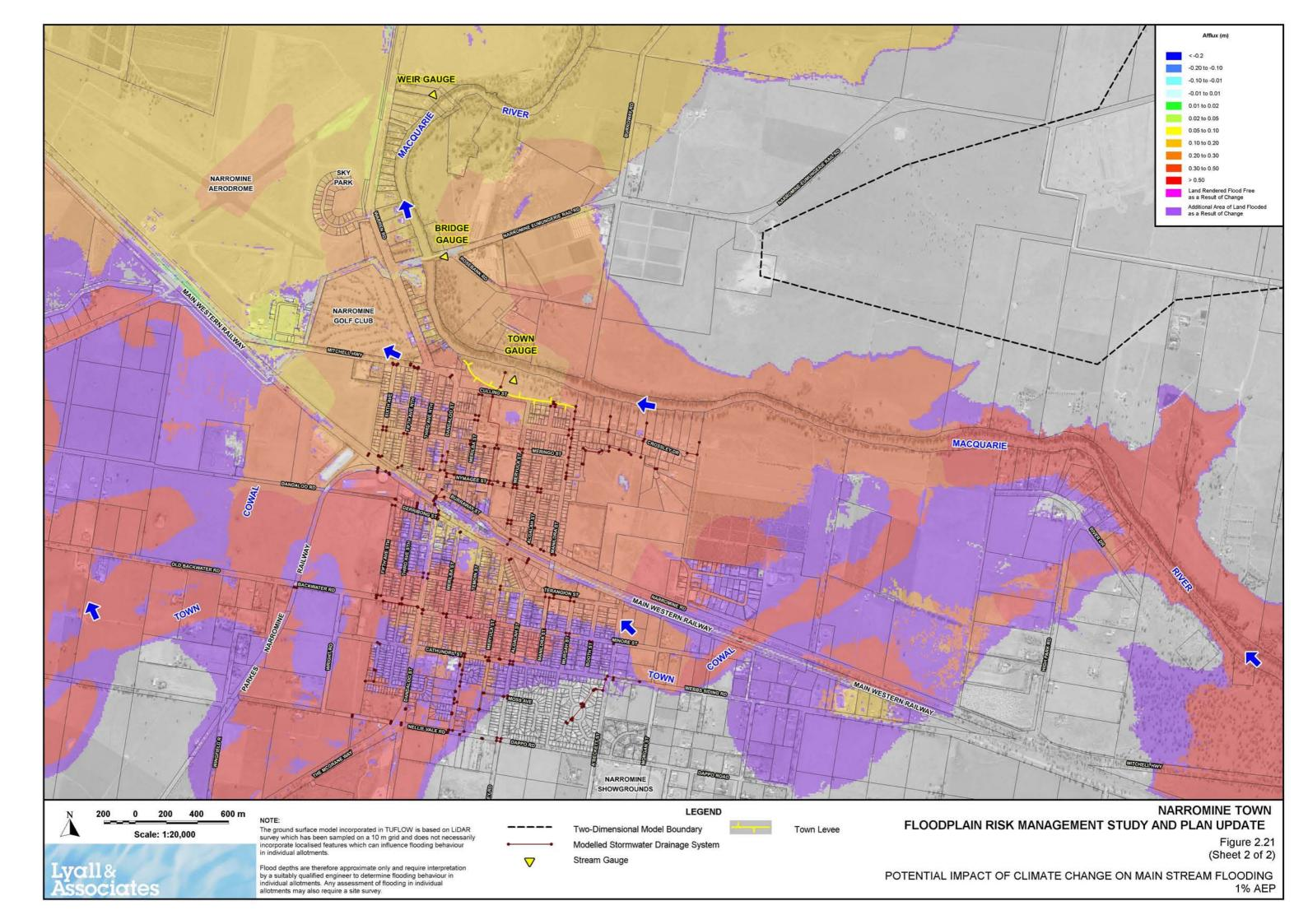


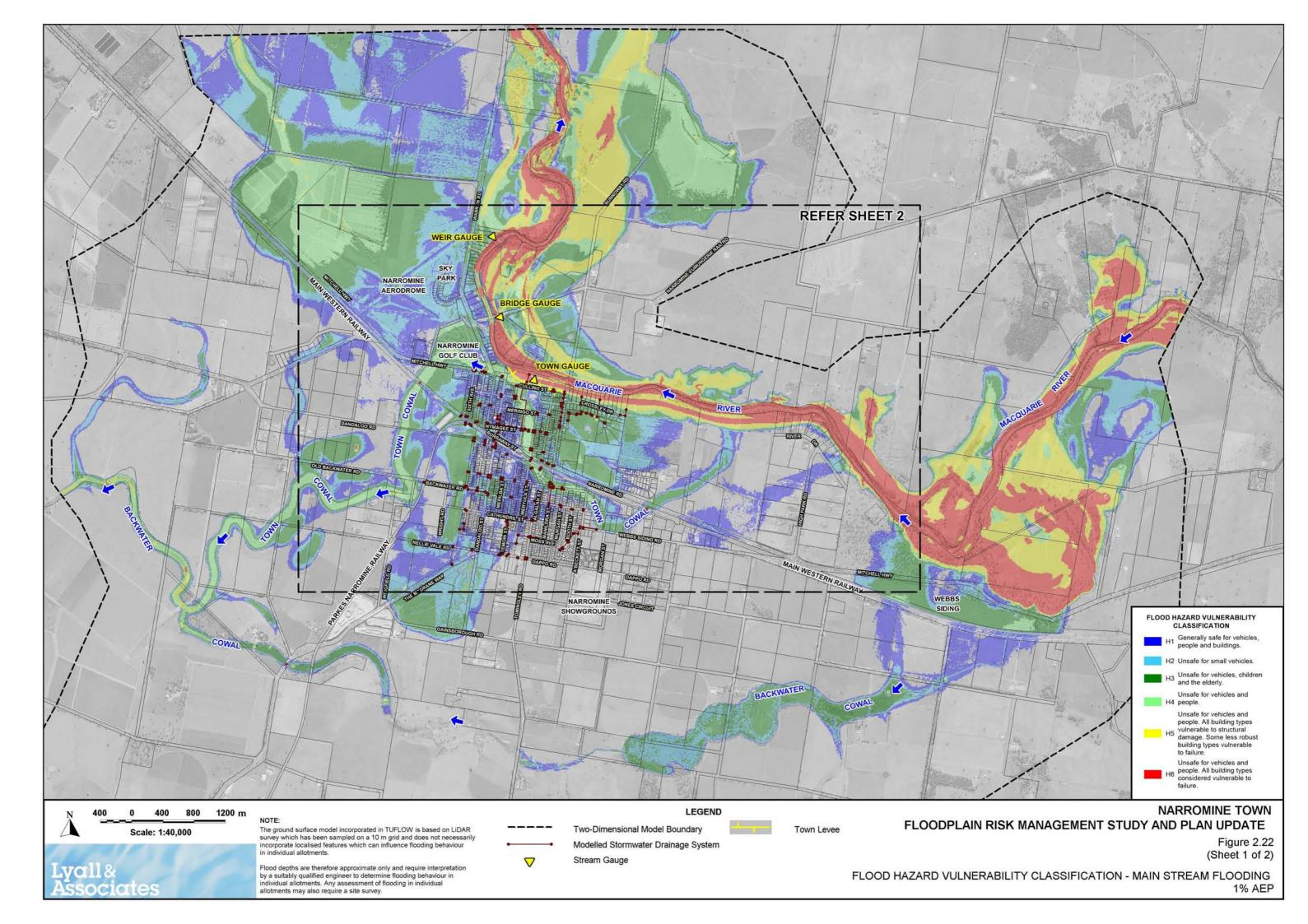


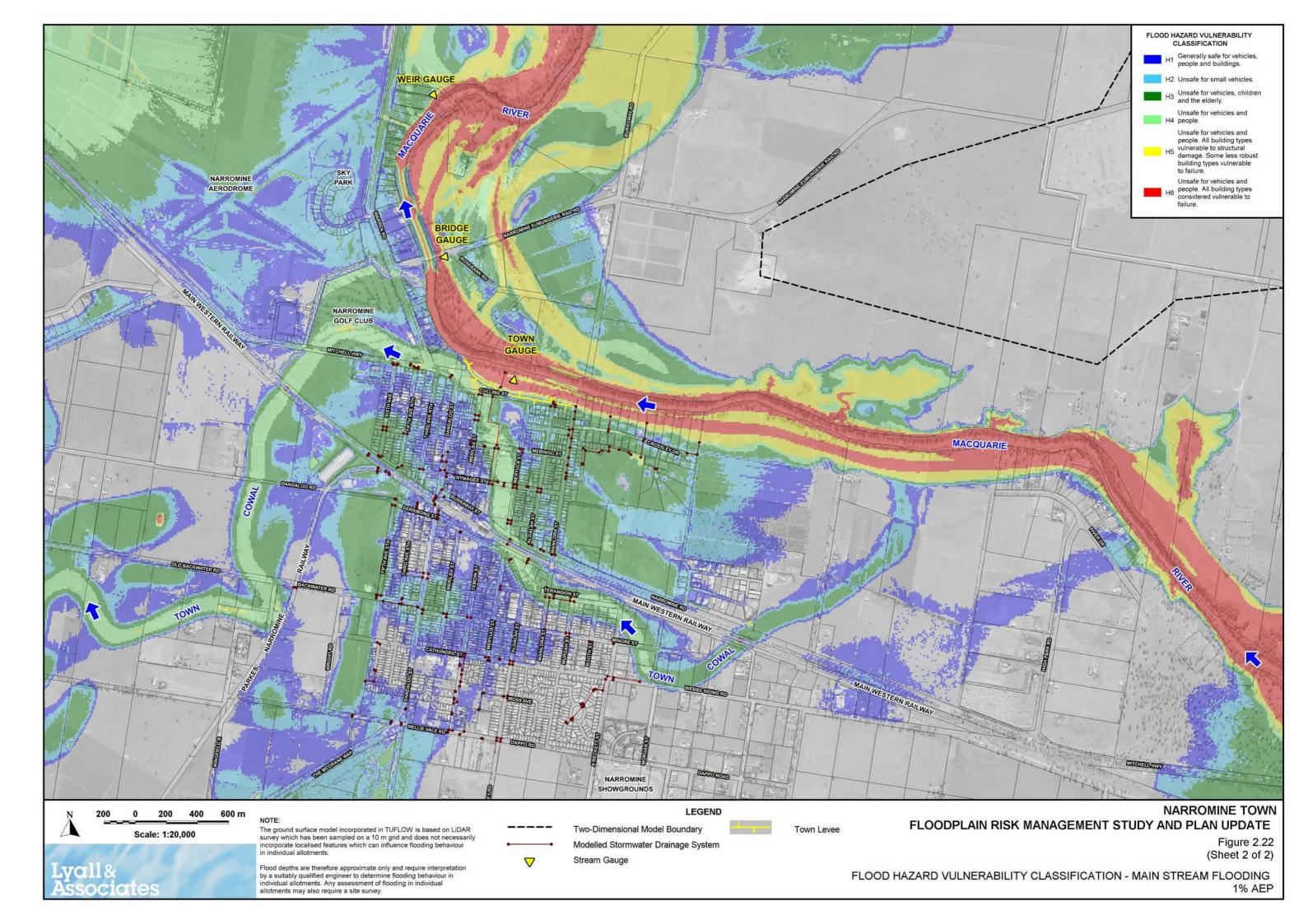


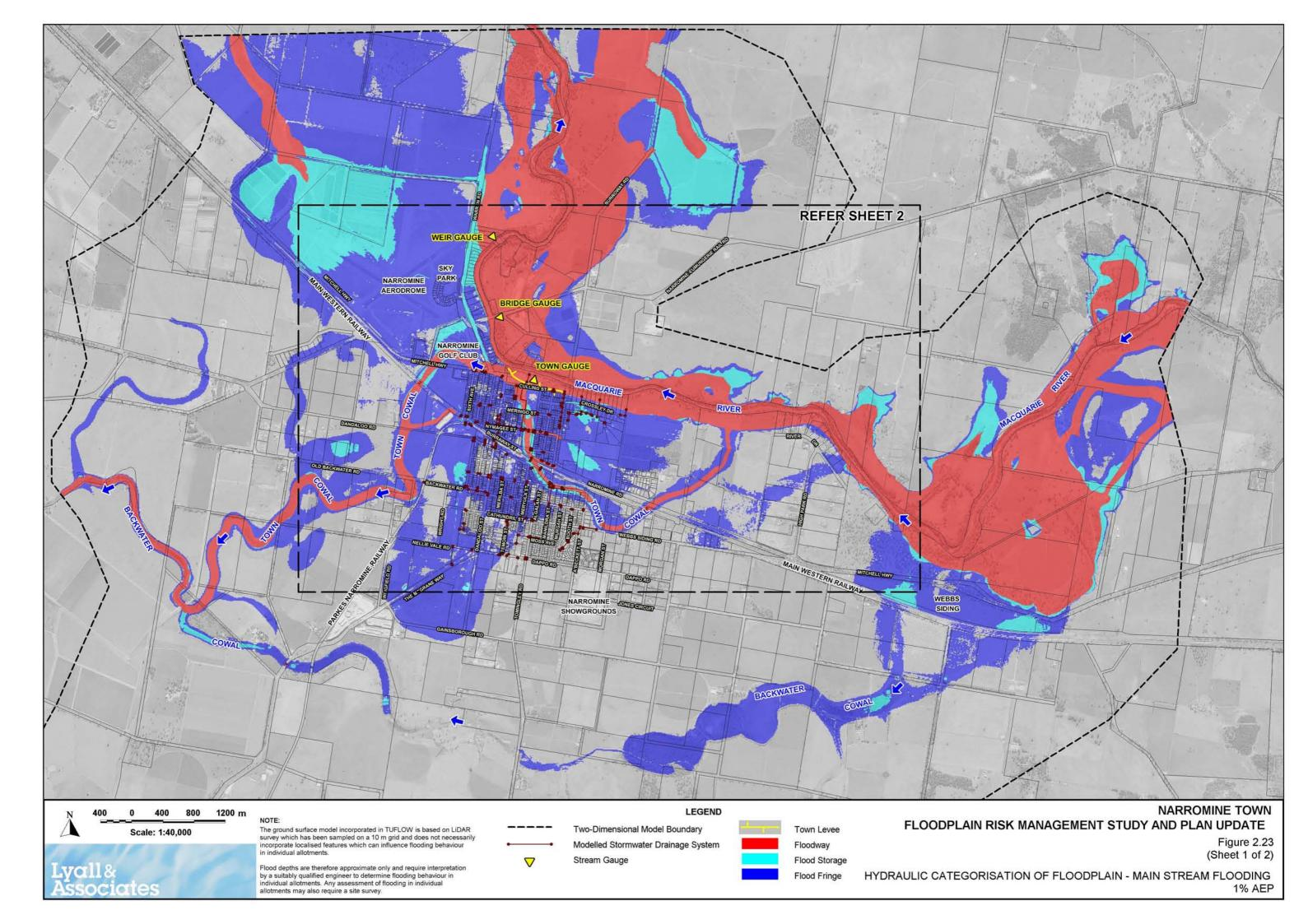


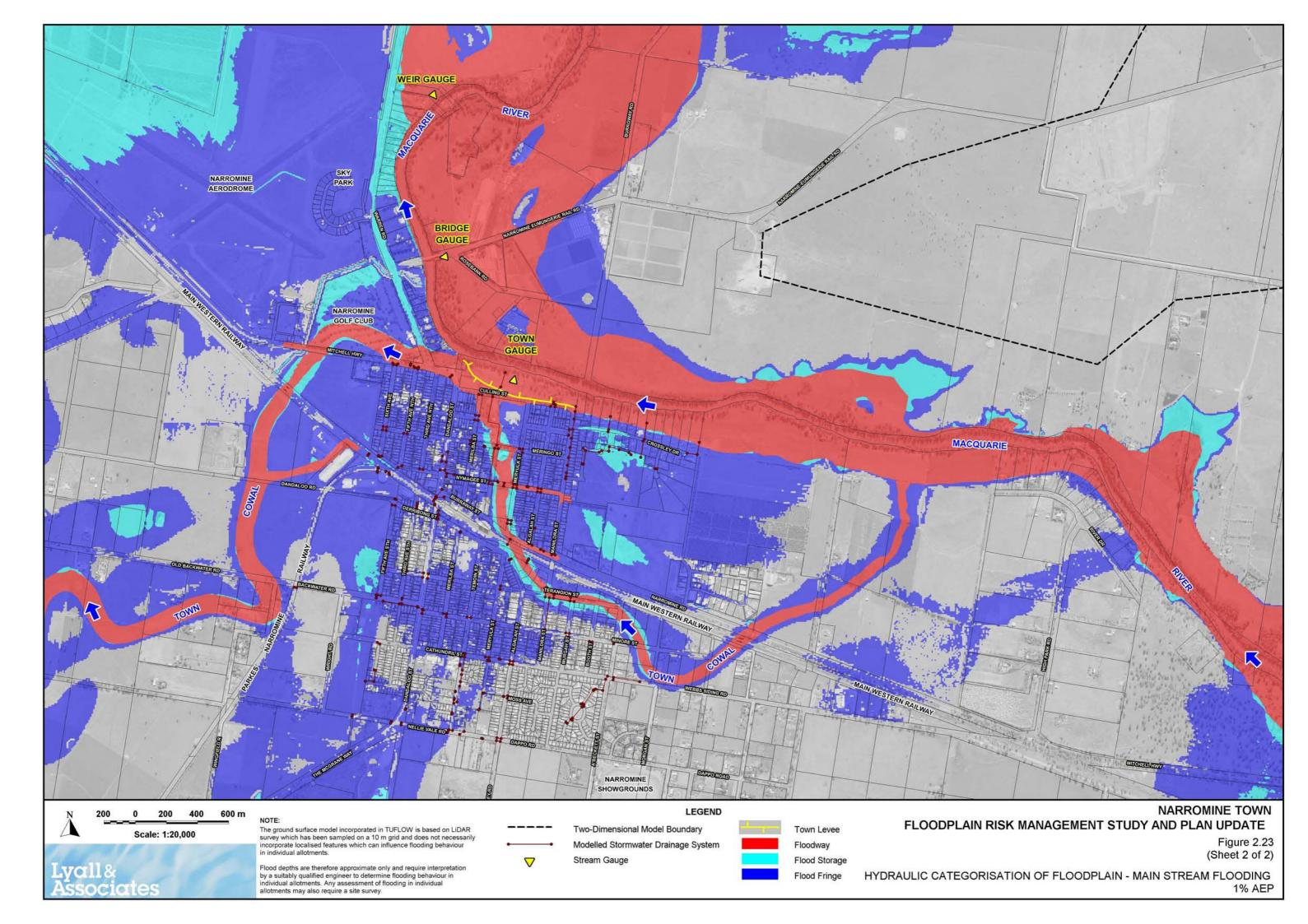


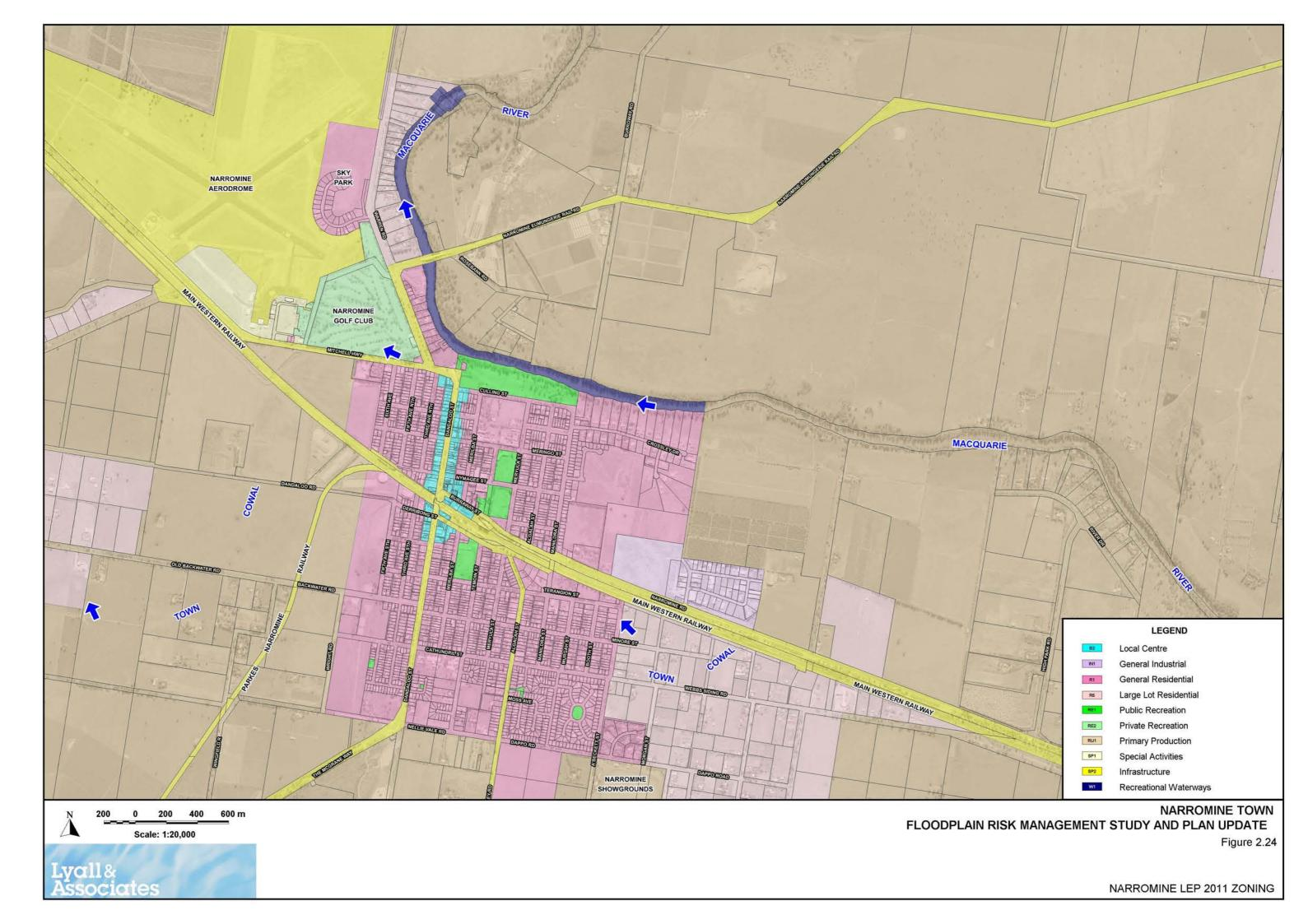


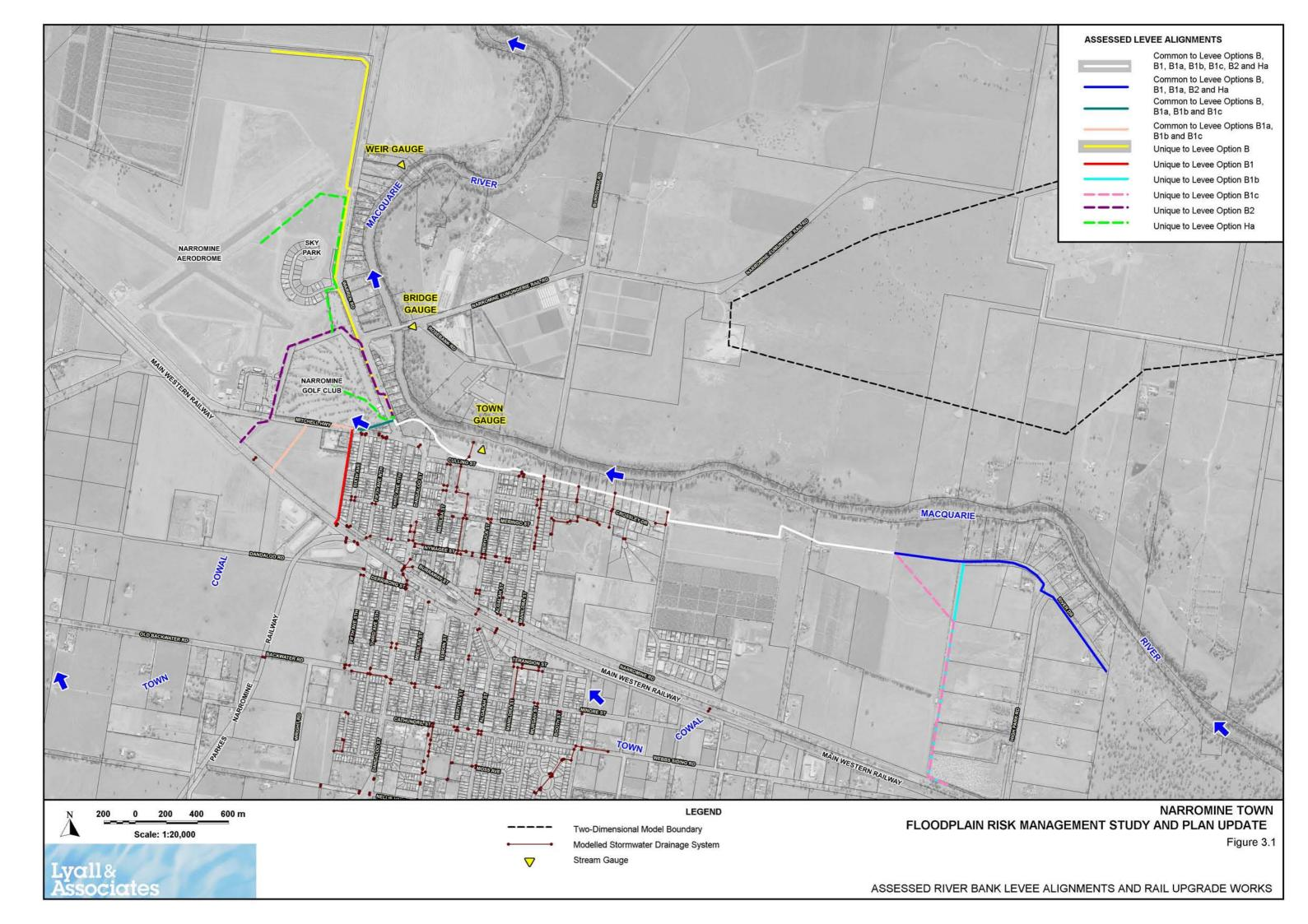


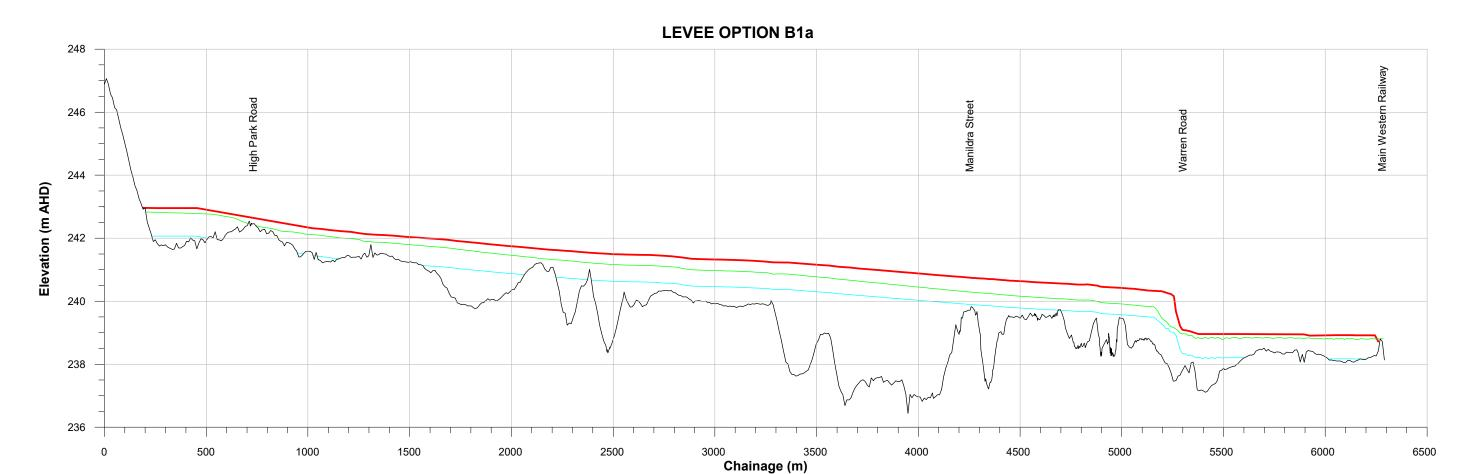


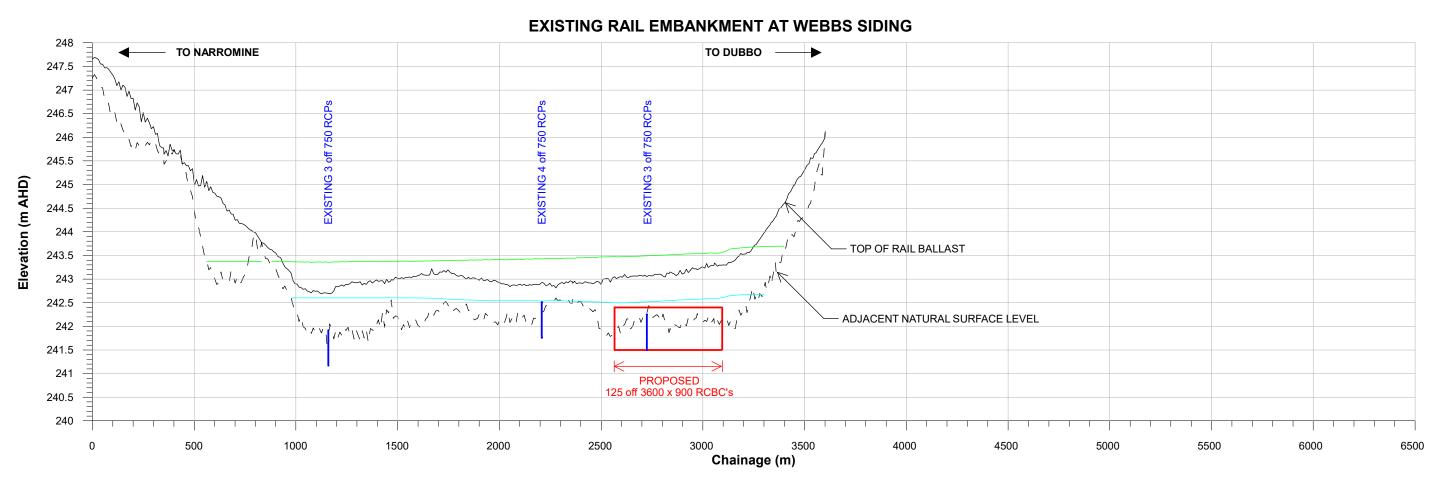












LEGEND

Crest Level

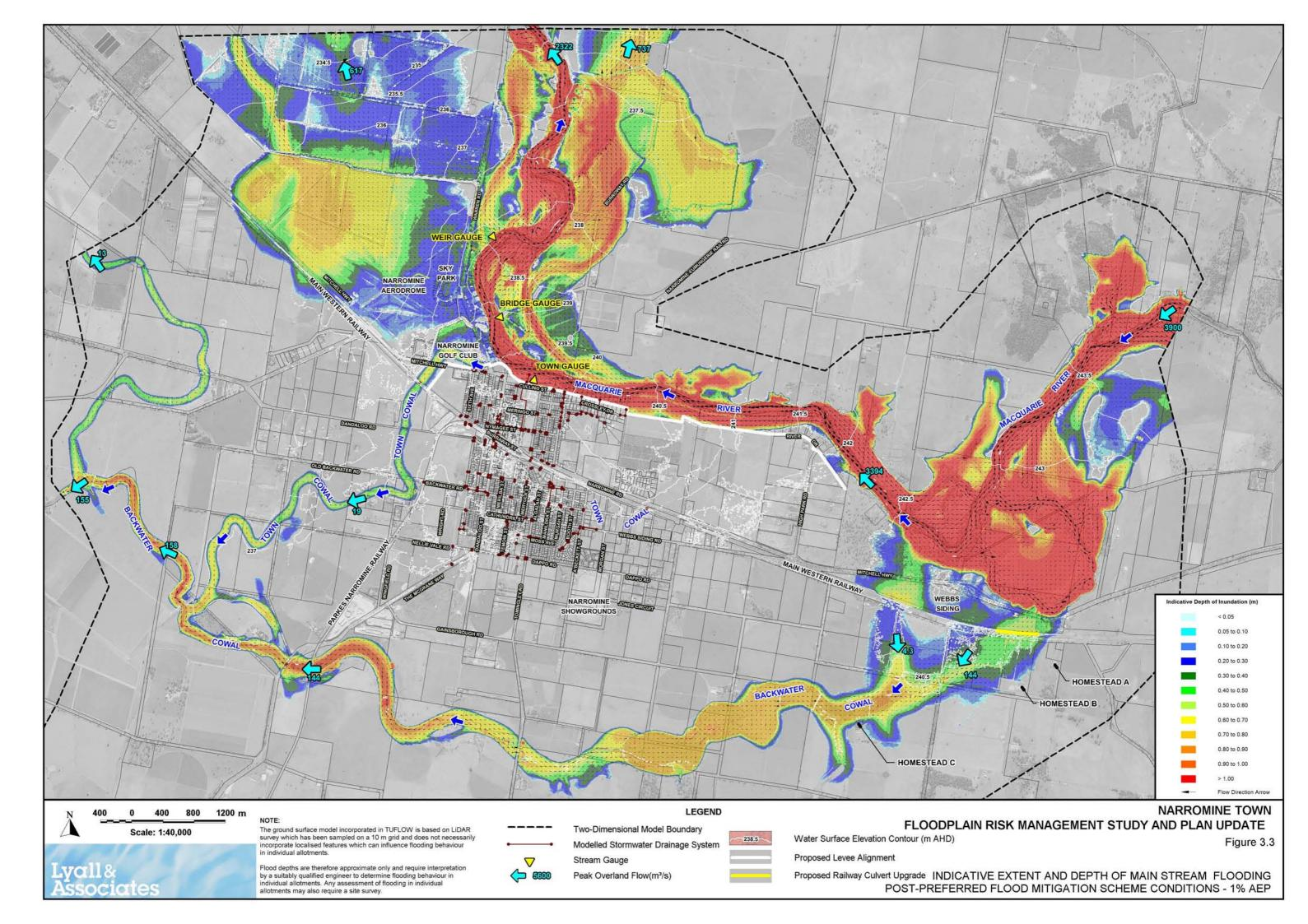
0.5% AEP Peak Flood Level

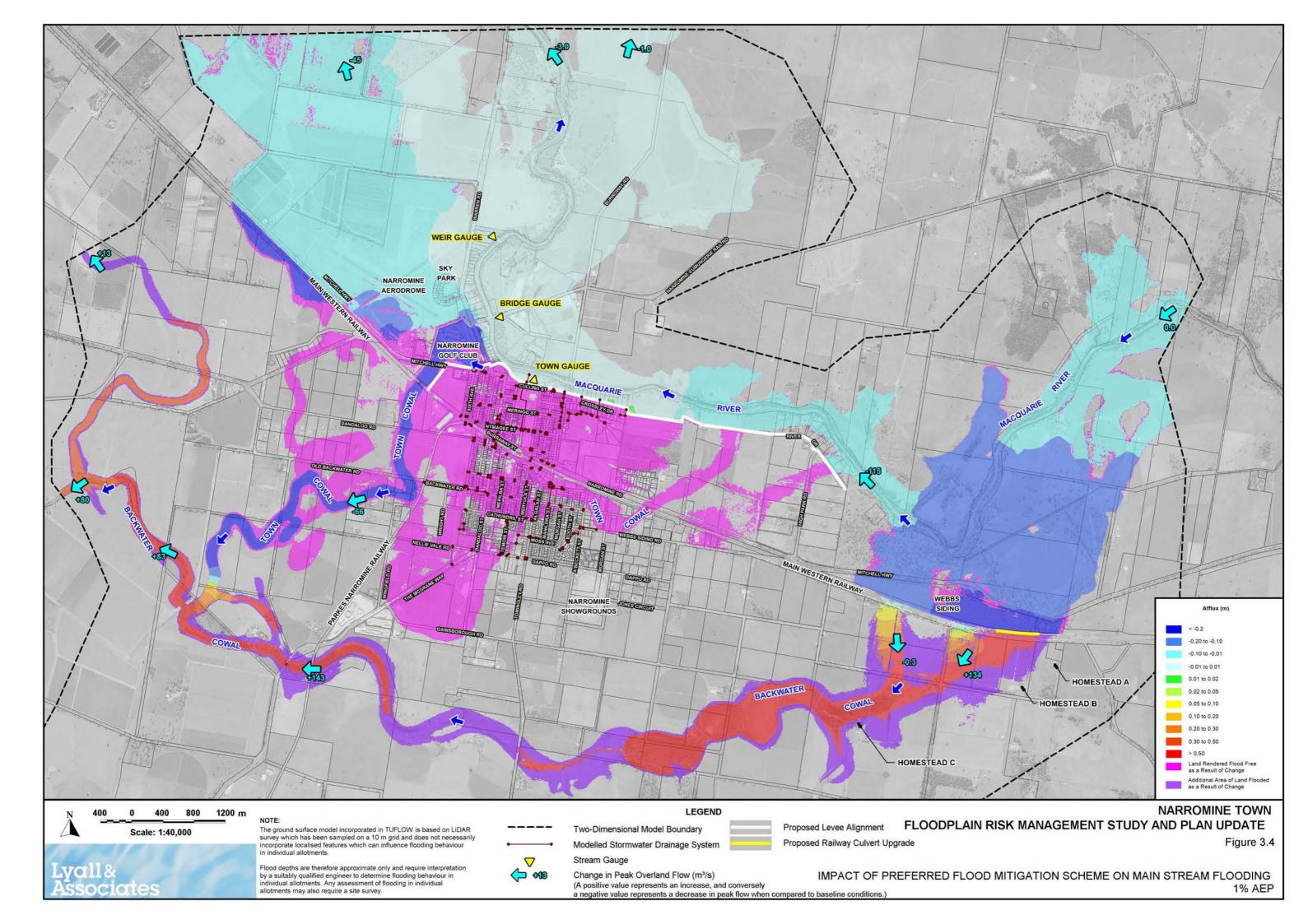
1% AEP Peak Flood Level
Existing Natural Surface Level

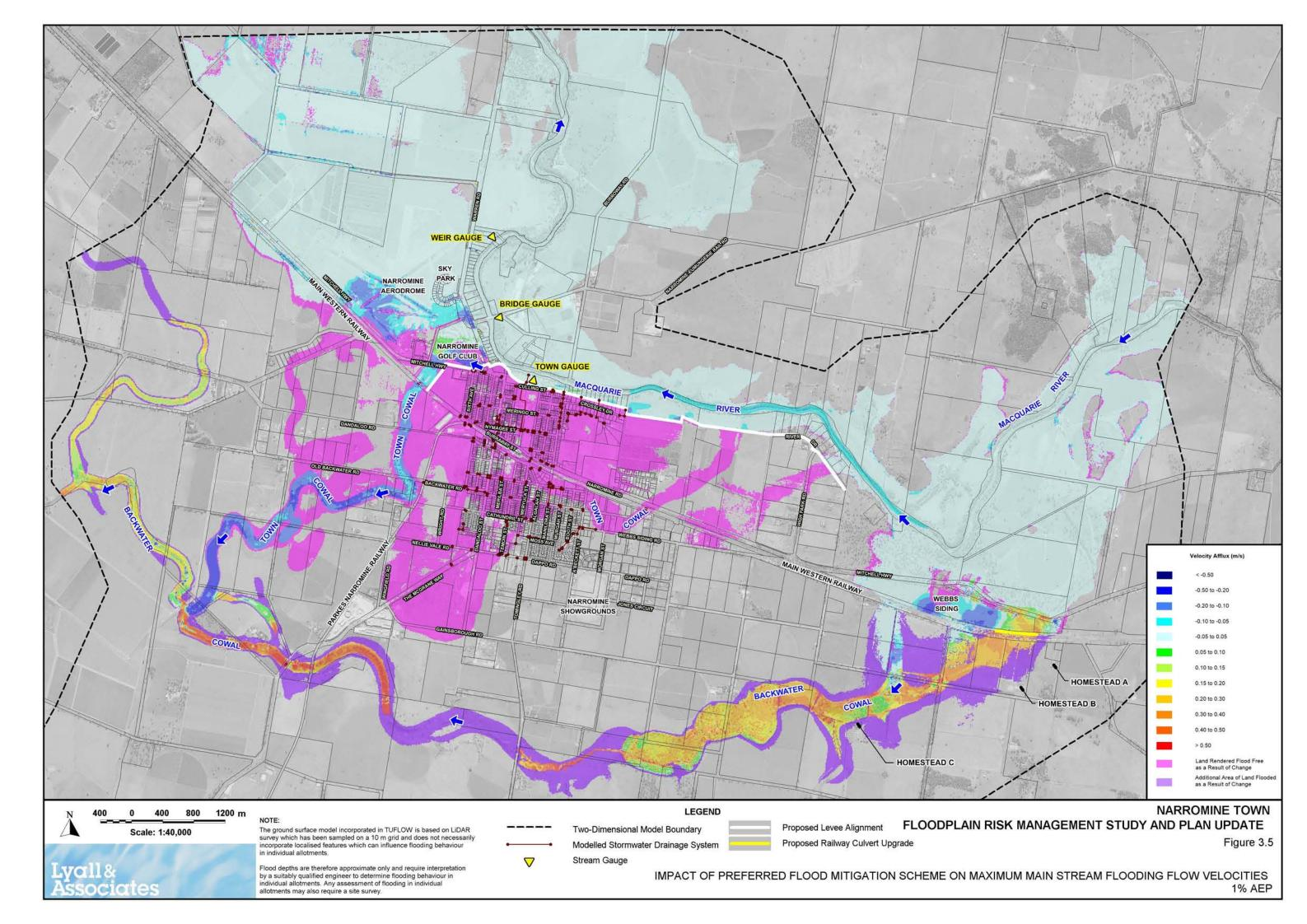


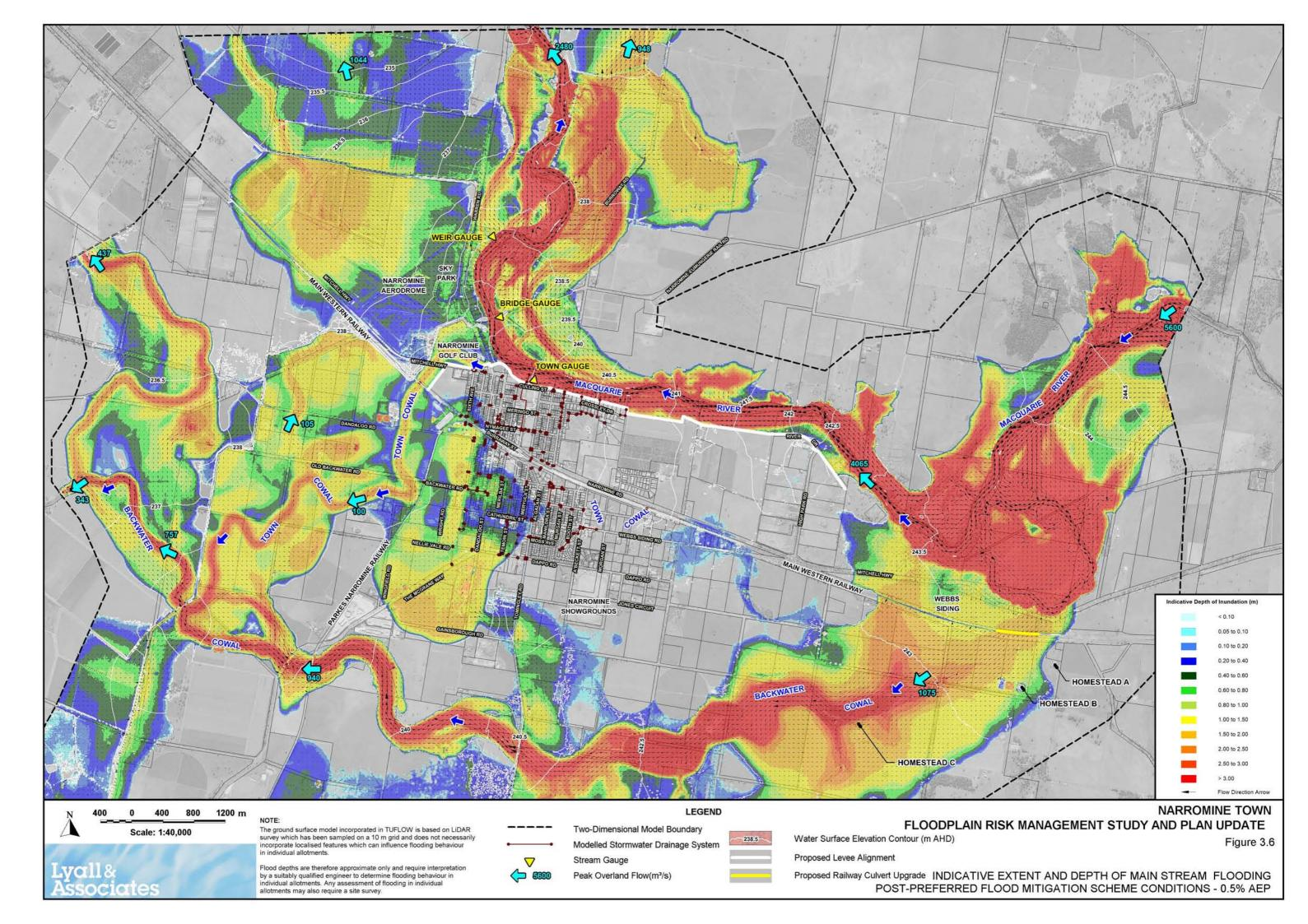
NARROMINE TOWN FLOODPLAIN RISK MANAGEMENT STUDY AND PLAN UPDATE

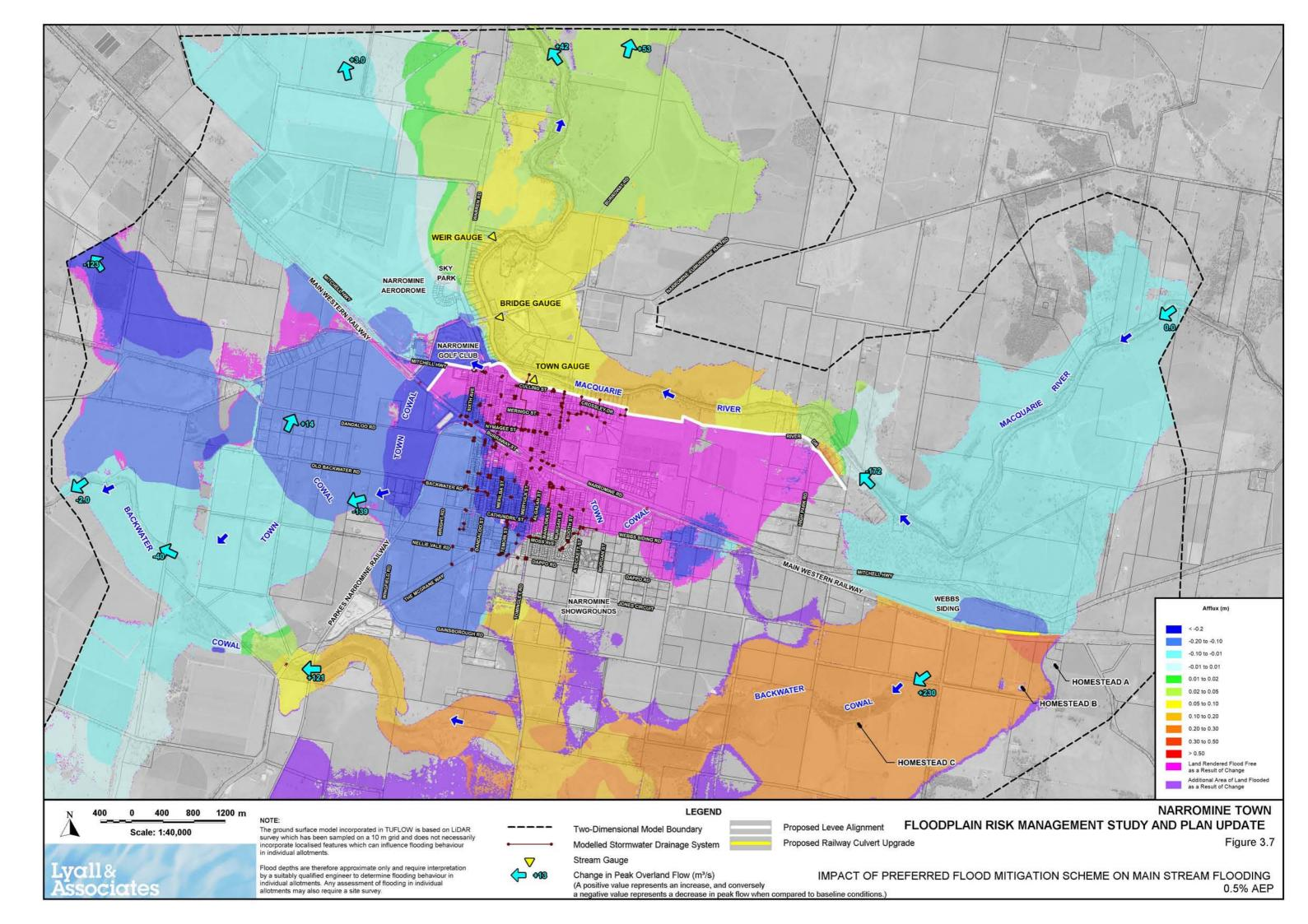
Figure 3.2

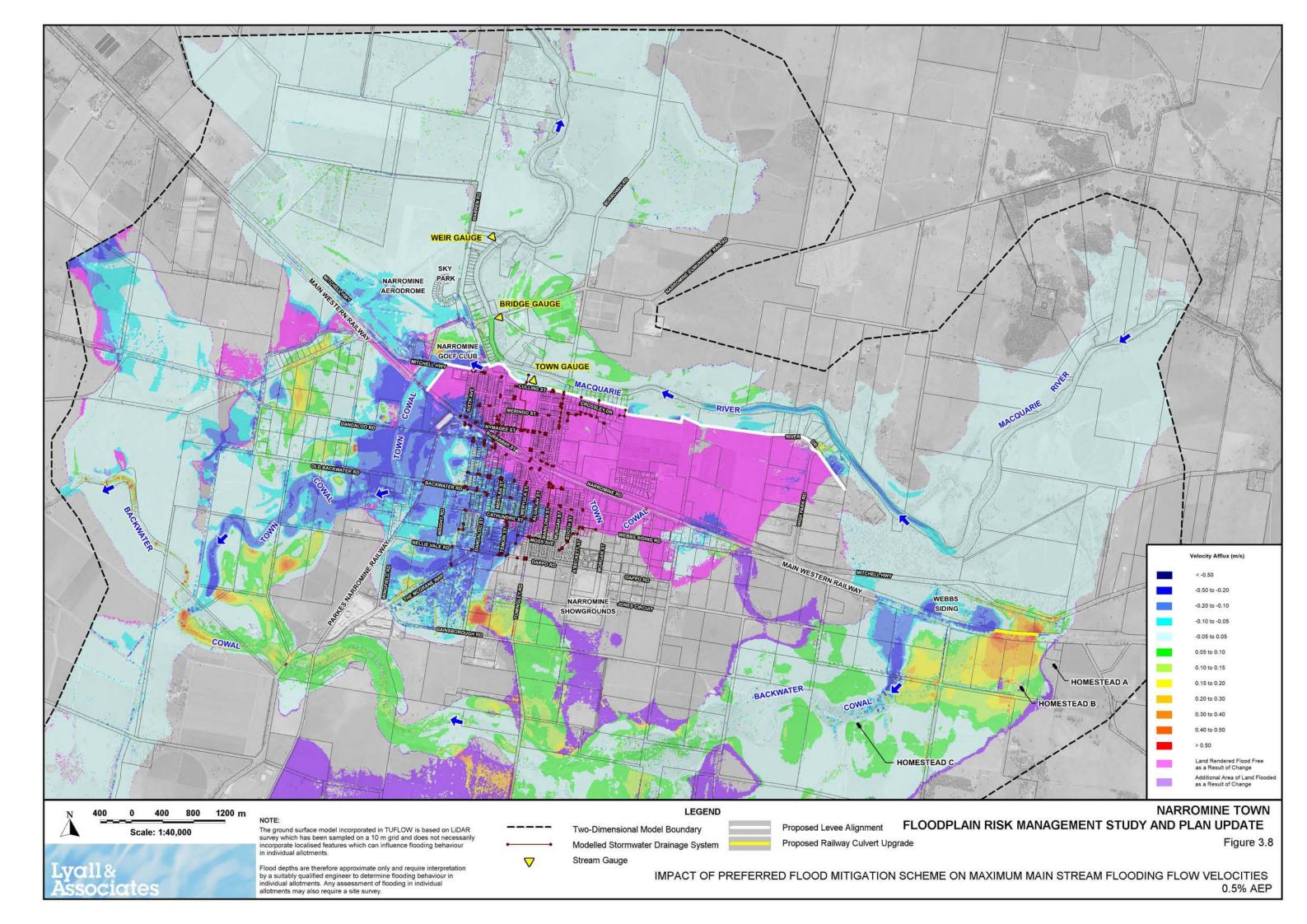


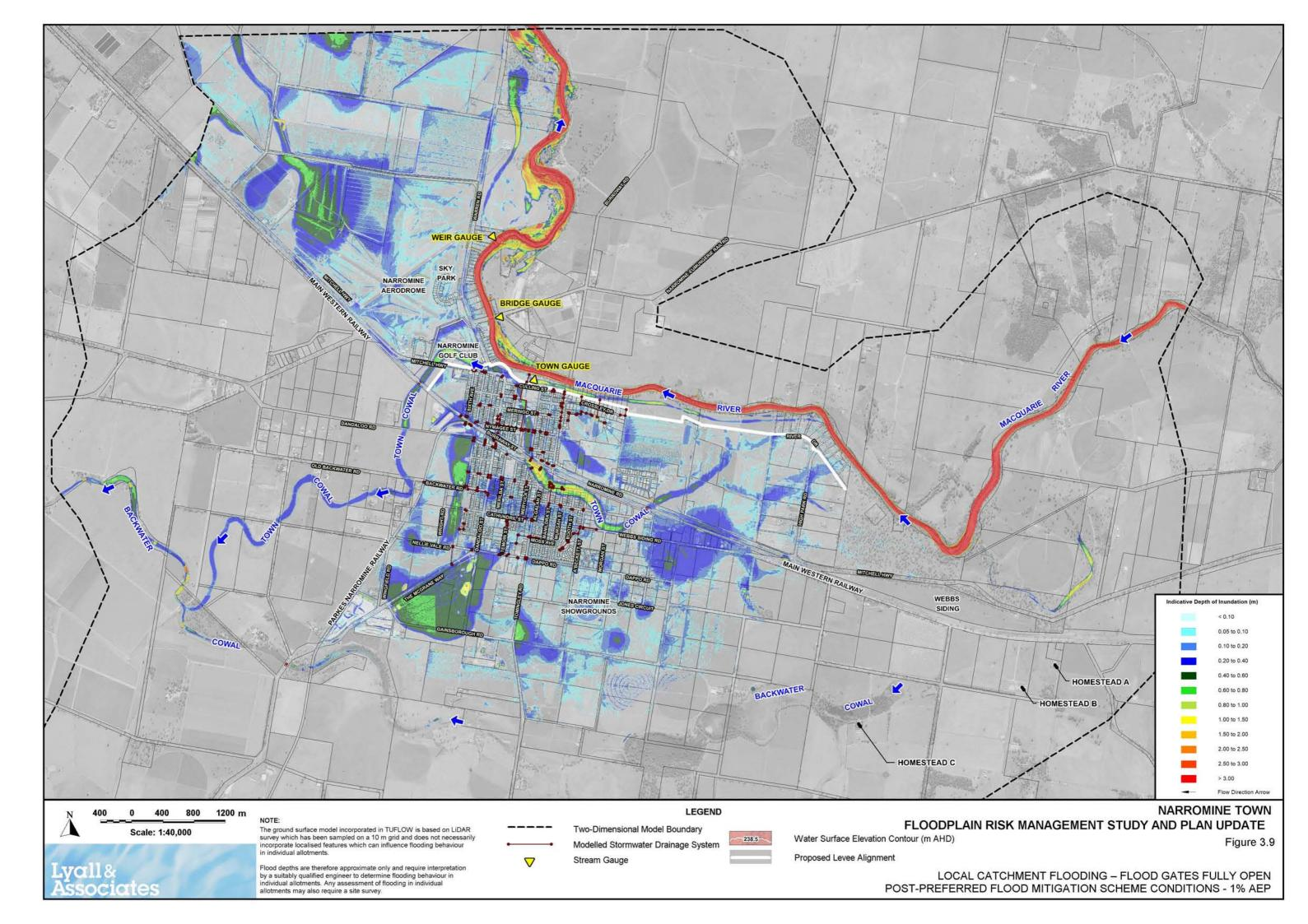


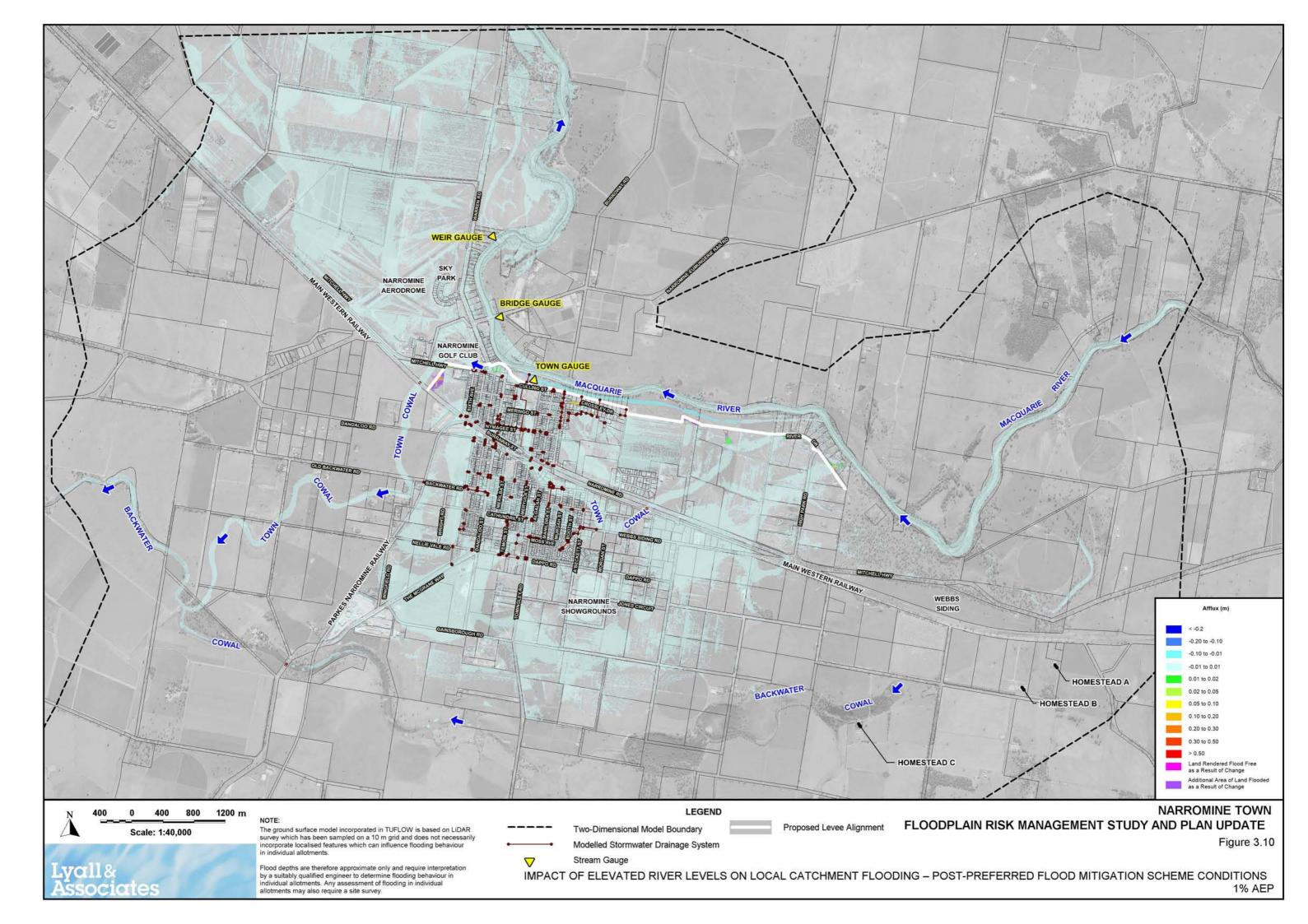


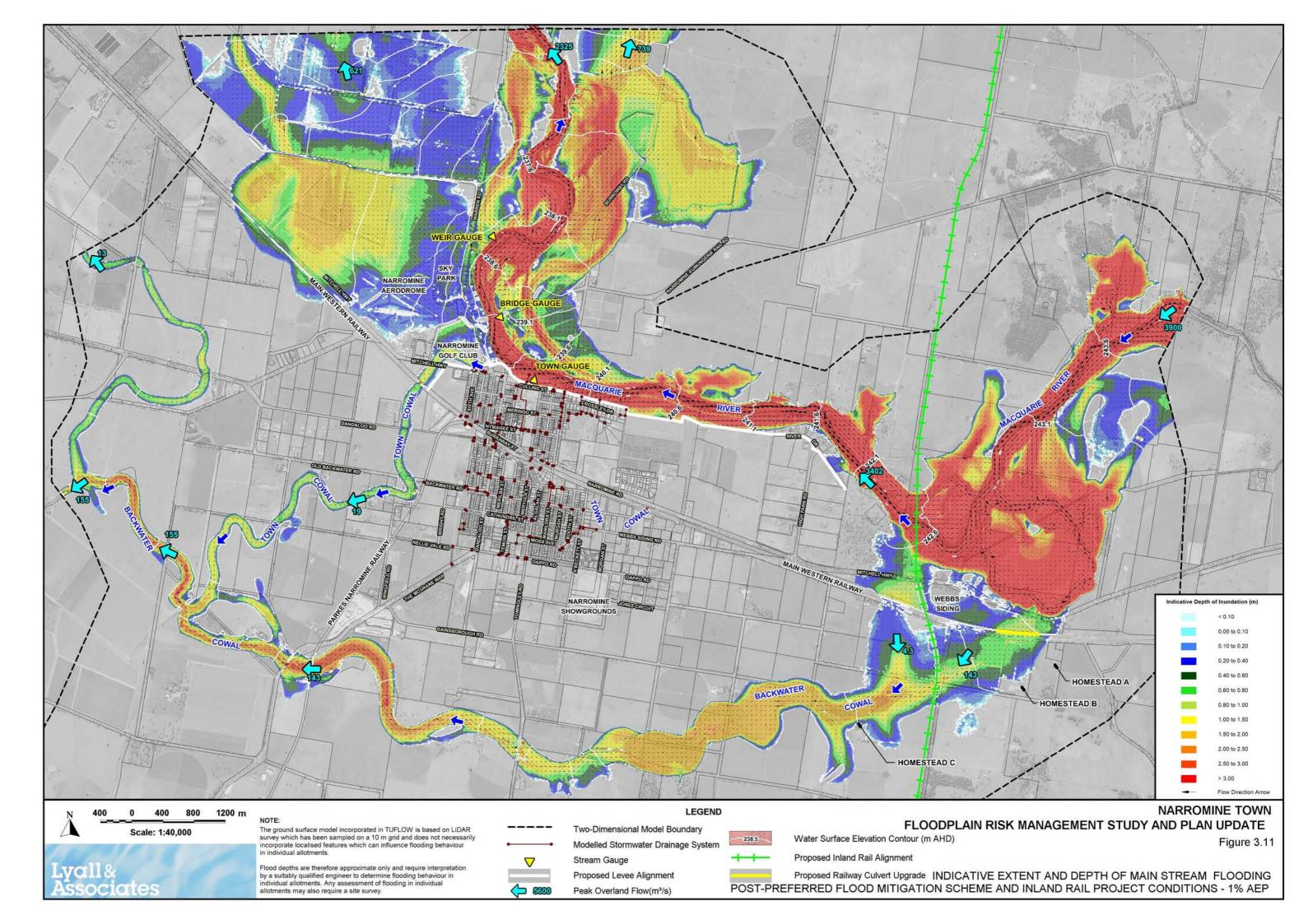


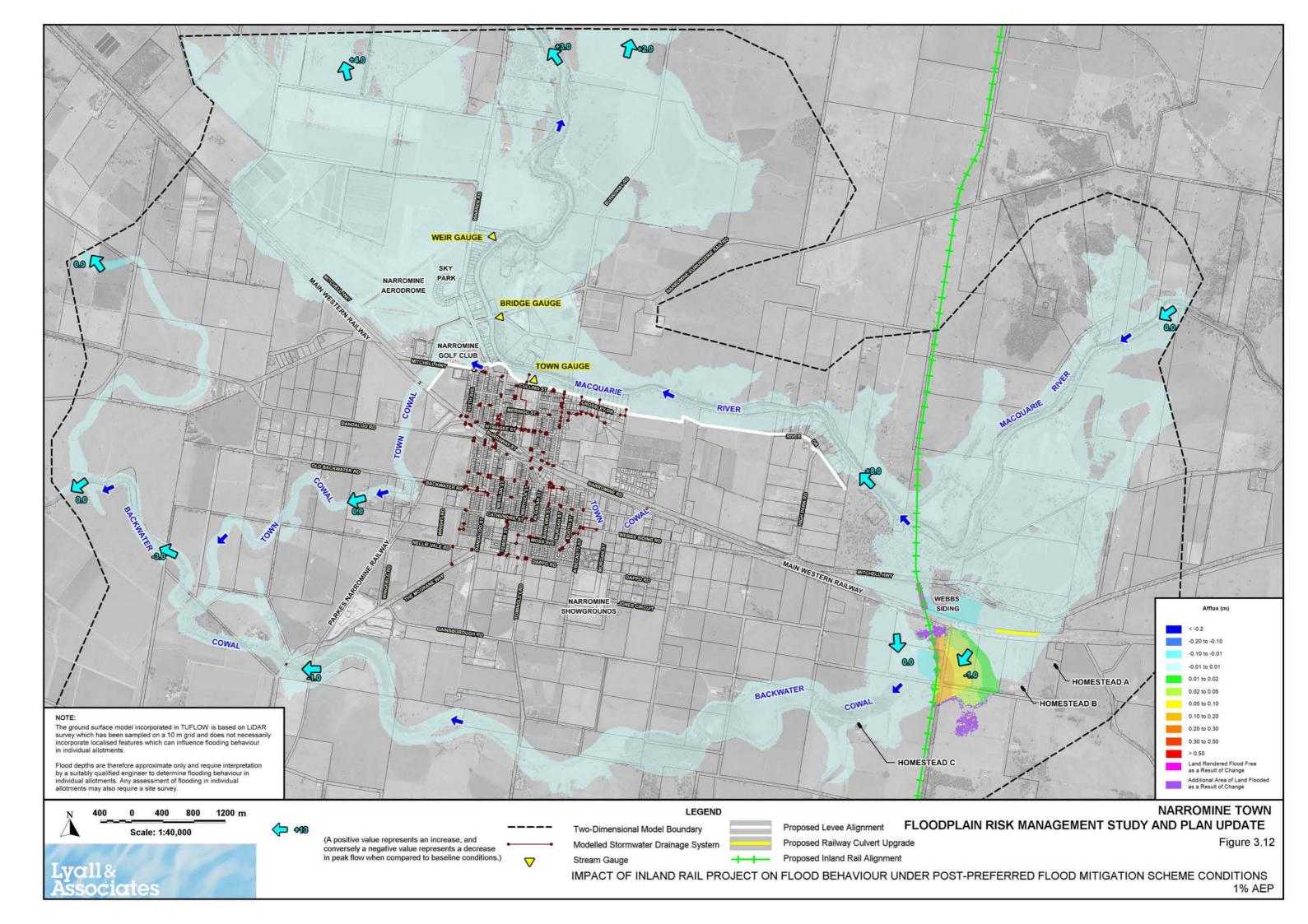


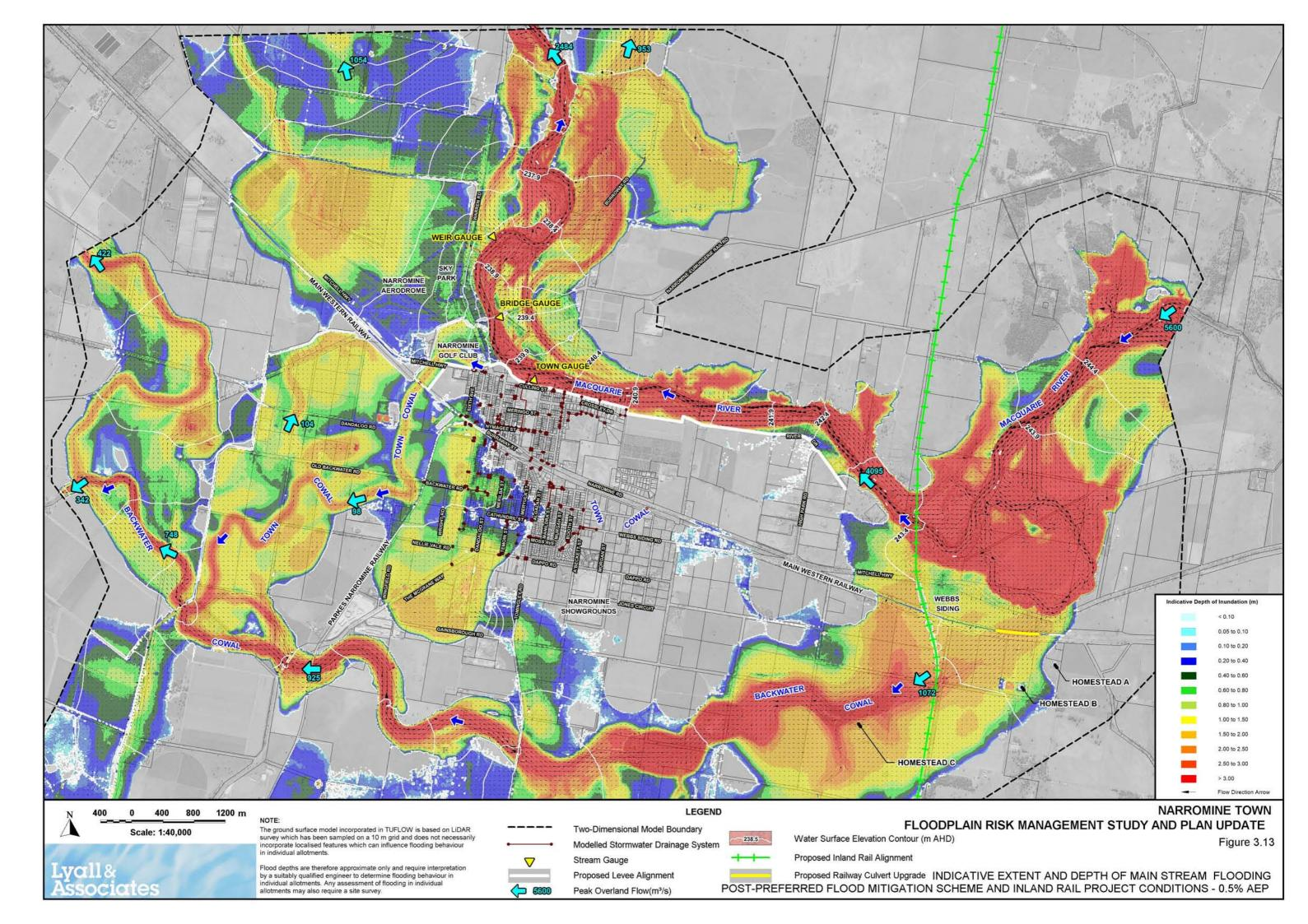


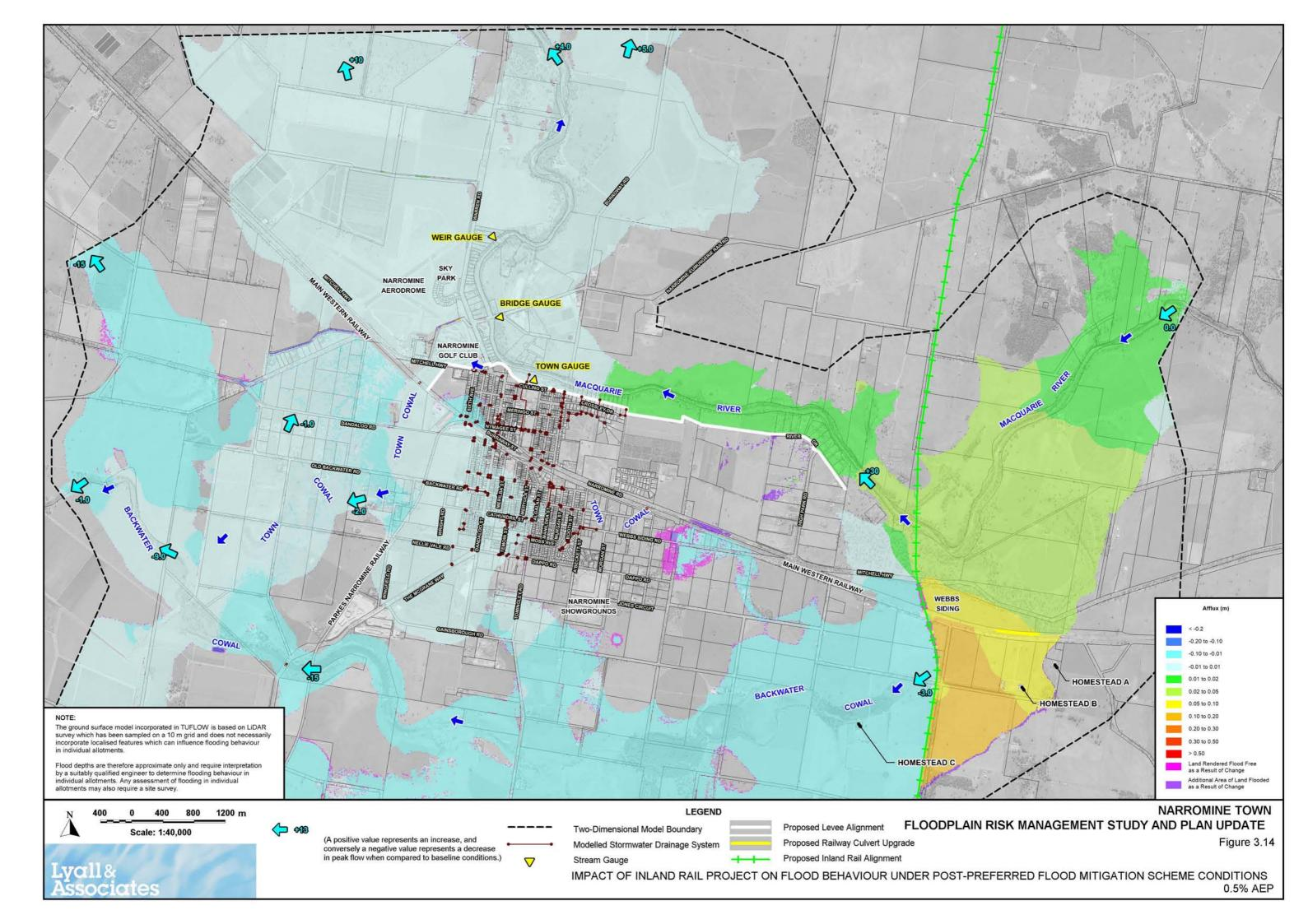


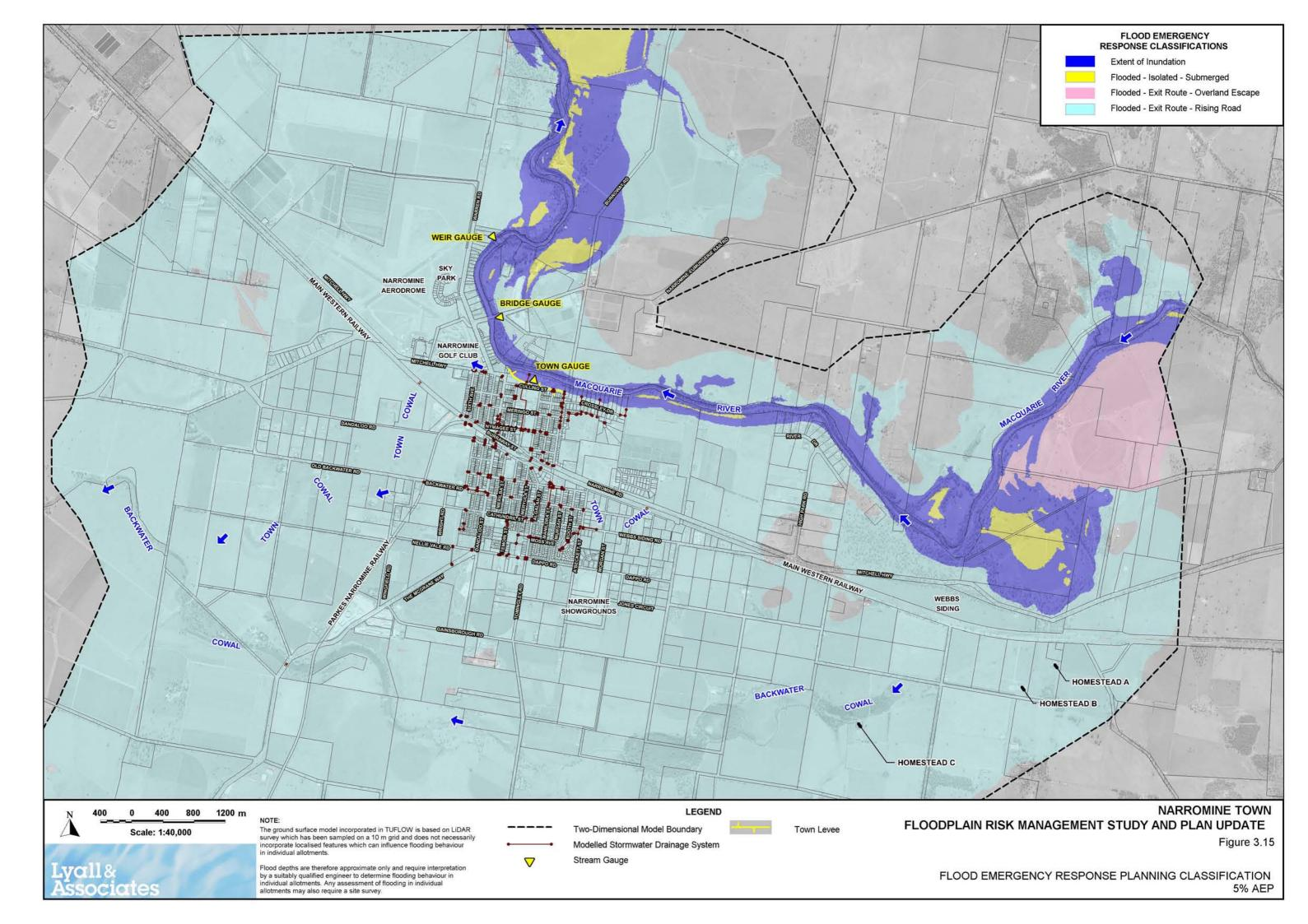


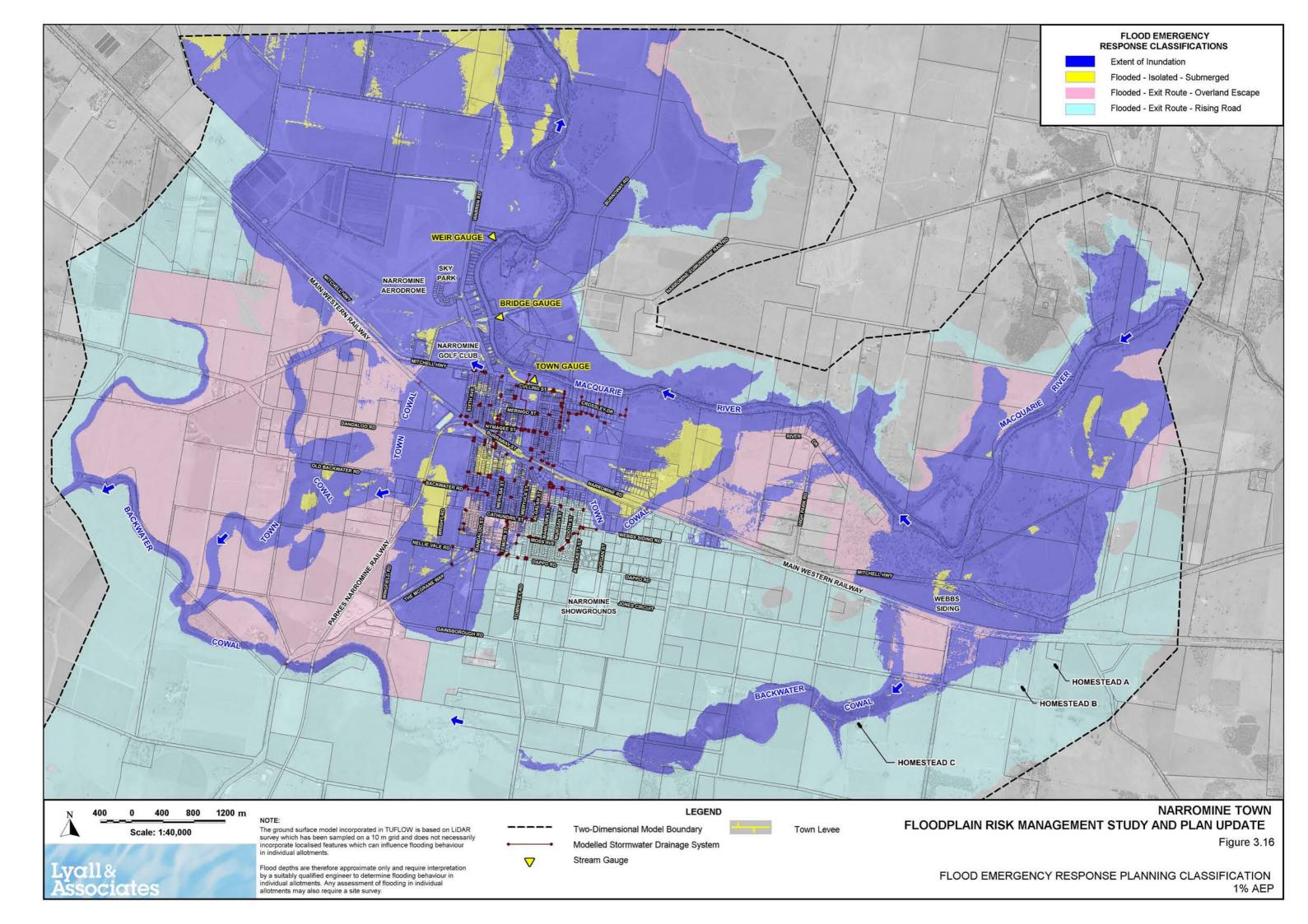


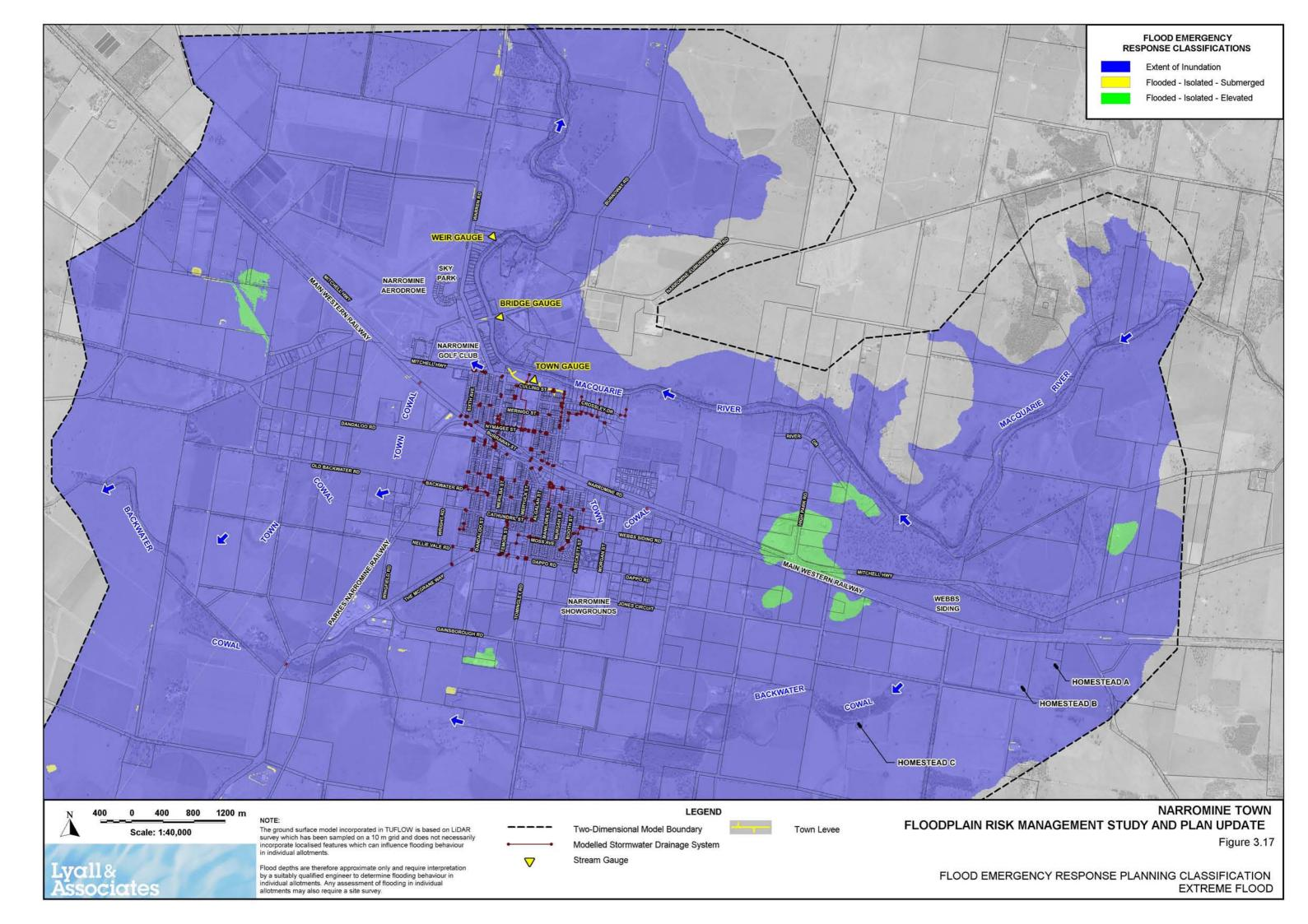












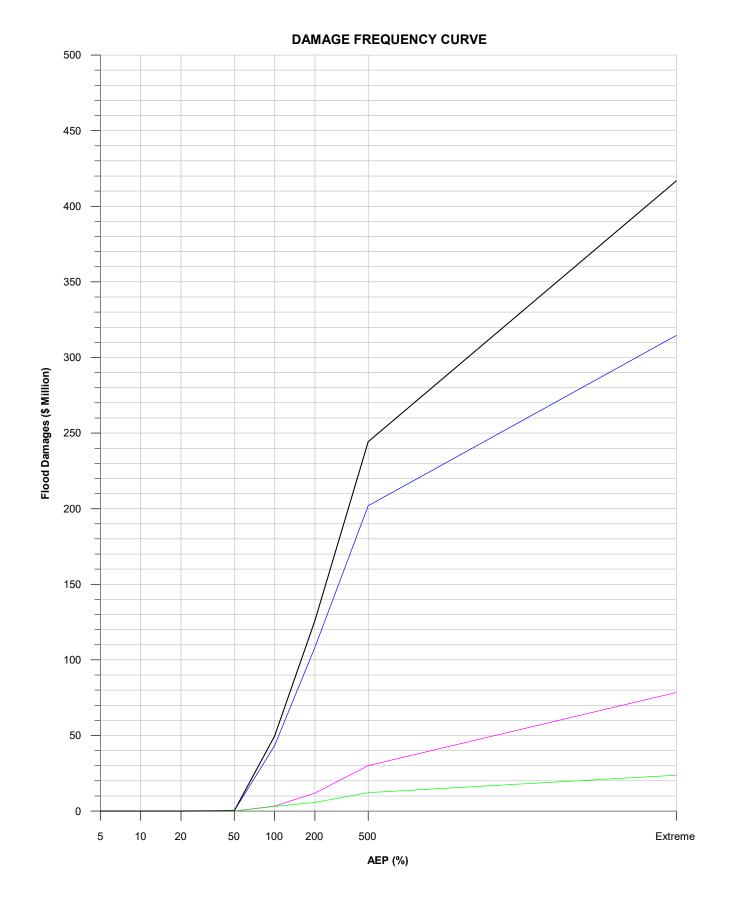
APPENDIX B

FLOOD DAMAGES

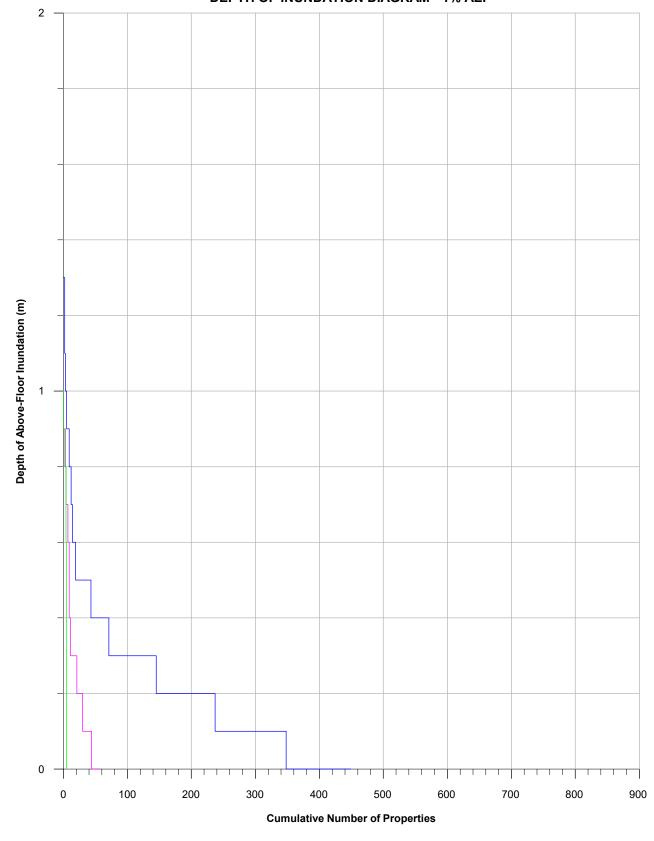
LIST OF FIGURES (APPENDIX B)

- B8.1 Damage Frequency Curves and Cumulative Flooded Properties versus Depth of Inundation Diagram 1% AEP Nominal Flood Levels
- B8.2 Damage Frequency Curves and Cumulative Flooded Properties versus Depth of Inundation Diagram 1% AEP Nominal Flood Levels with Freeboard


NTFRMSPU_V2_Figures_[Rev 1.6].docx







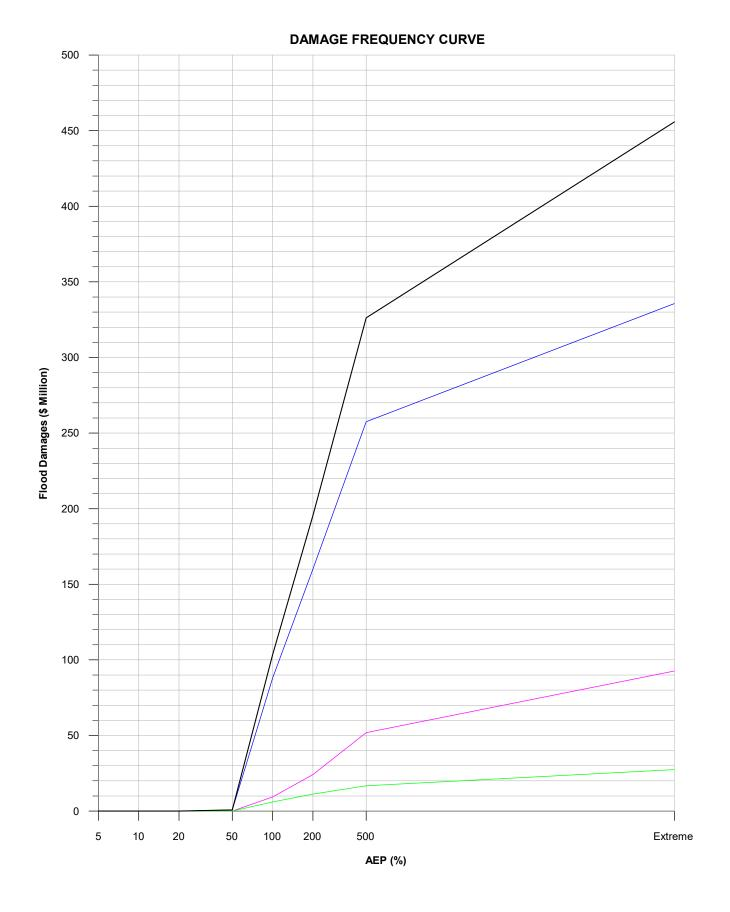




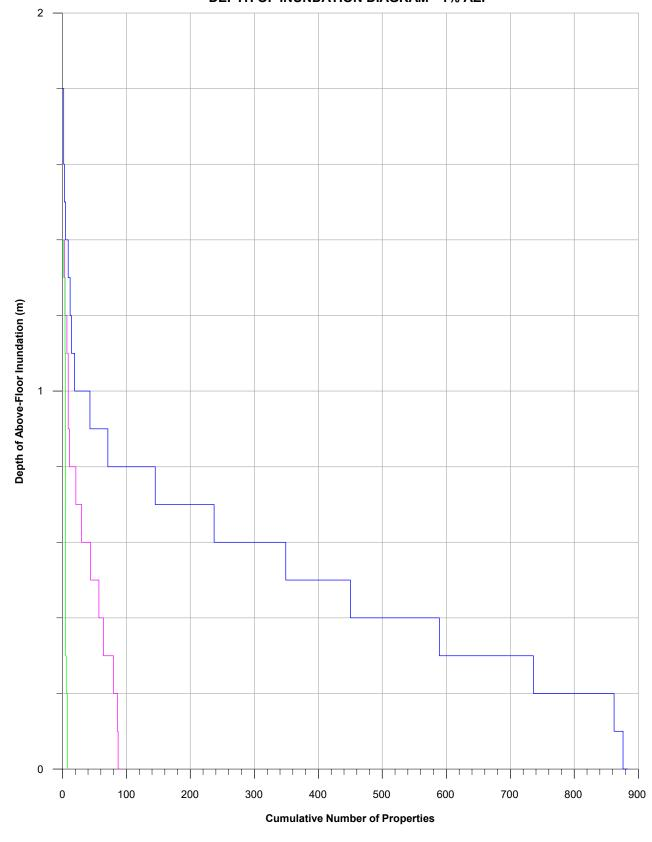
NARROMINE TOWN FLOODPLAIN RISK MANAGEMENT STUDY AND PLAN UPDATE

Figure B8.1


DAMAGE - FREQUENCY CURVES AND CUMULATIVE FLOODED PROPERTIES VERSUS DEPTH OF INUNDATION DIAGRAM 1% AEP NOMINAL FLOOD LEVELS











NARROMINE TOWN FLOODPLAIN RISK MANAGEMENT STUDY AND PLAN UPDATE

Figure B8.2

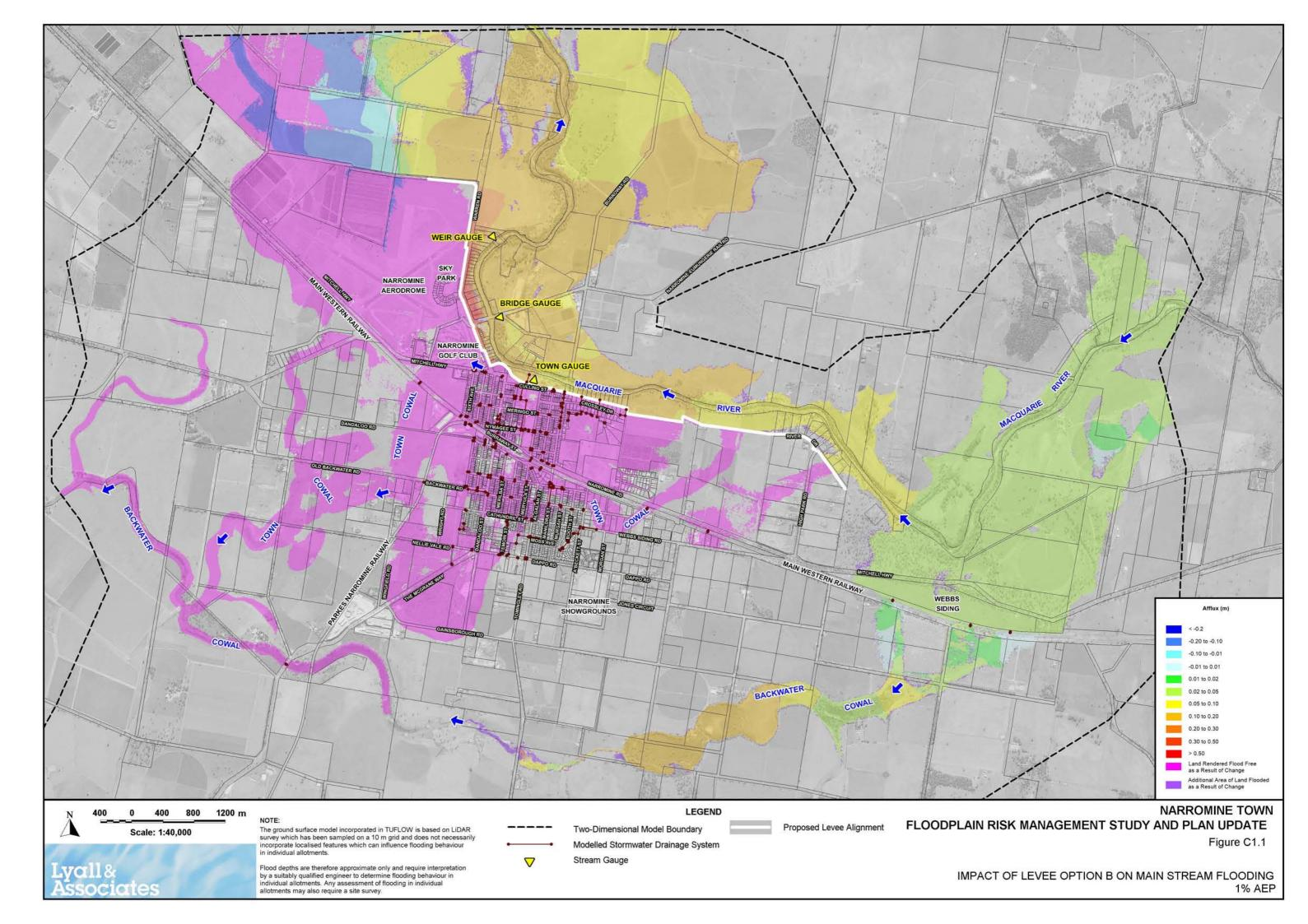
DAMAGE - FREQUENCY CURVES AND CUMULATIVE FLOODED PROPERTIES VERSUS DEPTH OF INUNDATION DIAGRAM 1% AEP NOMINAL FLOOD LEVELS WITH FREEBOARD

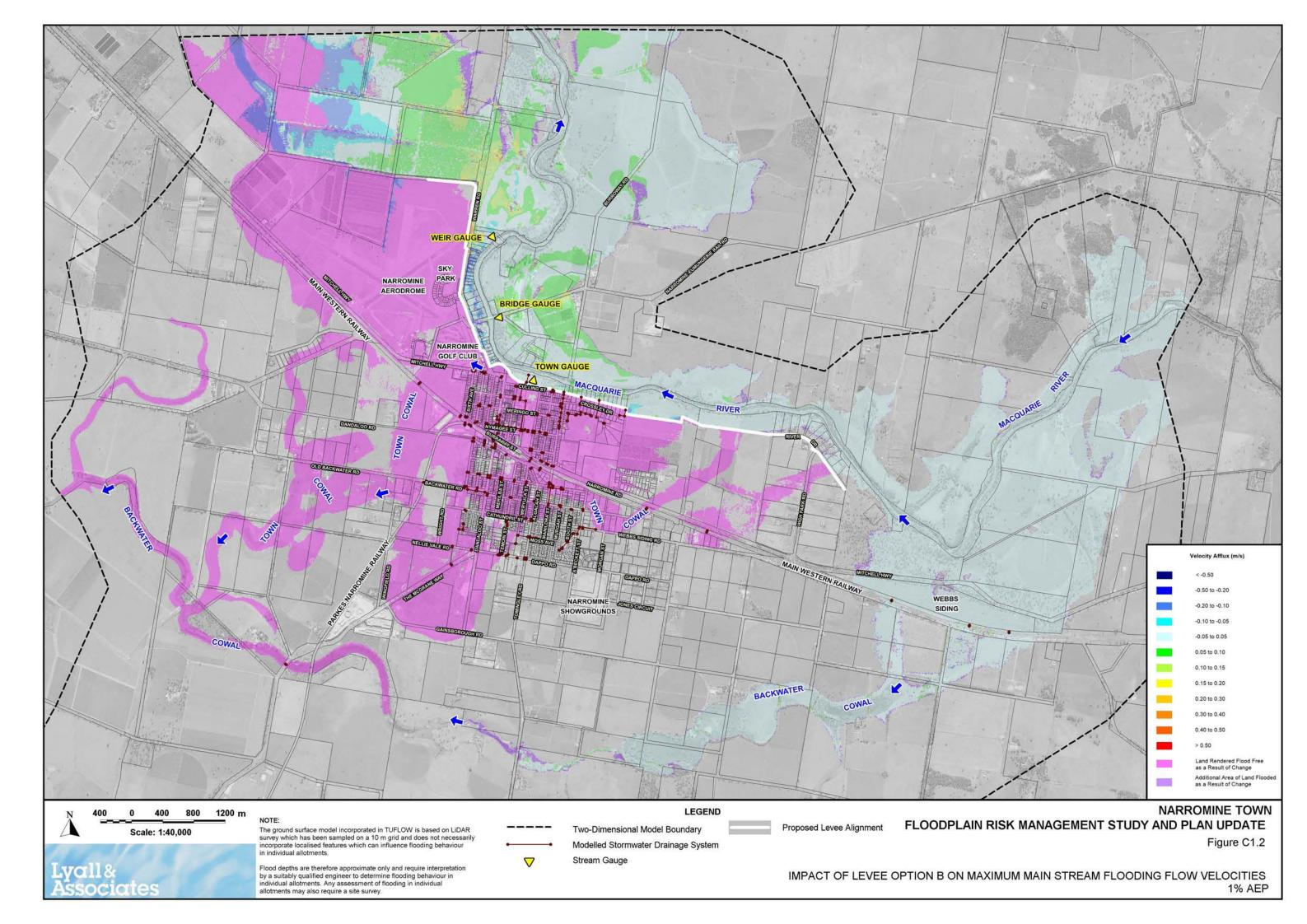
APPENDIX C

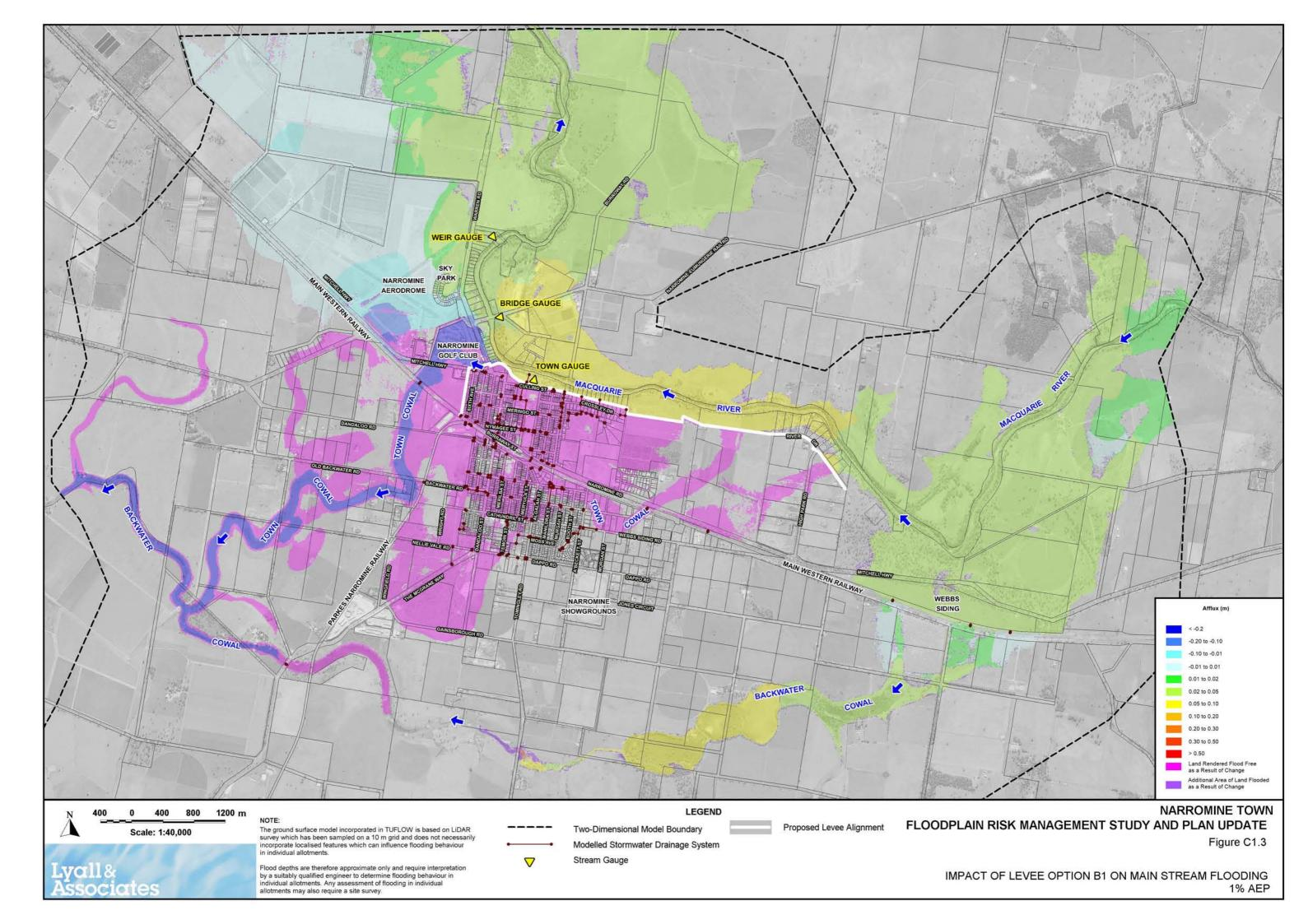
IMPACT OF ASSESSED RIVER BANK LEVEE OPTIONS ON FLOOD BEHAVIOUR

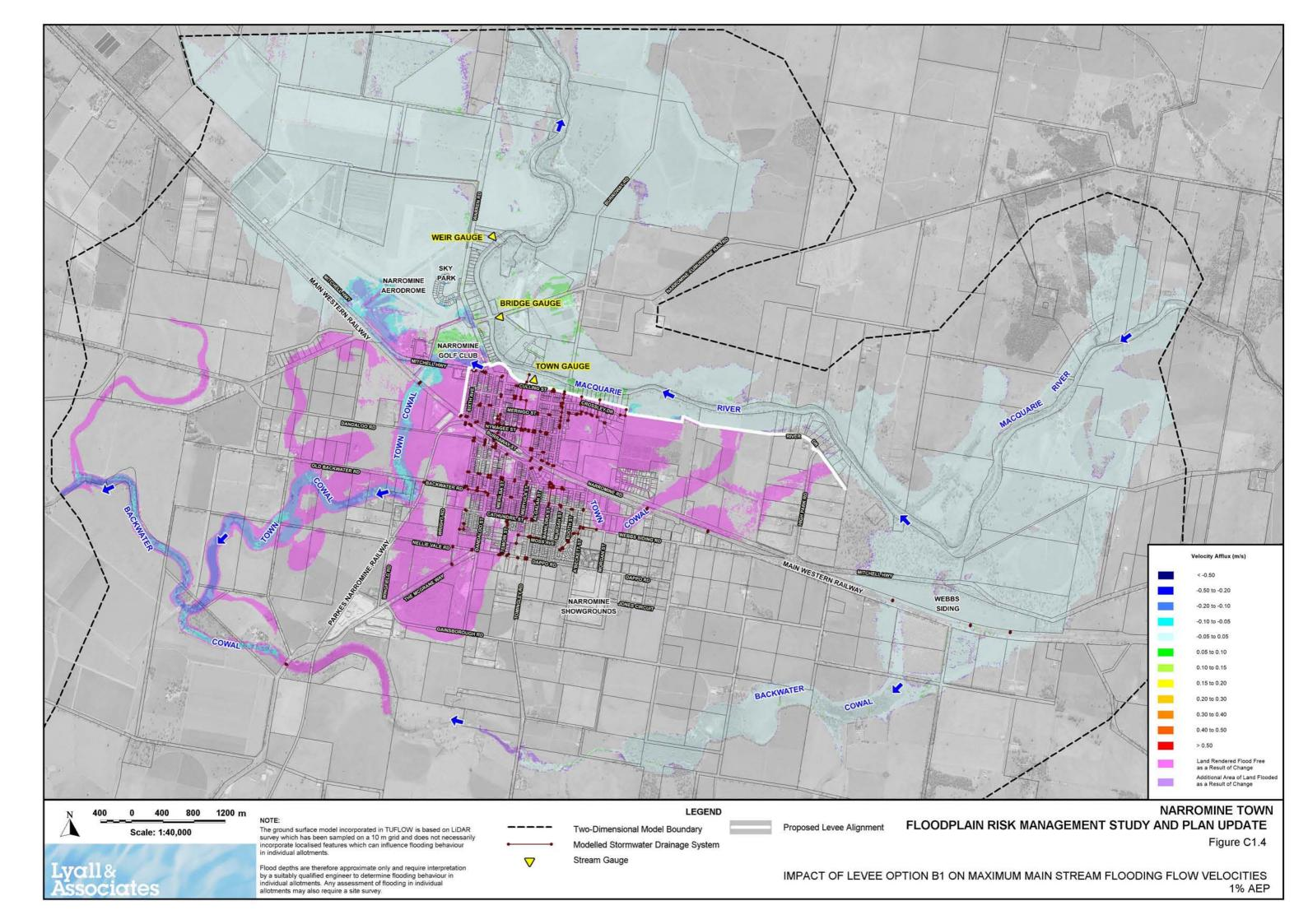
LIST OF FIGURES (APPENDIX C)

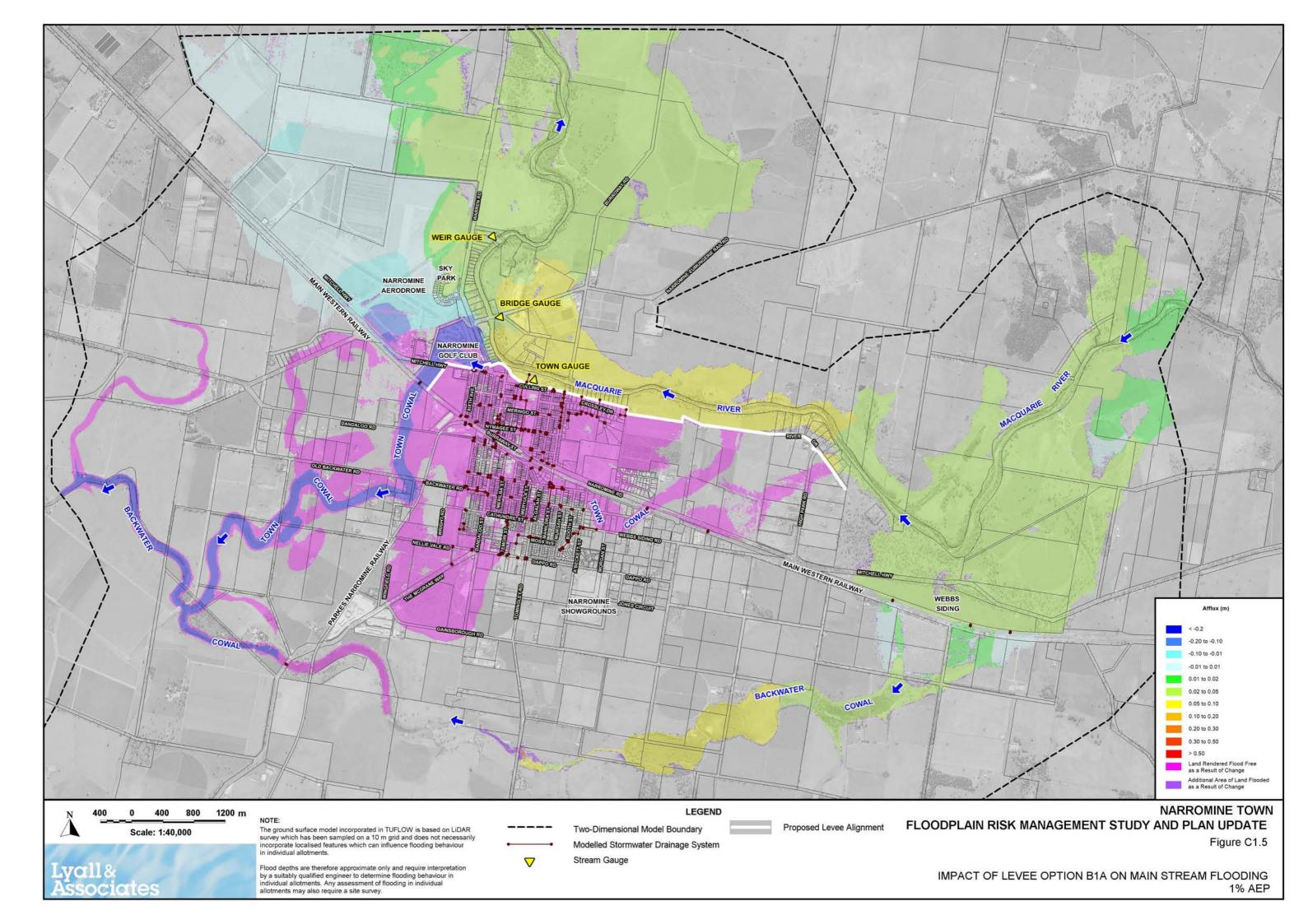
- C1.1 Impact of Levee Option B on Main Stream Flooding 1% AEP
- C1.2 Impact of Levee Option B on Maximum Main Stream Flooding Flow Velocities 1% AEP
- C1.3 Impact of Levee Option B1 on Main Stream Flooding 1% AEP
- C1.4 Impact of Levee Option B1 on Maximum Main Stream Flooding Flow Velocities 1% AEP
- C1.5 Impact of Levee Option B1a on Main Stream Flooding 1% AEP
- C1.6 Impact of Levee Option B1a on Maximum Main Stream Flooding Flow Velocities 1% AEP
- C1.7 Impact of Levee Option B2 on Main Stream Flooding 1% AEP
- C1.8 Impact of Levee Option B2 on Maximum Main Stream Flooding Flow Velocities 1% AEP
- C1.9 Impact of Levee Option Ha on Main Stream Flooding 1% AEP
- C1.10 Impact of Levee Option Ha on Maximum Main Stream Flooding Flow Velocities 1% AEP
- C1.11 Impact of Levee Option B with Railway Culvert Upgrade on Main Stream Flooding 1% AEP
- C1.12 Impact of Levee Option B with Railway Culvert Upgrade on Maximum Main Stream Flooding Flow Velocities 1% AEP
- C1.13 Impact of Levee Option B1 with Railway Culvert Upgrade on Main Stream Flooding 1% AEP
- C1.14 Impact of Levee Option B1 with Railway Culvert Upgrade on Maximum Main Stream Flooding Flow Velocities 1% AEP
- C1.15 Impact of Levee Option B1a with Railway Culvert Upgrade on Main Stream Flooding 1% AEP
- C1.16 Impact of Levee Option B1a with Railway Culvert Upgrade on Maximum Main Stream Flooding Flow Velocities 1% AEP
- C1.17 Impact of Levee Option B2 with Railway Culvert Upgrade on Main Stream Flooding 1% AEP
- C1.18 Impact of Levee Option B2 with Railway Culvert Upgrade on Maximum Main Stream Flooding Flow Velocities 1% AEP
- C1.19 Impact of Levee Option Ha with Railway Culvert Upgrade on Main Stream Flooding 1% AEP
- C1.20 Impact of Levee Option Ha with Railway Culvert Upgrade on Maximum Main Stream Flooding Flow Velocities 1% AEP
- C1.21 Impact of Levee Option B1b with Railway Culvert Upgrade on Main Stream Flooding 1% AEP
- C1.22 Impact of Levee Option B1c with Railway Culvert Upgrade on Main Stream Flooding 1% AEP
- C1.23 Impact of Levee Option B1b with Railway Culvert Upgrade on Main Stream Flooding Minor Increase in Peak 1% AEP Flow
- C1.24 Impact of Levee Option B1c with Railway Culvert Upgrade on Main Stream Flooding Minor Increase in Peak 1% AEP Flow

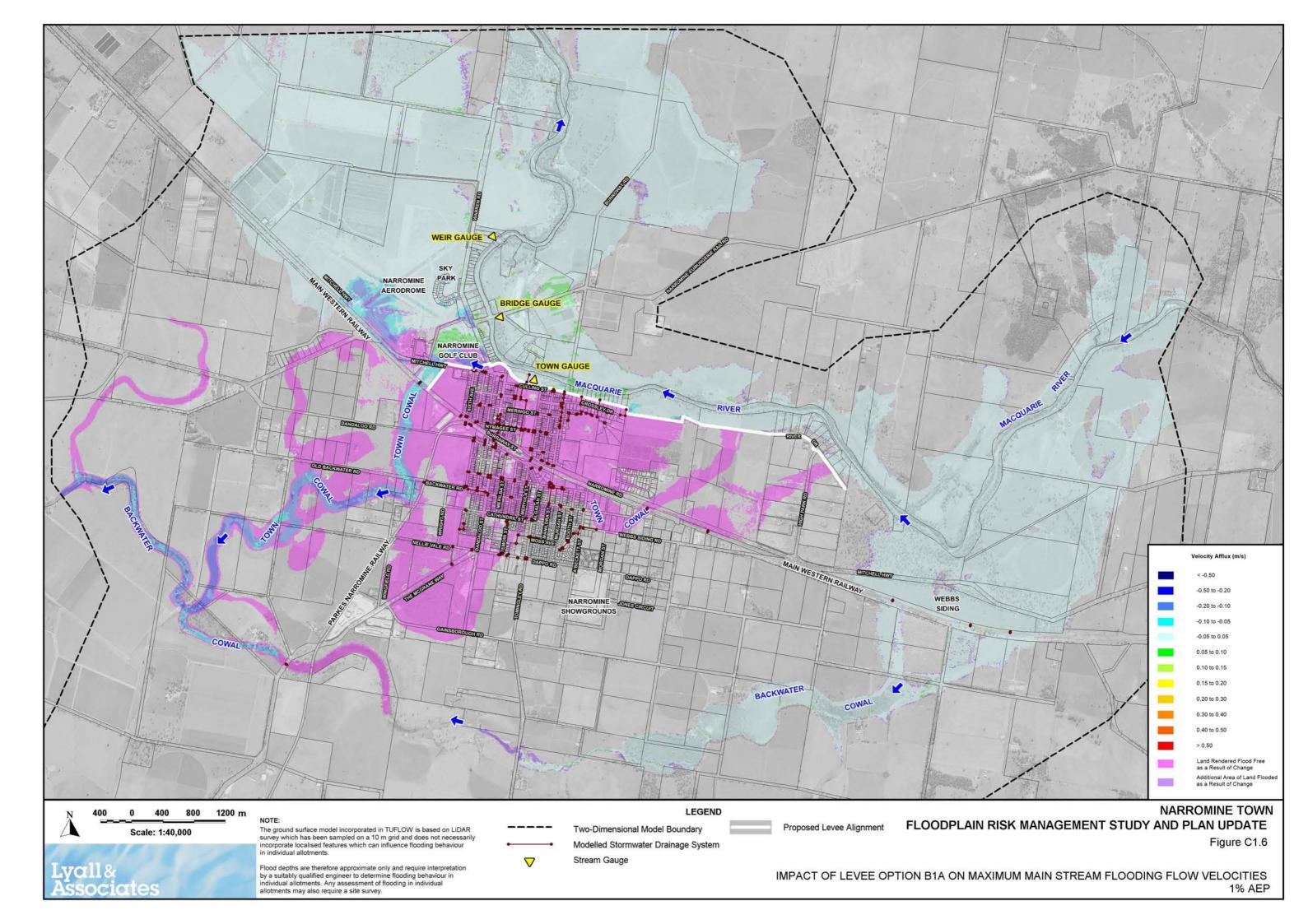


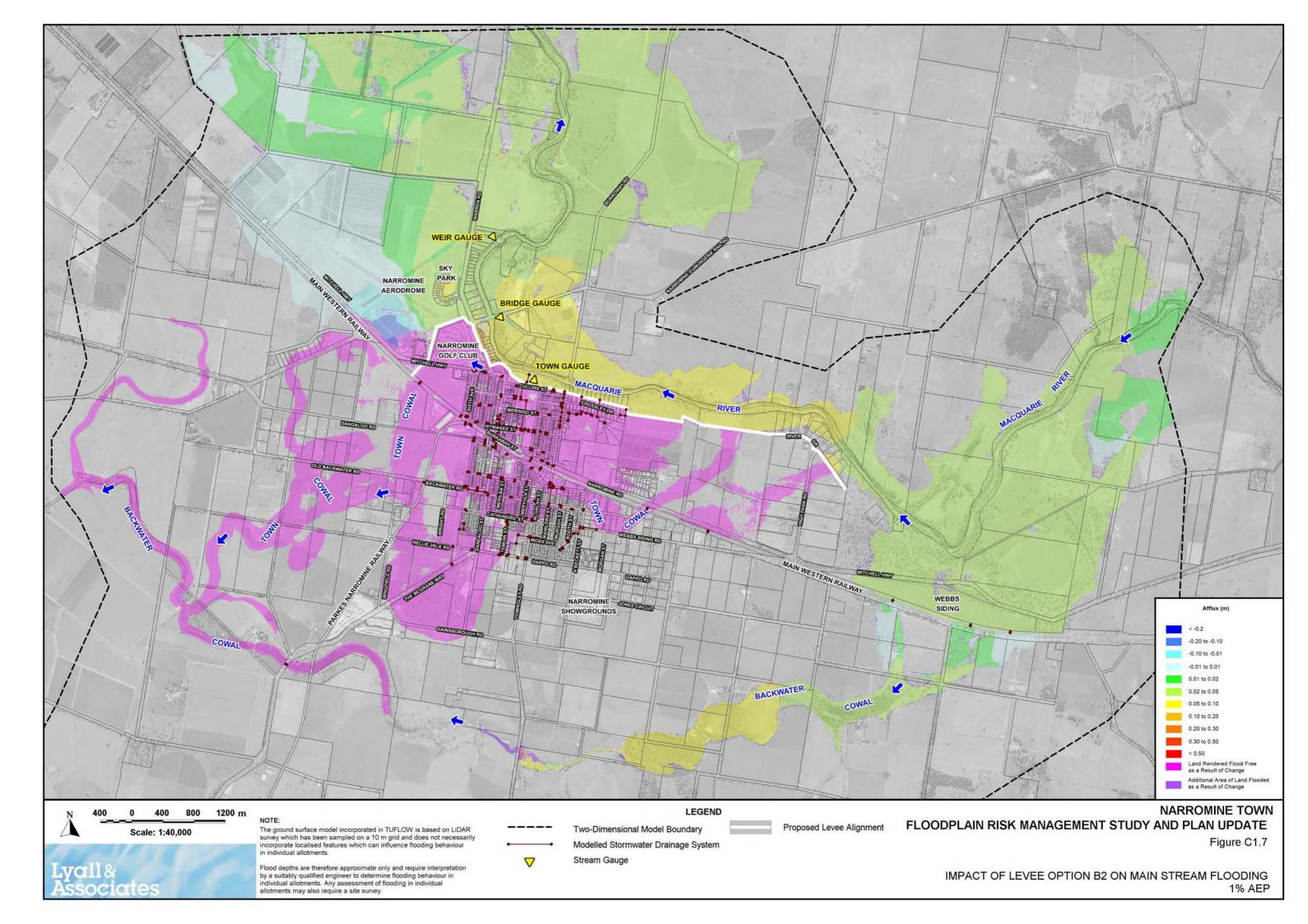


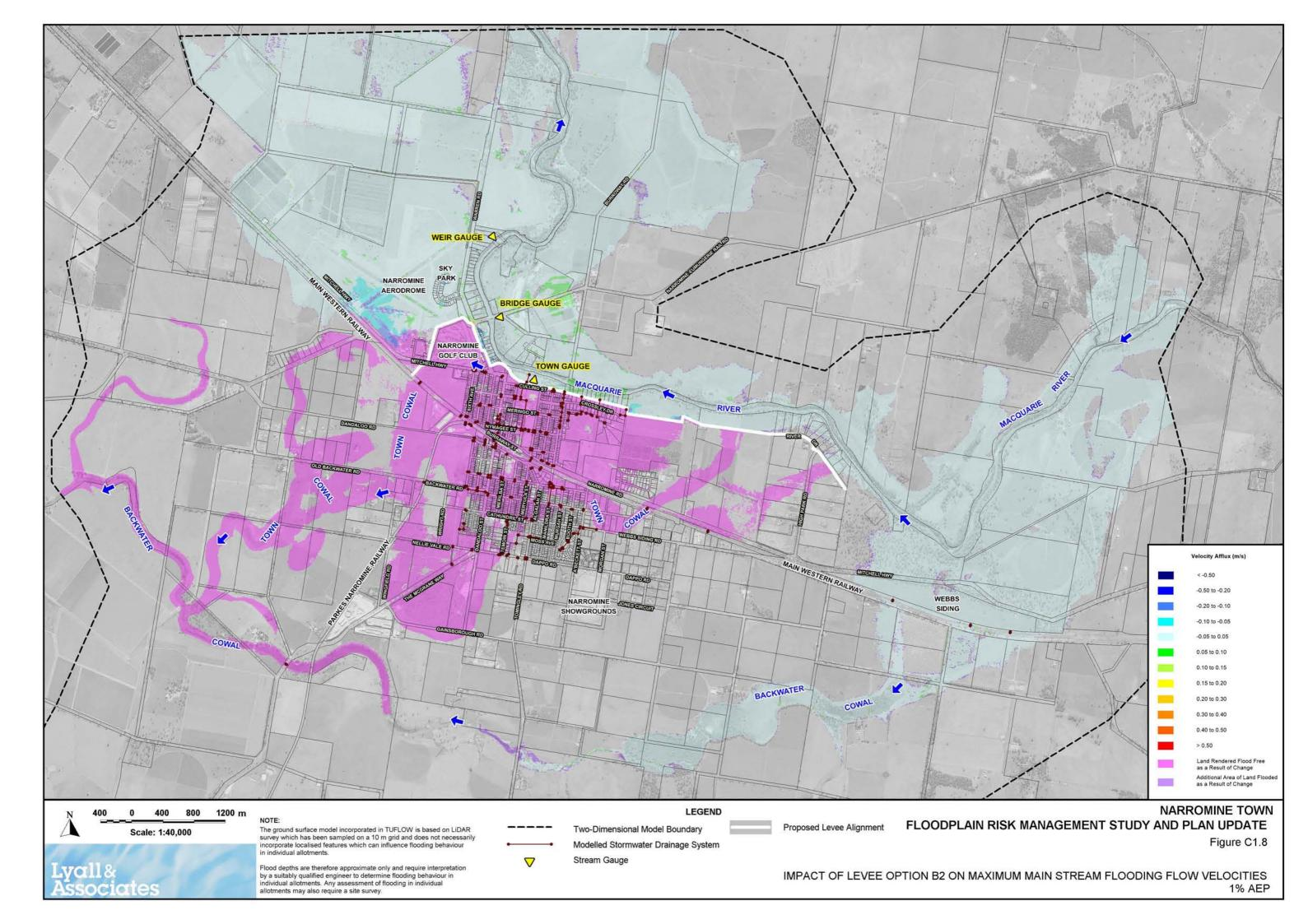


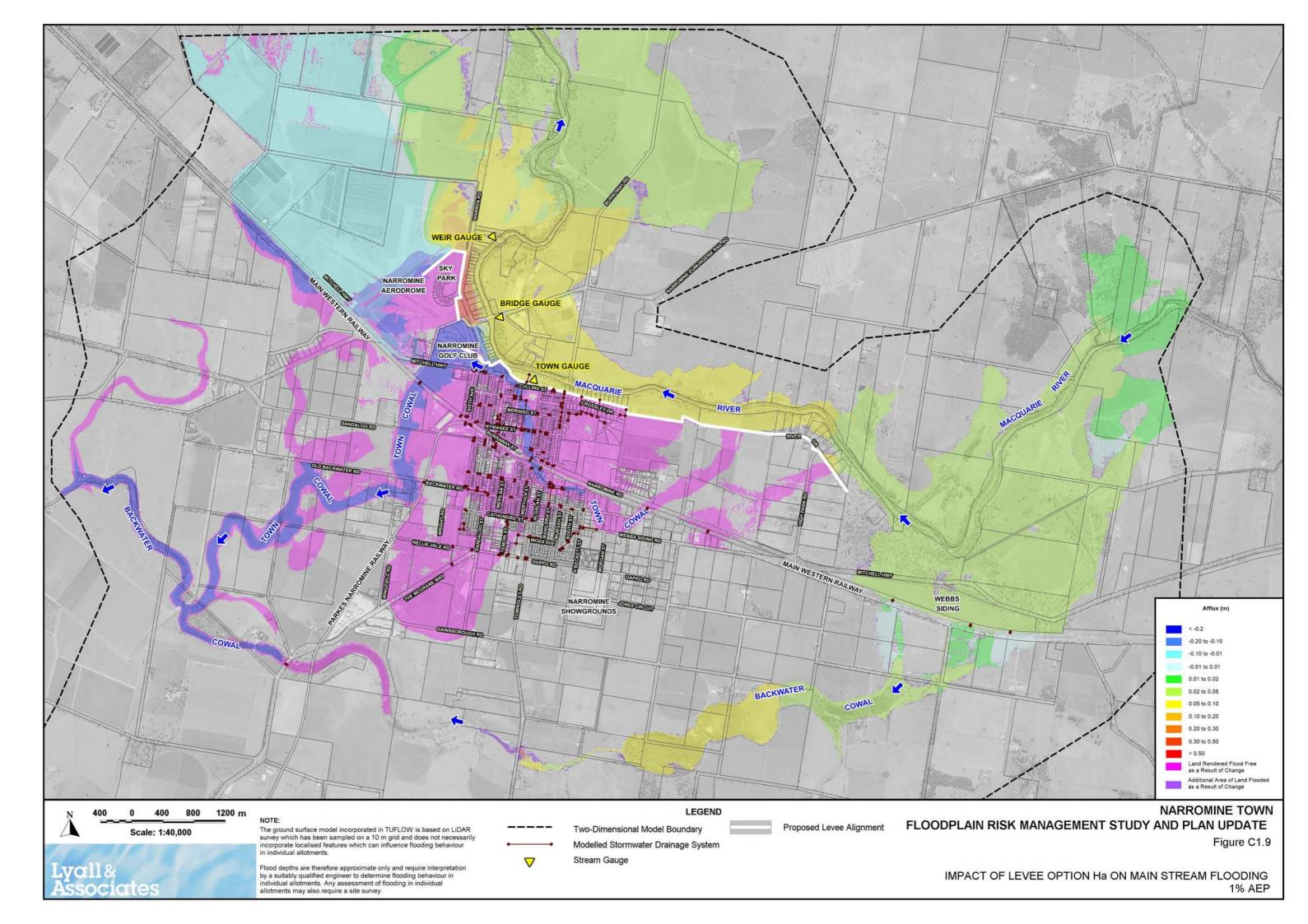


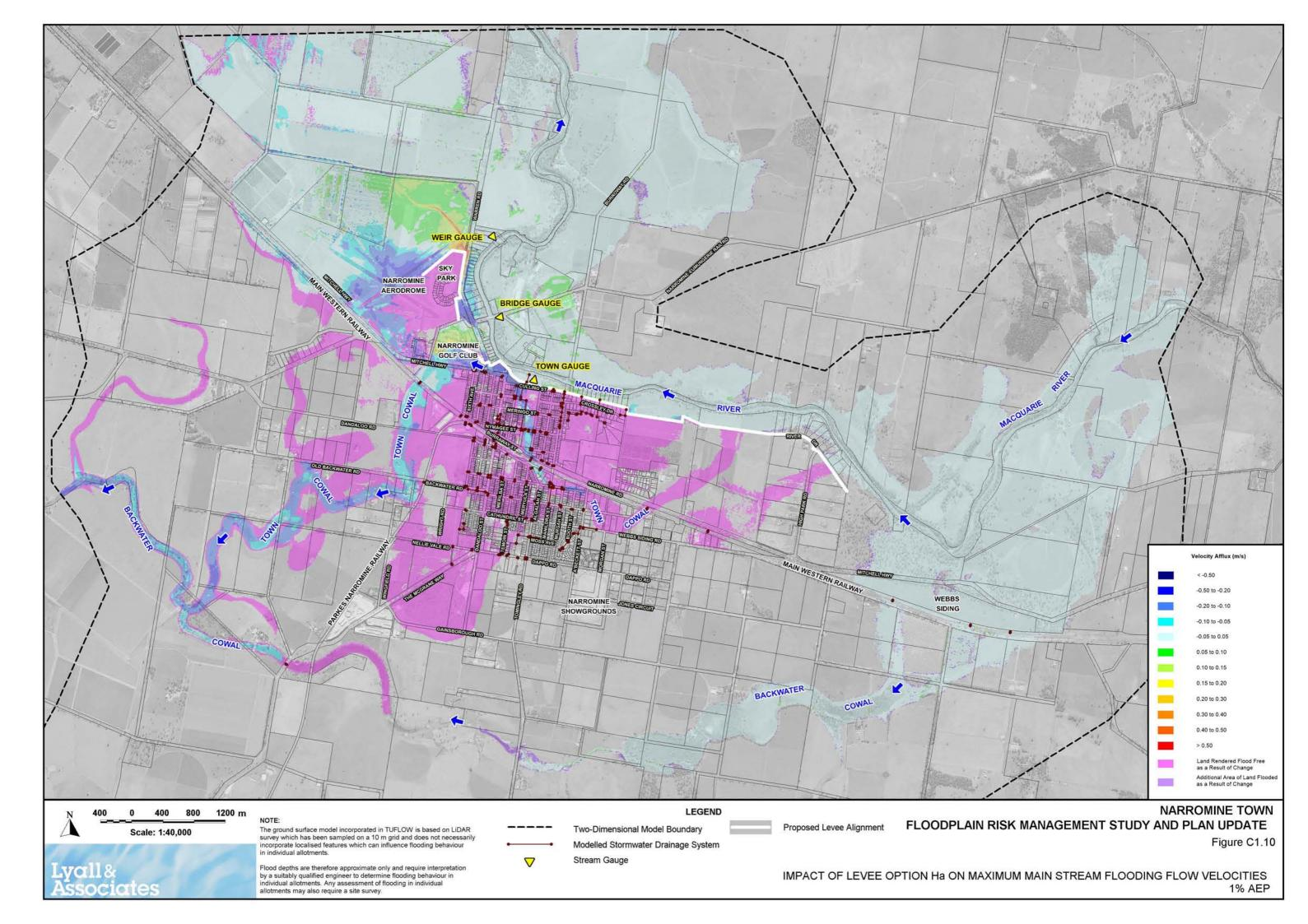


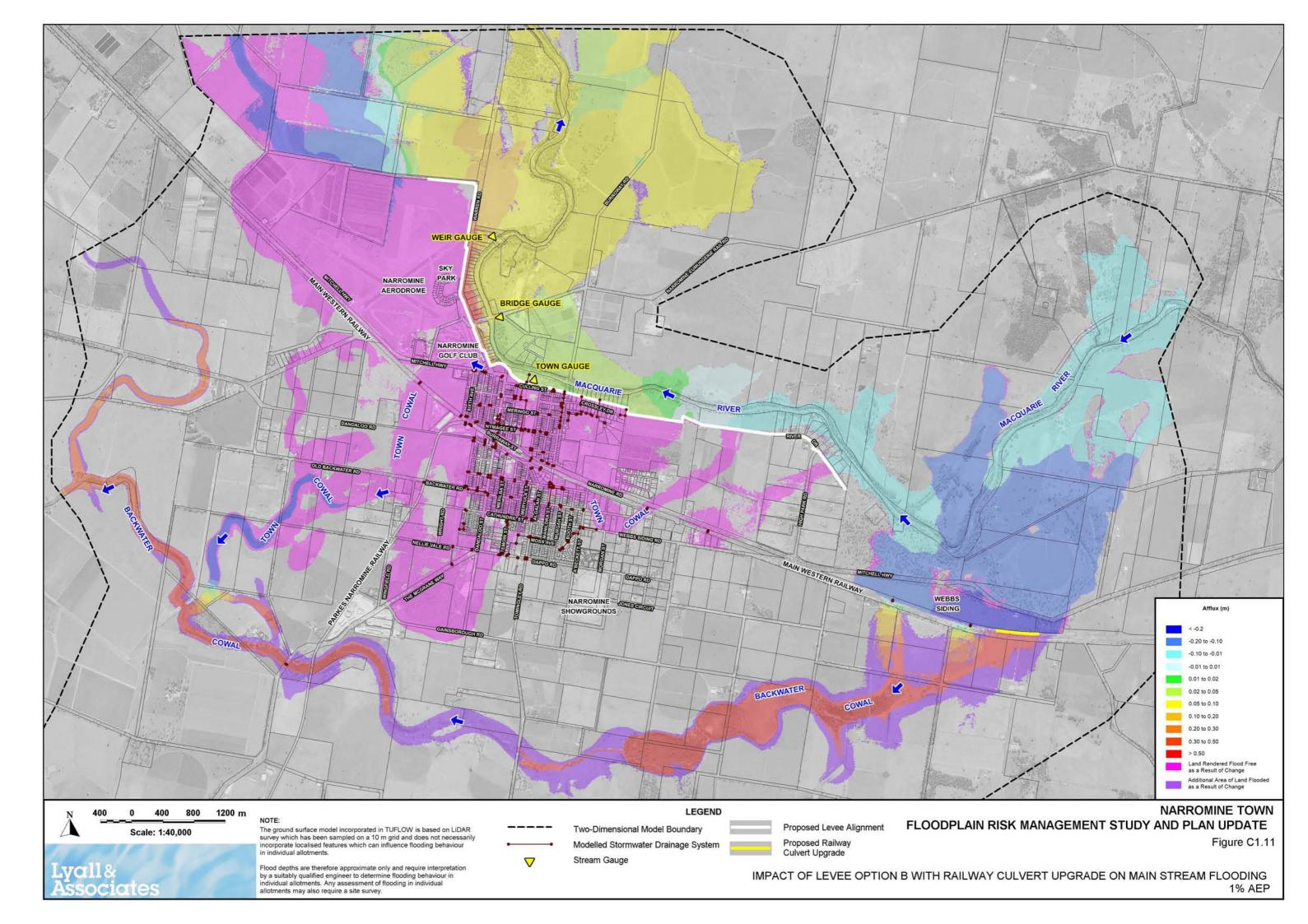


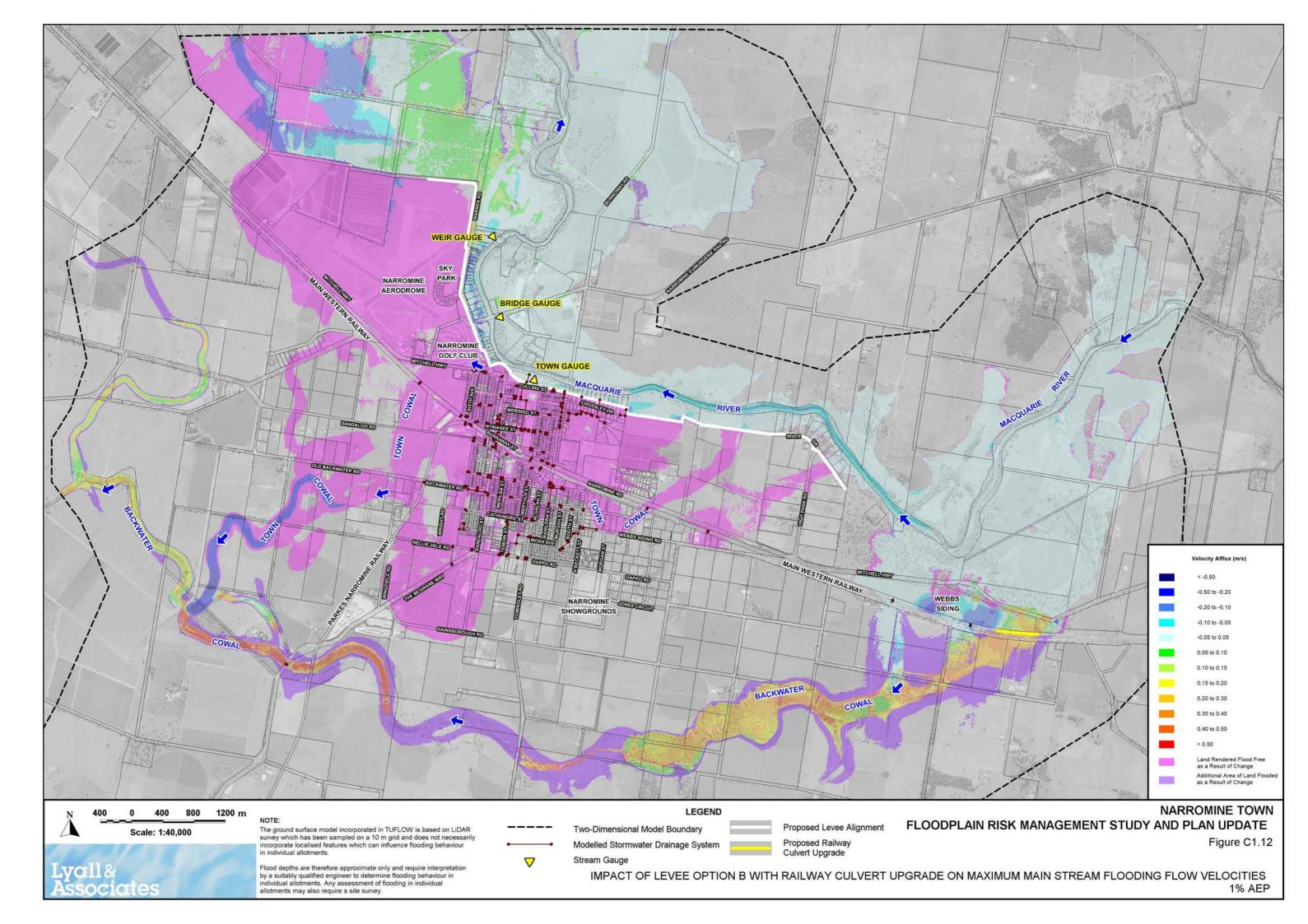


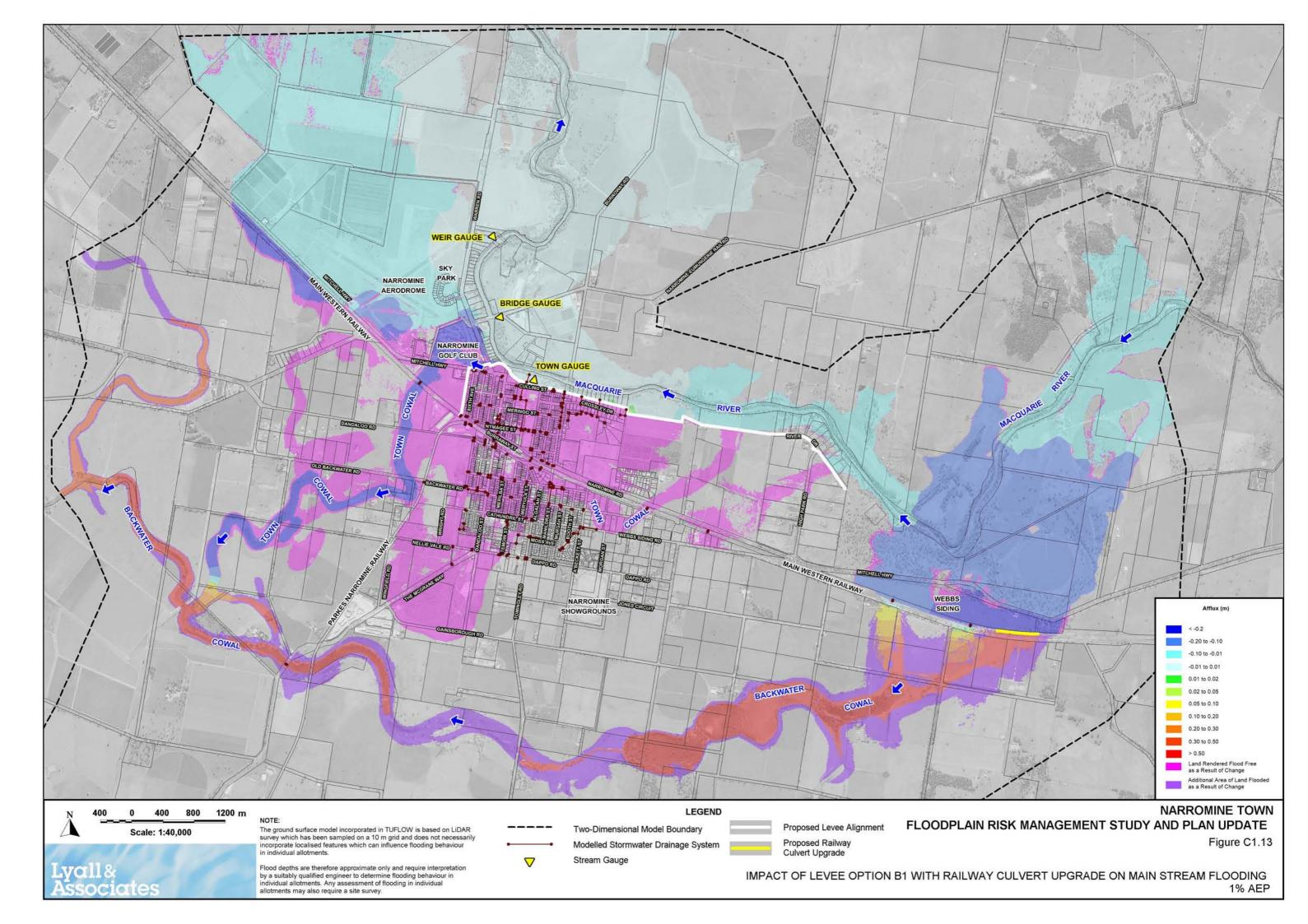


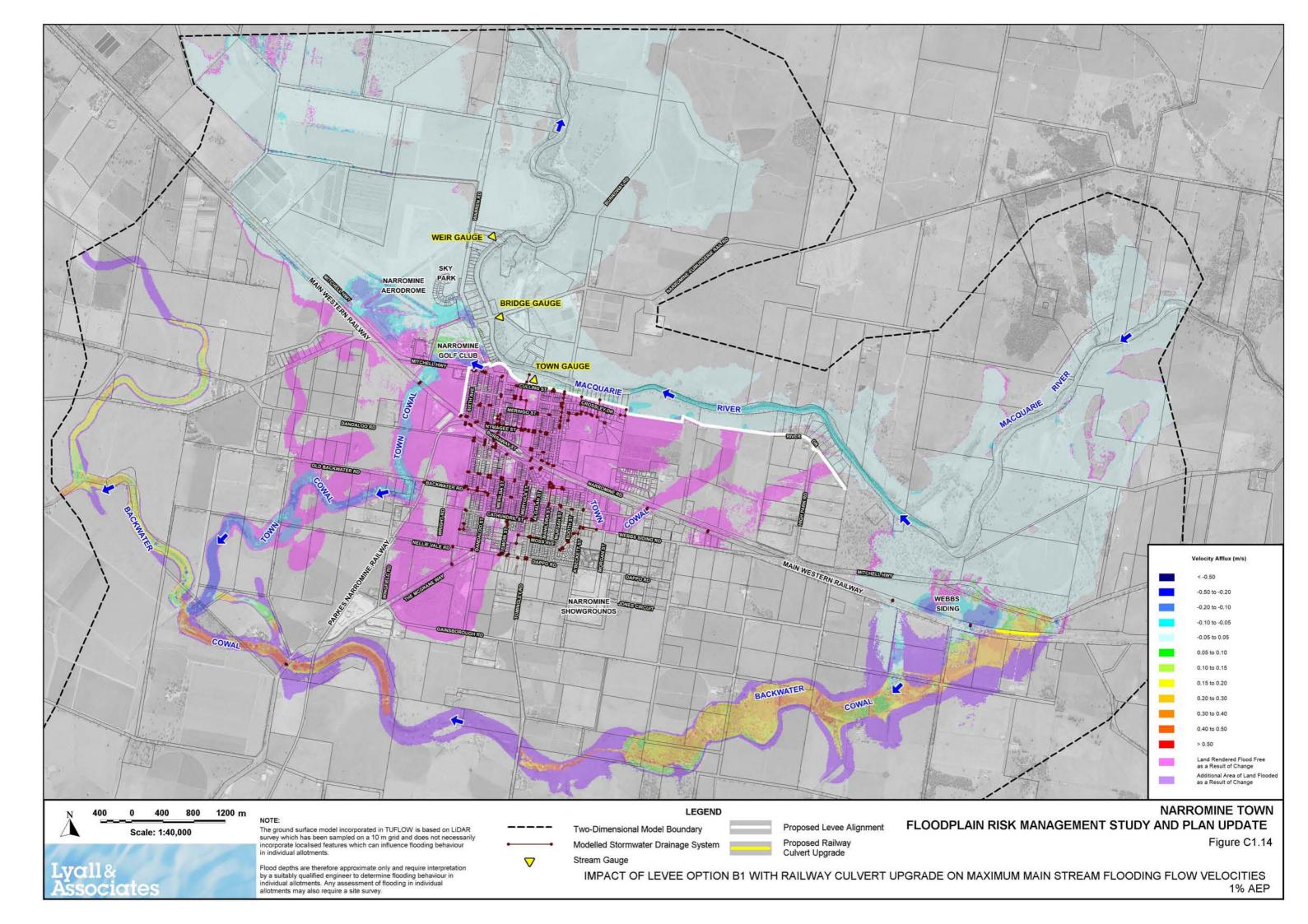


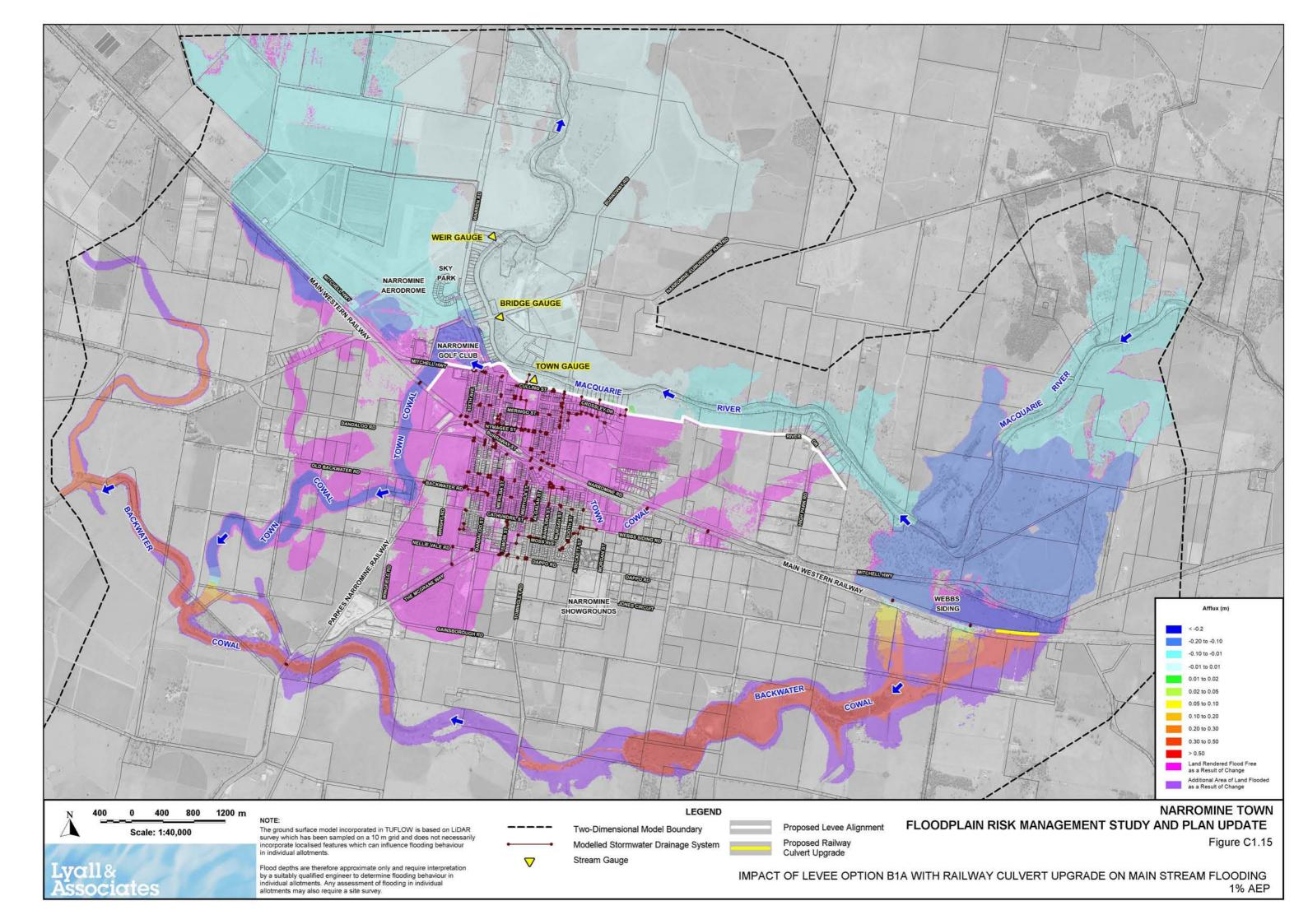


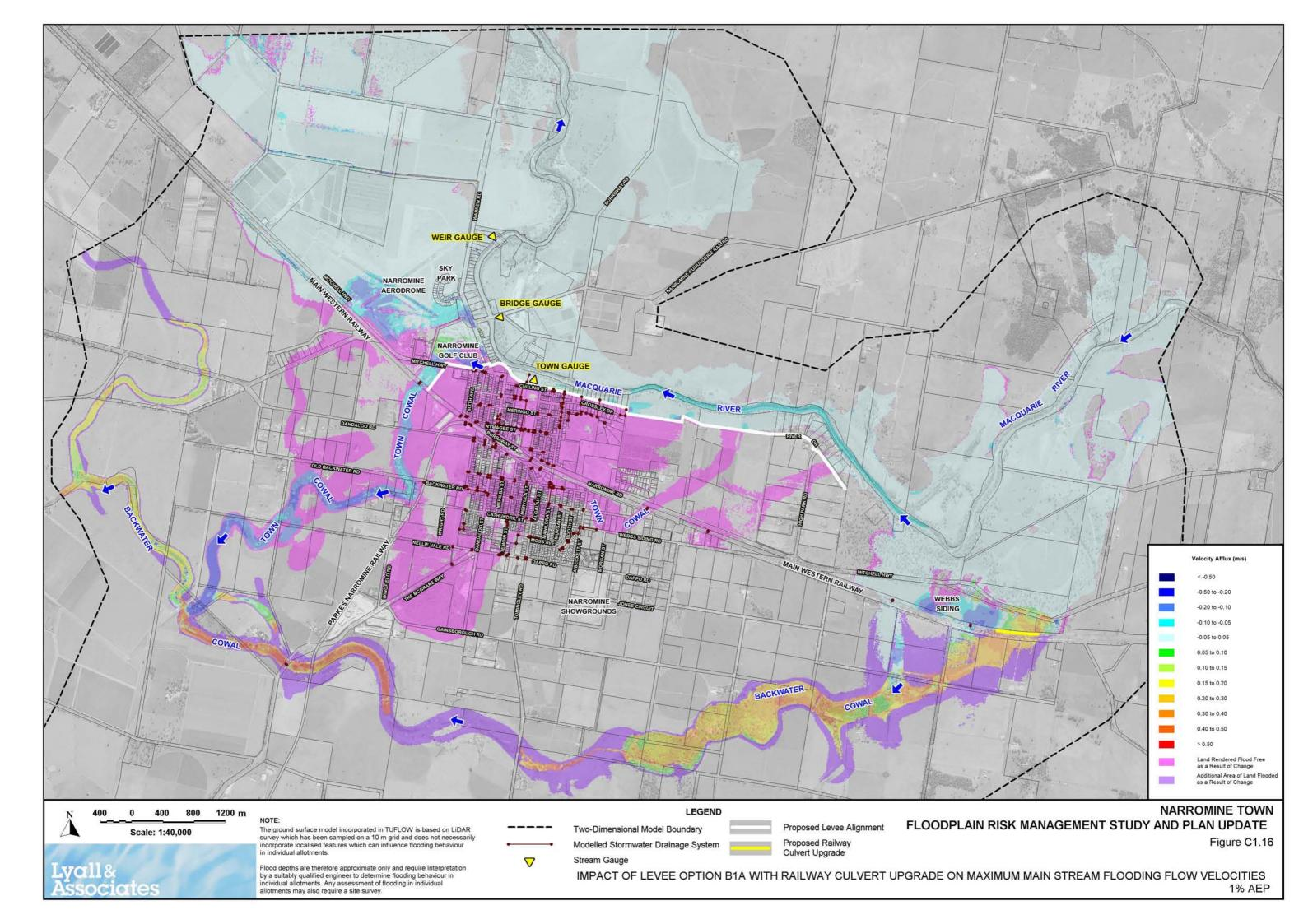


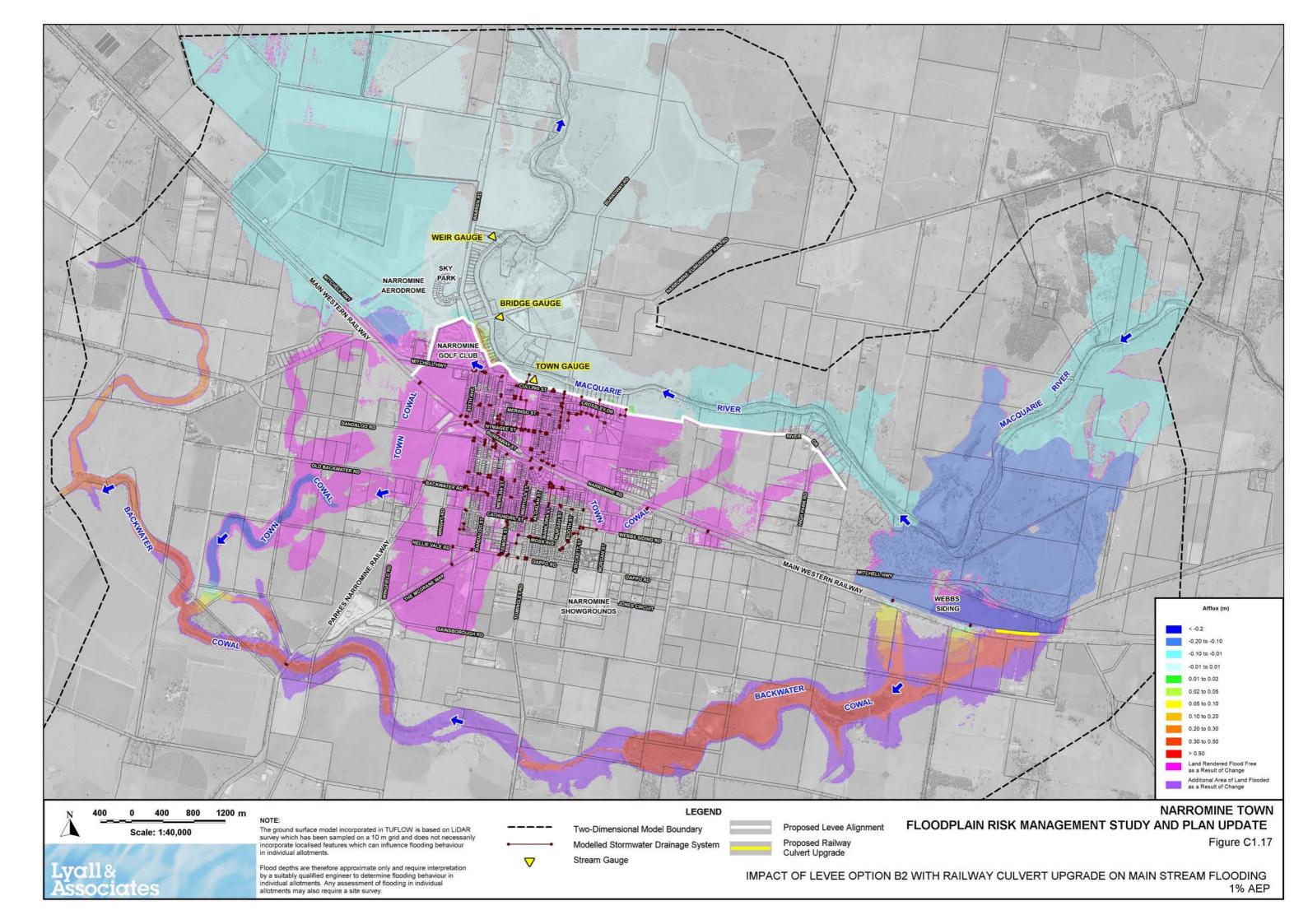


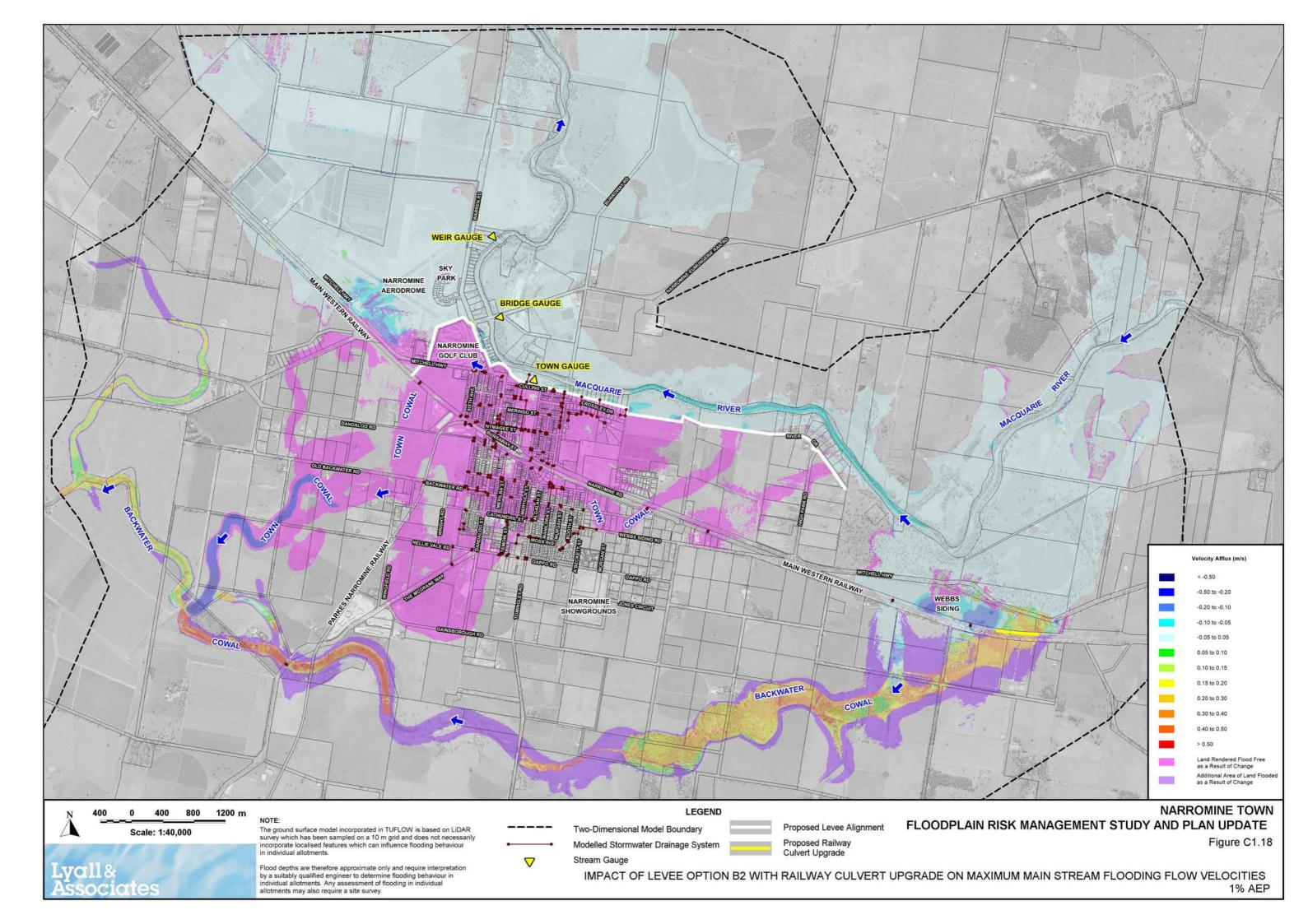


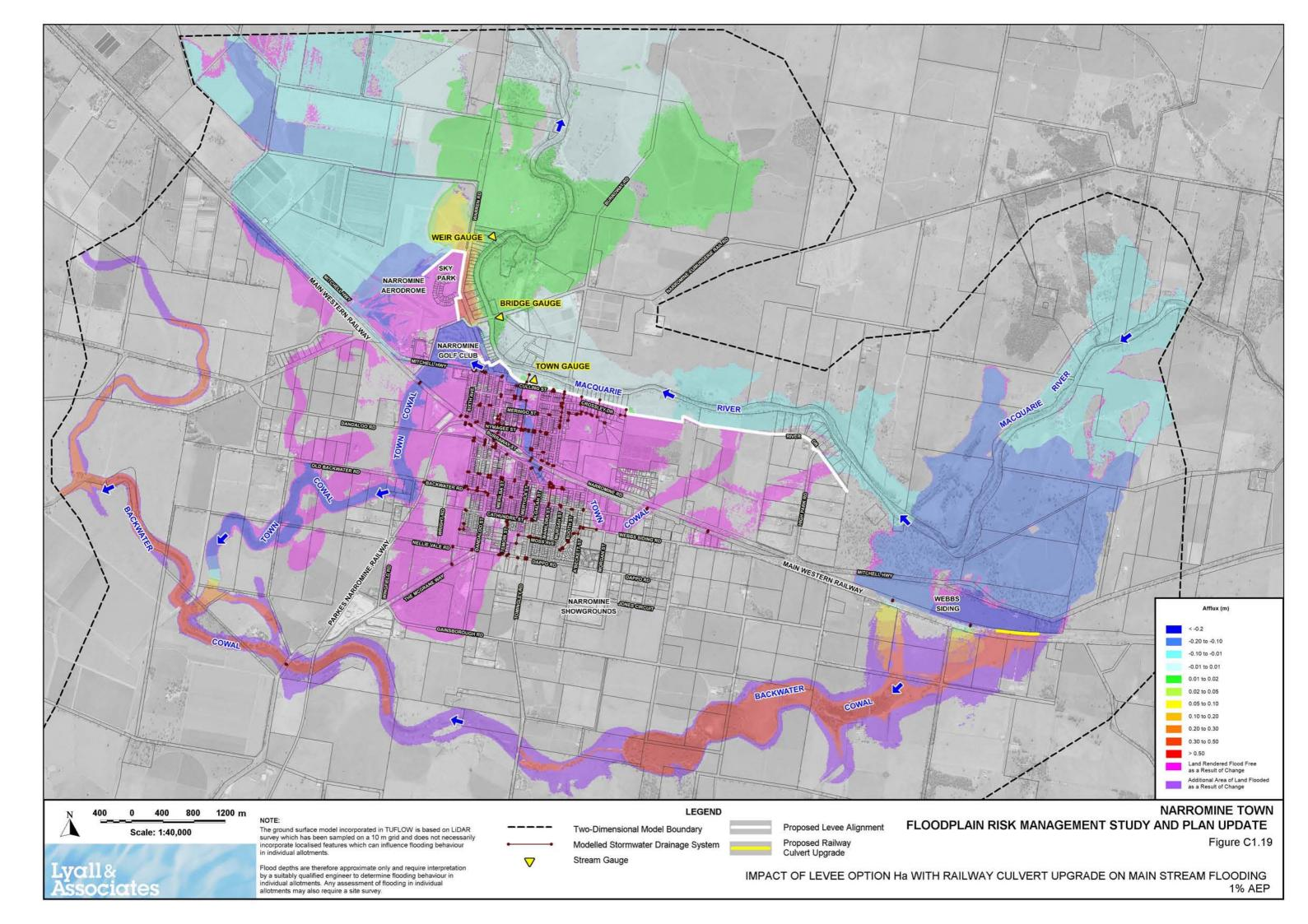


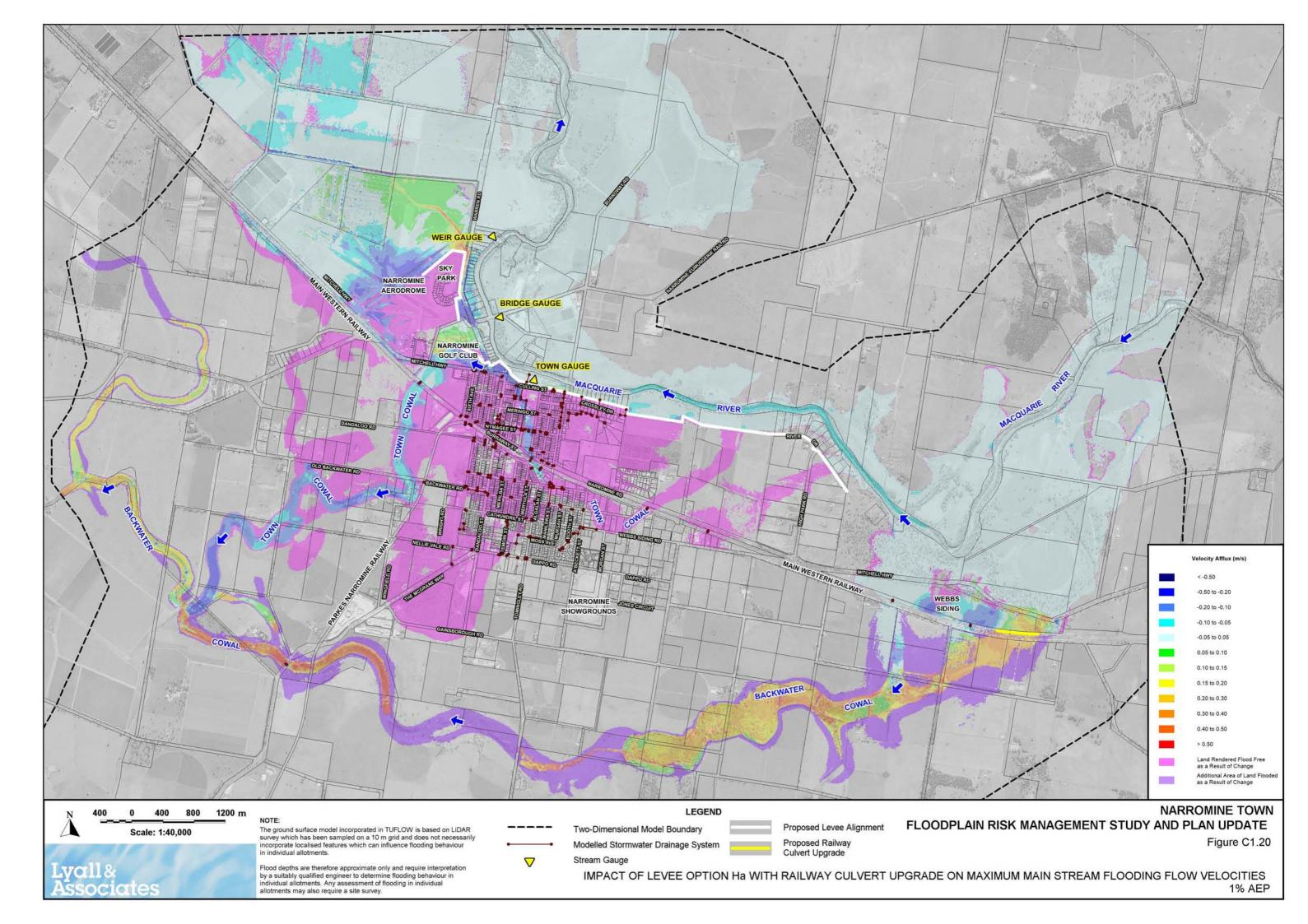


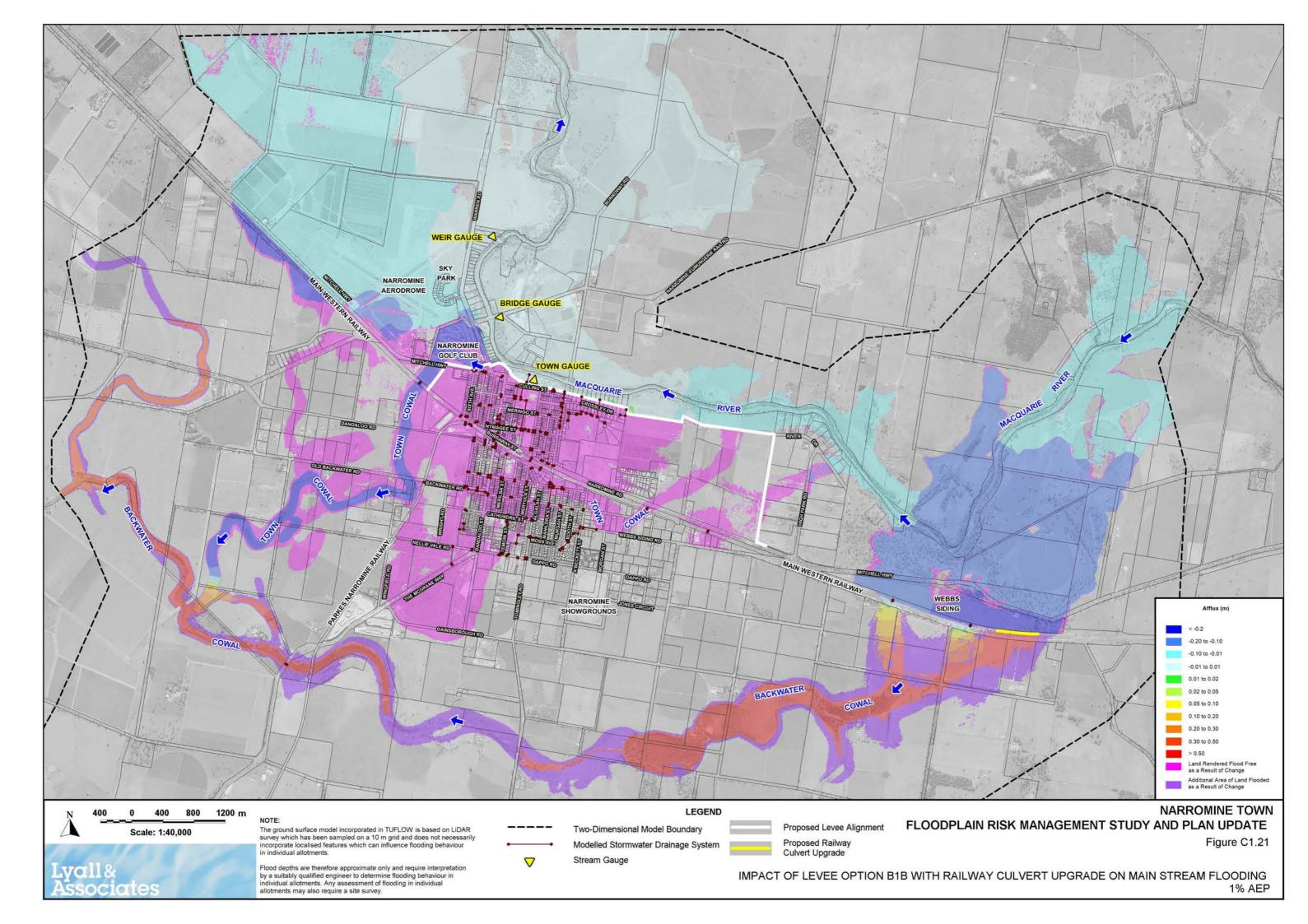


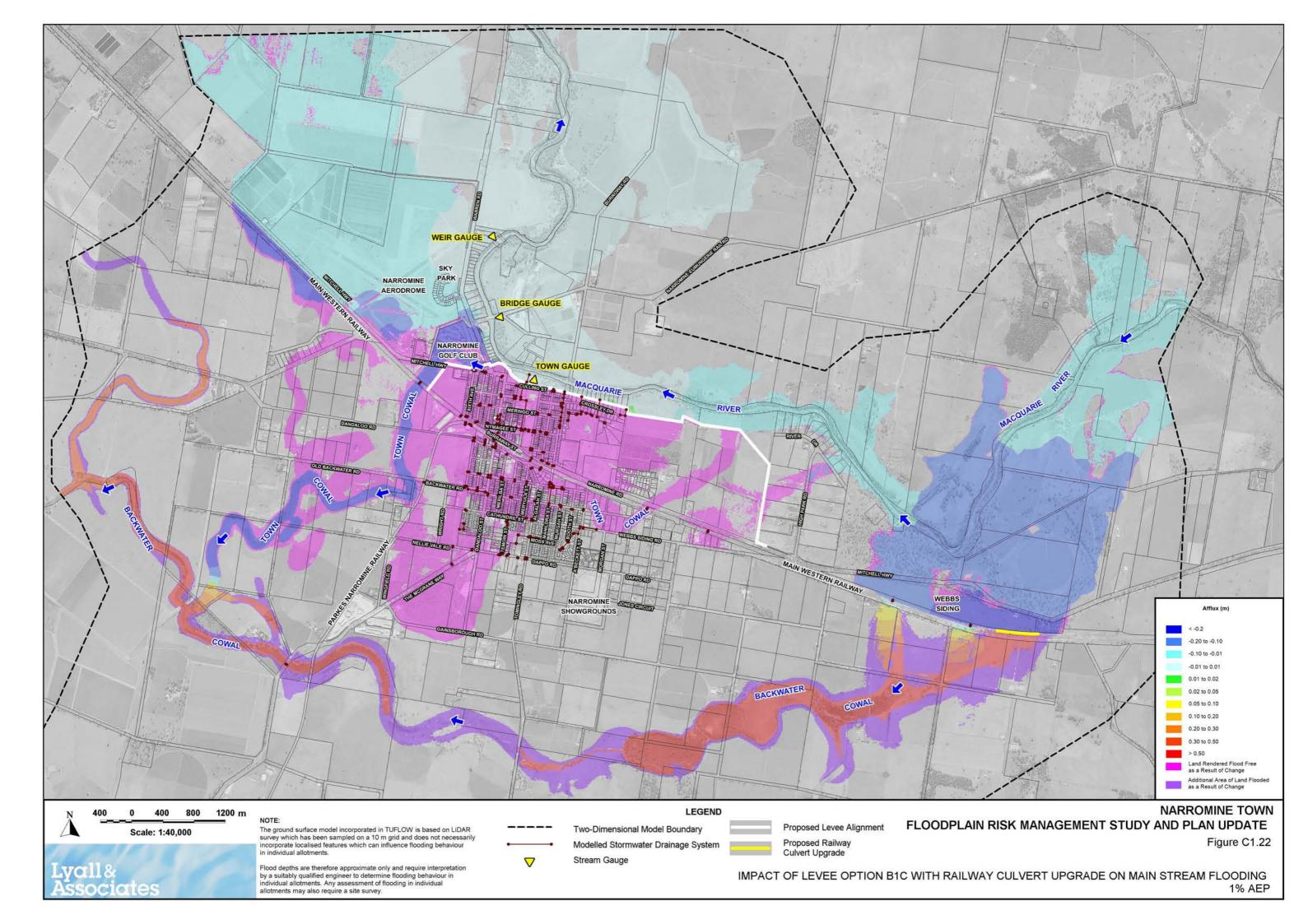


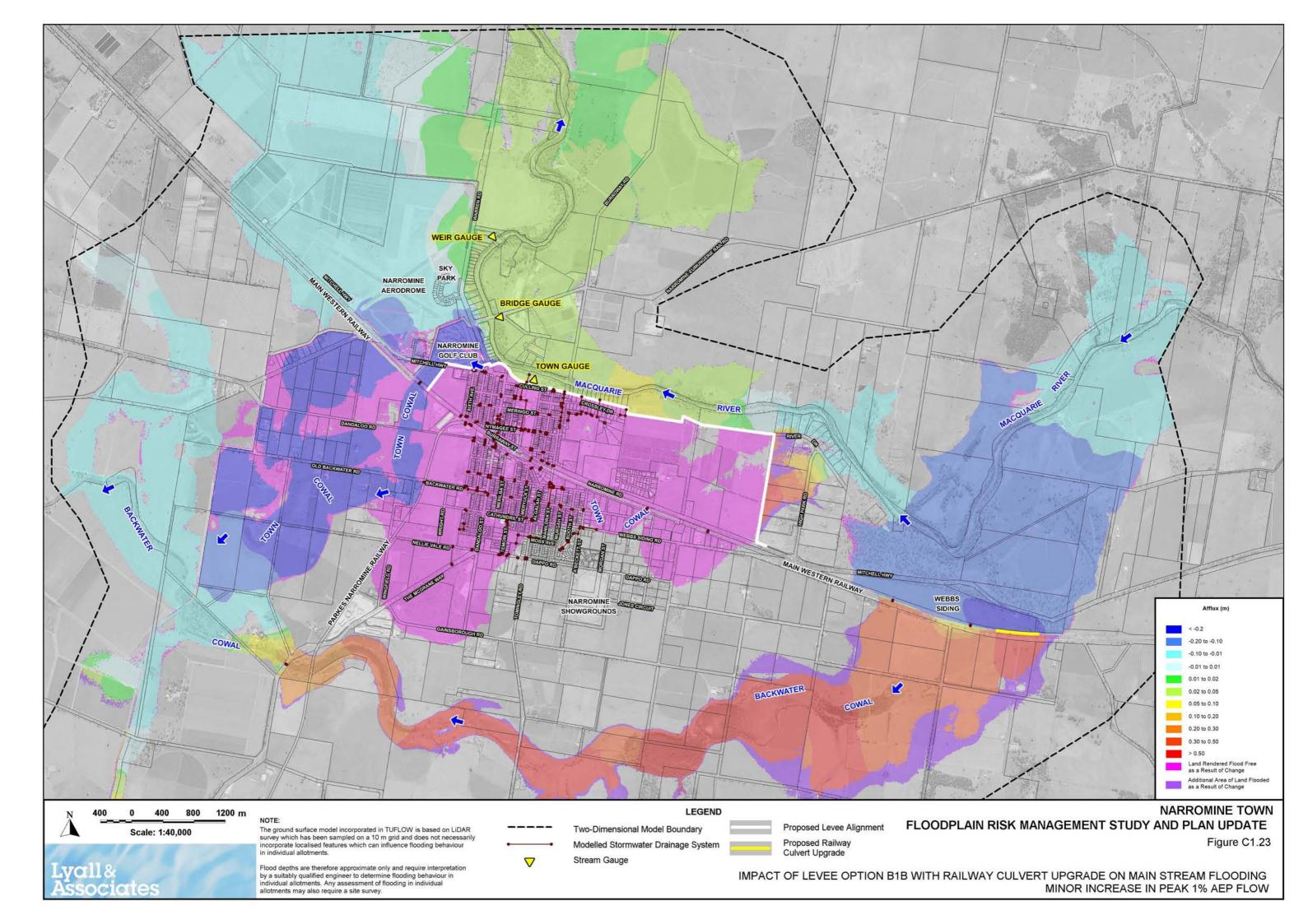


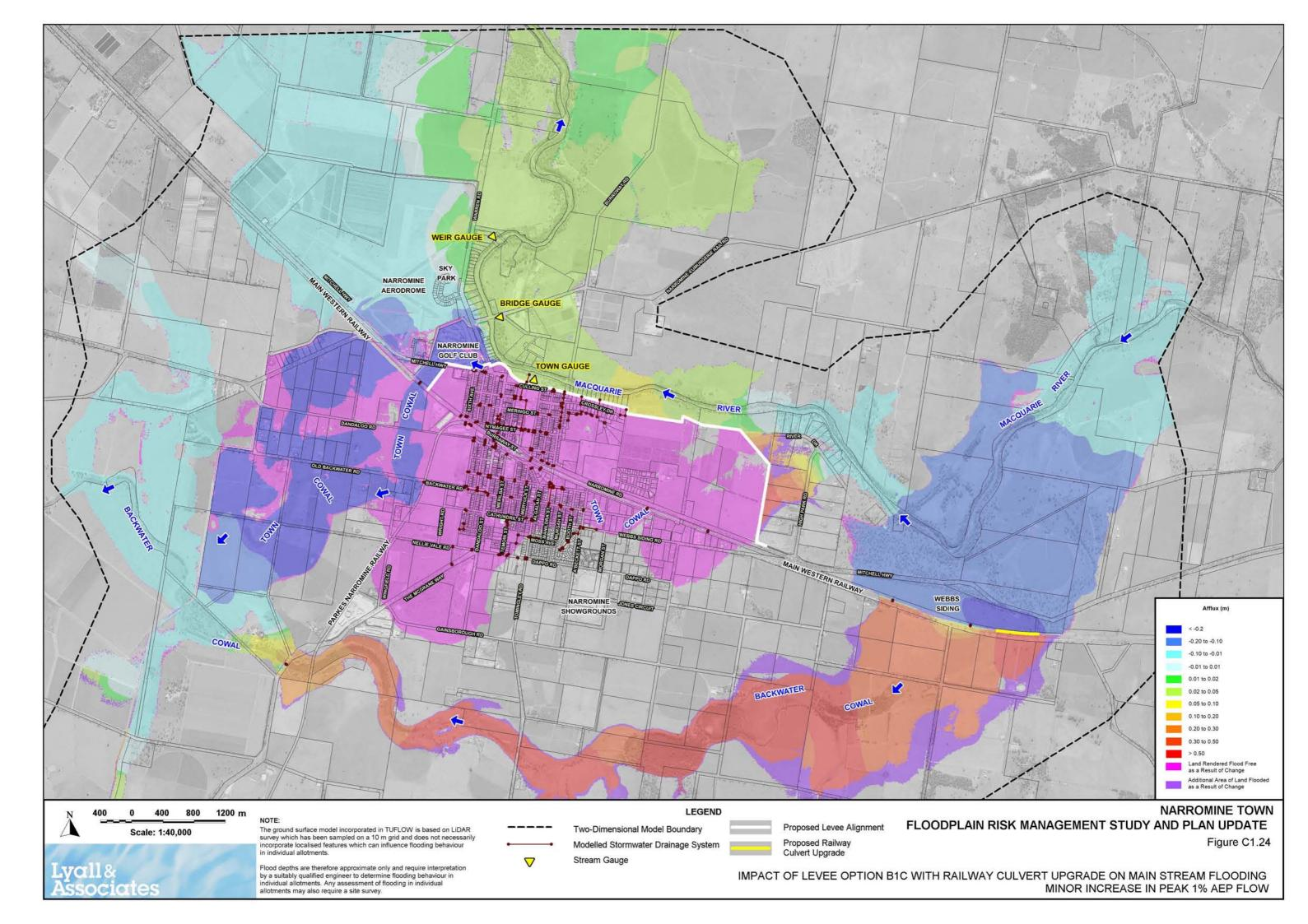














LIST OF FIGURES (APPENDIX D)

- D1.1 Extract of Flood Planning Map at Narromine
- D1.2 Extract of Flood Planning Constraint Category Map at Narromine

